

North Carolina Blue Star Memorial Marker Program Directory

<u>History</u>

Program Directory



The Garden Club of North Carolina, Inc.

Last Updated December 31, 2024

N.C Department of Transportation



BLUE STAR MEMORIAL MARKER PROGRAM

Blue Star Memorial Markers Across North Carolina

Click on listing to reach page.

- <u>Brevard, Transylvania County</u>
- <u>Chimney Rock, Rutherford County</u>
- Clinton, Sampson County
- Dunn, Harnett County
- Durham, Durham County
- Emerald Isle, Carteret County
- Fayetteville, Cumberland County
- Fuquay-Varina, Wake County
- Fuquay-Varina, Wake County
- Gastonia, Gaston County
- Goldsboro, Wayne County
- <u>Greensboro, Guilford County</u>
- Hamlet, Richmond County
- Hickory, Catawba County
- Jacksonville, Onslow County
- Jacksonville, Onslow County
- Knightdale, Wake County
- Lewisville, Forsyth County
- Lillington, Harnett County

- <u>Mebane, Alamance County</u>
- <u>Maysville, Jones County</u>
- Monroe, Union County
- Mount Airy, Surry County
- Murfreesboro, Hertford County
- <u>Murphy, Cherokee County</u>
- New Bern, Craven County
- Newport, Carteret County
- Pilot Mountain, Stokes County
- Pine Knoll Shores, Carteret County
- Reidsville, Rockingham County
- Rocky Mount, Nash County
- Smithfield, Johnston County
- Spivey's Corner, Sampson County
- Statesville, Iredell County
- Statesville, Iredell County
- Tarboro, Edgecombe County
- Trent Woods, Craven County
- Wrightsville Beach, New Hanover County

Rest Areas & Visitor's Centers Blue Star Memorial Markers

Click on listing to reach page.

- I-26 Buncombe/Henderson County
- I-26 Henderson County
- I-26 Madison County
- I-26 Polk County
- I-40 Catawba County
- I-40 Davie County
- I-40 Duplin County
- I-40 McDowell County
- I-77 Iredell County
- I-77 Mecklenburg County
- I-77 Surry County

- I-85 Davidson County
- I-85 Davidson County
- I-95 Nash County Rest Area (Northbound Lane)
- <u>I-95 Northampton County</u>
- <u>I-95 Robeson County</u>
- U.S. 17 Beaufort County
- U.S. 17 Brunswick County
- U.S. 64 Dare County
- <u>U.S. 70 Craven County</u>





HISTORY OF THE BLUE STAR MEMORIALS

At the close of World War II, National Garden Clubs (called National Council of State Garden Clubs at the time), like other public-spirited groups, were seeking a suitable means of honoring U.S. service men and women. Garden Clubs members visualized a living memorial, preferring to help beautify and preserve the country these men and women had fought for, rather than build stone monuments in their honor.

In 1944, Mrs. Lewis M. Hull, Garden Club of New Jersey president and Mrs. Vance Hood, roadside chairwoman of the Garden Club of New Jersey, had an inspired idea: Plant 1,000 flowering dogwood trees along 5 miles of highway that had been designated the Blue Star Drive by the state lawmakers. No billboards would be allowed on the memorial stretch. The project was named for the blue star in the service flag, which hung in windows of homes and businesses to honor service men and women.

At the 1945 National Council of State Garden Clubs Annual Meeting in New York City, Spencer Miller, New Jersey's state highway commissioner who helped to implement the New Jersey project, proposed that the program be adopted by NCSGC. At the 1945 Fall Semi-Annual Meeting, the project was approved. A "ribbon of living memorial plantings traversing every state" called The Blue Star Memorial Highway Program was adopted at the 1946 Annual Meeting in New Orleans. In 1947, Mrs. Frederick R. Kellogg (NCSGC president from 1930 to 1933) designed a marker that would identify the highways.

Clubs responded enthusiastically, with Rhode Island receiving the first endorsement. After official approval of the site, garden clubs would purchase markers and planting materials. Highway departments would plant and maintain the area. This was the first program undertaken by garden clubs on a national scale.

Although it began as a way to honor World War II veterans, its mission expanded in 1951 to include all men and women who served, were serving or would serve in the U.S. Armed Forces. The need for an extension of the program to accommodate other than dedicated highways became apparent. As a result, a smaller Byway Marker, to be placed in areas such as parks, civic and historical grounds, was approved at the 1981 convention in Atlanta. This marker was changed at the 1994 convention in Connecticut to be more descriptive by including the words, "A Tribute to the Armed Forces of America."

A third marker was added at the 1996 convention in Michigan. This marker was identical to the original Blue Star Memorial Highway Marker, except for the removal of the word "Highway." This change allowed the marker to be placed on the grounds of a national cemetery or Veterans Administration center. At the 2004 convention in St. Louis, the scope of this marker was enlarged to include other appropriate civic locations.


Back to Program Directory

Brevard, Transylvania County

Location: Intersection of Broad and Caldwell streets

Dedicated:

Presented by: Brevard Garden Club



Chimney	Rock, Rutherford County
Location:	U.S. 74A across from Chimney Rock State Park entrance
Dedicated:	
	High Point Council of Garden Clubs; Garden Club of North Carolina
r rooontea wy.	right one could of cardon class, cardon class of the articlar cardina
	BLUE BLUE BLUE MENONIAL A tribuic to the Nation's Armed Forest the Nation's Armed Forest the Served in World War II The Green Chine of N.C. The A Chinese Condition The Context Chine of N.C.

Back to Program Directory

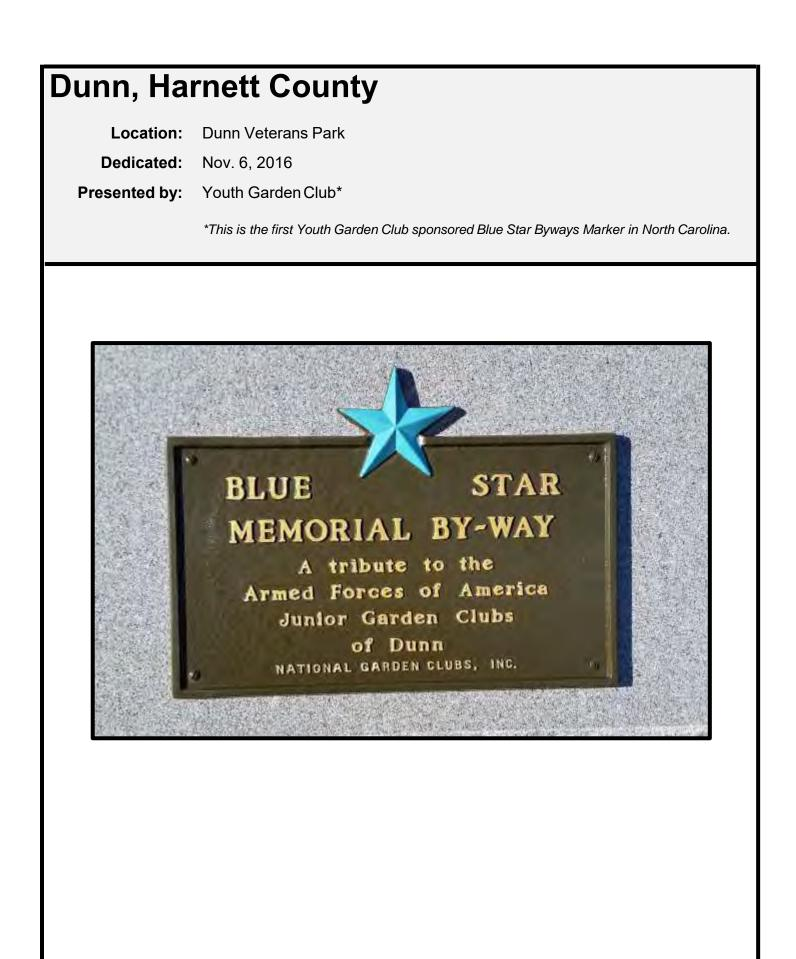
Clinton, Sampson County

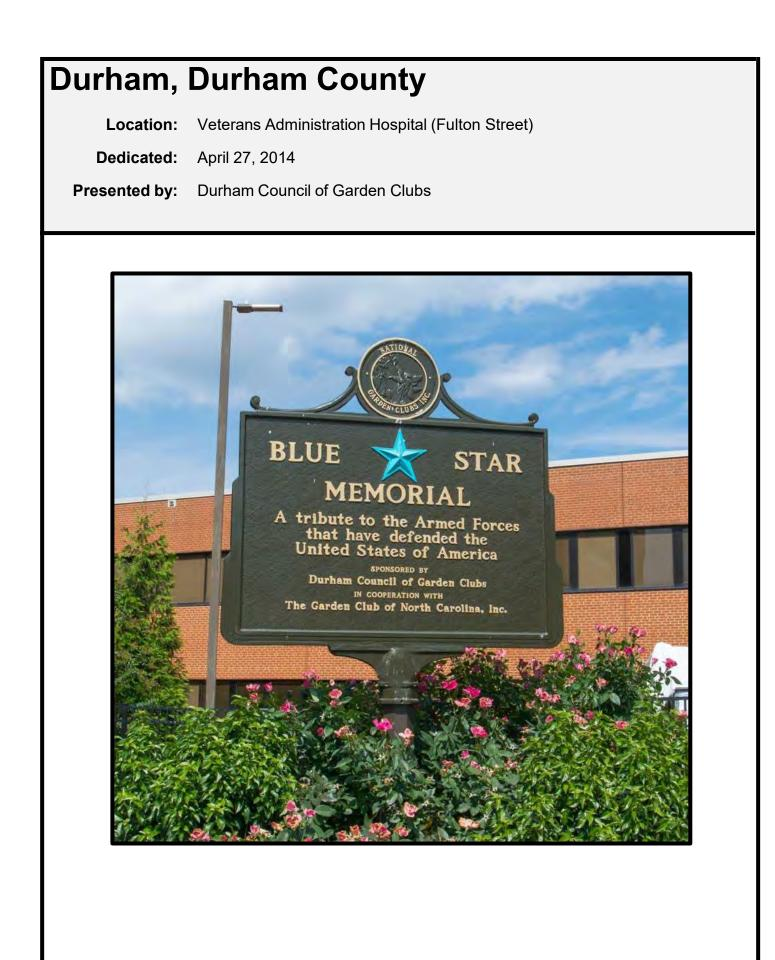
Location: 1901 Sunset Avenue at Clinton Community Church

Dedication: Nov. 5, 2019. This is the first club to dedicate both a Blue Star Memorial marker and a byways marker at the same event. The byways marker was installed at the Sampson County History Museum (313 Lisbon St.).

Presented by: The Clinton Garden Club







Emerald Isle, Carteret County

Location: N.C. 58 at Crystal Coast Visitors Center

Dedicated: Nov. 11, 2015

Presented by: Emerald Isle Garden Club; Town of Emerald Isle; Garden Club of North Carolina



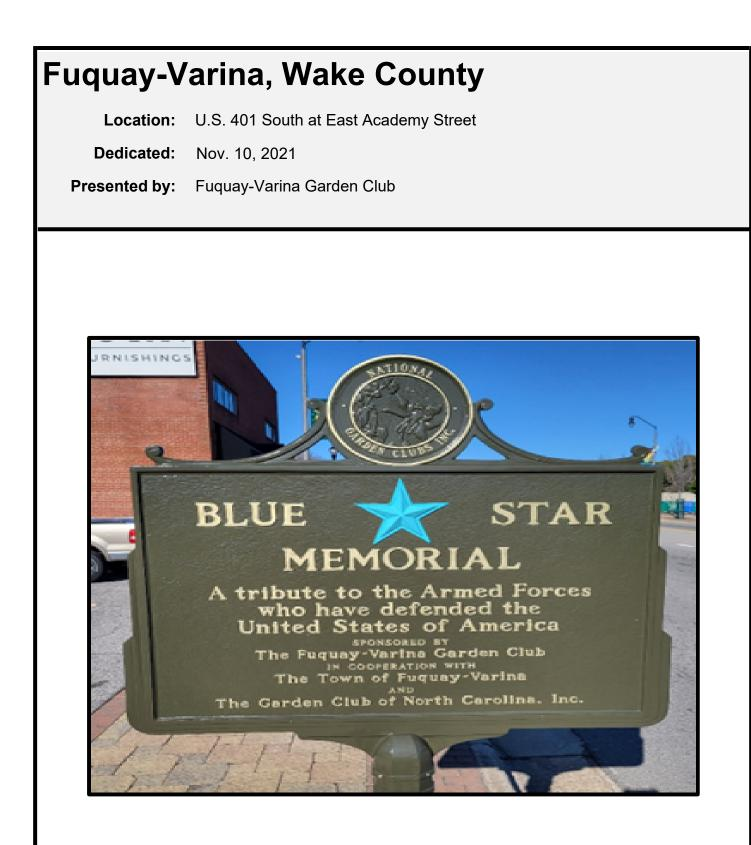
Fayetteville, Cumberland County

Location: Hay Street at Freedom Memorial Park.

Dedicated: March 3, 1956. This marker was renovated in 2023.

Presented by: Cross Creek Garden Club of North Carolina, and N.C. Highway Commission (NCDOT) and Cross Creek Garden Club







Gastonia, Gaston County

Location: East Franklin Boulevard, near South Marietta Street (Gastonia Conference Center)

Dedicated: May 20, 2015

Presented by: Gastonia Council of Garden Clubs; City of Gastonia; Keep Gastonia Beautiful



Goldsboro, Wayne County

Location: Initially located at the Intersection of Spence Avenue/U.S. 70, this marker was moved to Center Street downtown near the "Freedom Tree."

Dedicated: Nov. 20, 2013. A re-dedication is planned for 2025.

Presented by: Evergreen Garden Club; Citizens and Veterans of Wayne County



Greensboro, Guilford County

Location: In clover leaf at East Wendover Avenue and Huffine Mill Road

Dedicated: 1976

Presented by: Greensboro Council of Garden Clubs, Inc.



Hamlet, Richmond County

Location: U.S. 74, on site of New Hamlet Senior Center

Dedicated: Oct. 18, 1984

Presented by: Hamlet Garden Club



Hickory, Catawba County

Location: 1855 U.S. 70, eastbound lane

Dedicated: Oct. 18, 1984

Presented by: Hickory Garden Council



Jacksonville, Onslow County

Location: Lejeune Boulevard, at New Bridge Street (originally N.C. 24, near City Hall, going toward Camp LeJeune)

- Dedicated: May 27, 1984; moved July 6, 2017
- **Presented by:** Jacksonville Beautification and Appearance Commission; Onslow County Garden Council




Jacksonville, Onslow County

Location: Beirut Memorial Garden. Moved from NCDOT District Office (295-A Wilmington Highway); initial location U.S. 17 South

Dedicated: Between 1985 and 1993; moved to District Office July 6, 2017; moved to Beirut Memorial Garden 2023

Presented by: Onslow County Garden Club Council, The Garden Club of North Carolina and NCDOT



Knightdale, Wake County

Location: Knightdale Veterans Park (originally First Avenue/Main Street)

Dedicated: Originally, unknown; moved and rededicated Nov. 11, 2018

Presented by: Two Green Thumbs Garden Club



Back to Program Directory

Lewisville, Forsyth County

Location: U.S. 421

Dedicated: May 5, 2012

Presented by: Lewisville Garden Club




Lillington, Harnett County

Location: Veterans Memorial Park

Dedicated: May 30, 2016

Presented by: Four Seasons Garden Club



Maysville, Jones County

Location: 708 Foy Ave. at William Frost ParkDedicated: September 20, 2019Presented by: The Green Leaf Garden Club




Mebane, Alamance County

Location: U.S. 70 at the Veteran's Memorial Garden

Dedicated:

Presented by: Mebane Council of Garden Clubs



Monroe, Union County

Location: Union County Public Library, Monroe Branch

Dedicated: Early 1980s

Presented by: Monroe Garden Club



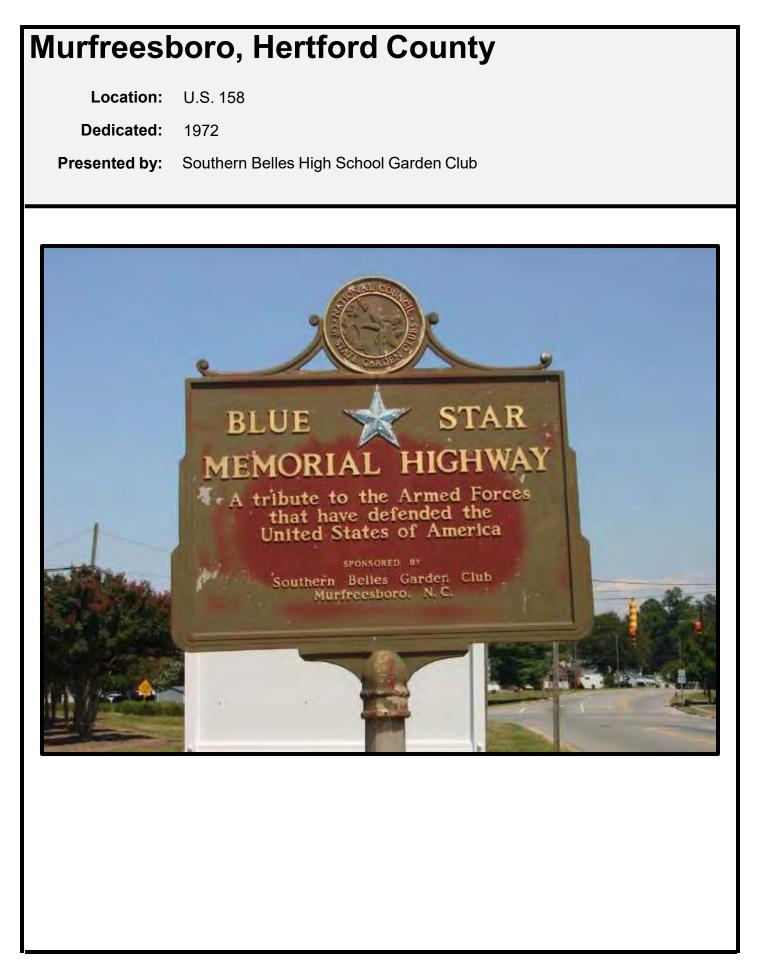
Mount Airy, Surry County

Location: Corner of West Pine and South Main streets

Dedicated: Nov. 9, 2018

Presented by: Mountain View Gardeners Garden Club; Dr. John L. Gravitte Family Dentistry





Murphy, Cherokee County Location: U.S. 64, west of Murphy **Dedicated:** Presented by: Garden Club of North Carolina Inc. r a r defi United States of erica The Garden Club of North Garolina, Inc. North Cerclina Department of Transportation

New Bern, Craven County

Location: U.S. 70 West at Country Club Road (Exit 416)

Dedicated: Unknown

Presented by: New Bern Garden Club; Garden Club of North Carolina Inc.; NCDOT



Newport, Carteret County

Location: U.S. 70 East and Howard Boulevard

Dedicated: Feb. 15, 1971

Presented by: Newport Bud 'N Shrub Garden Club



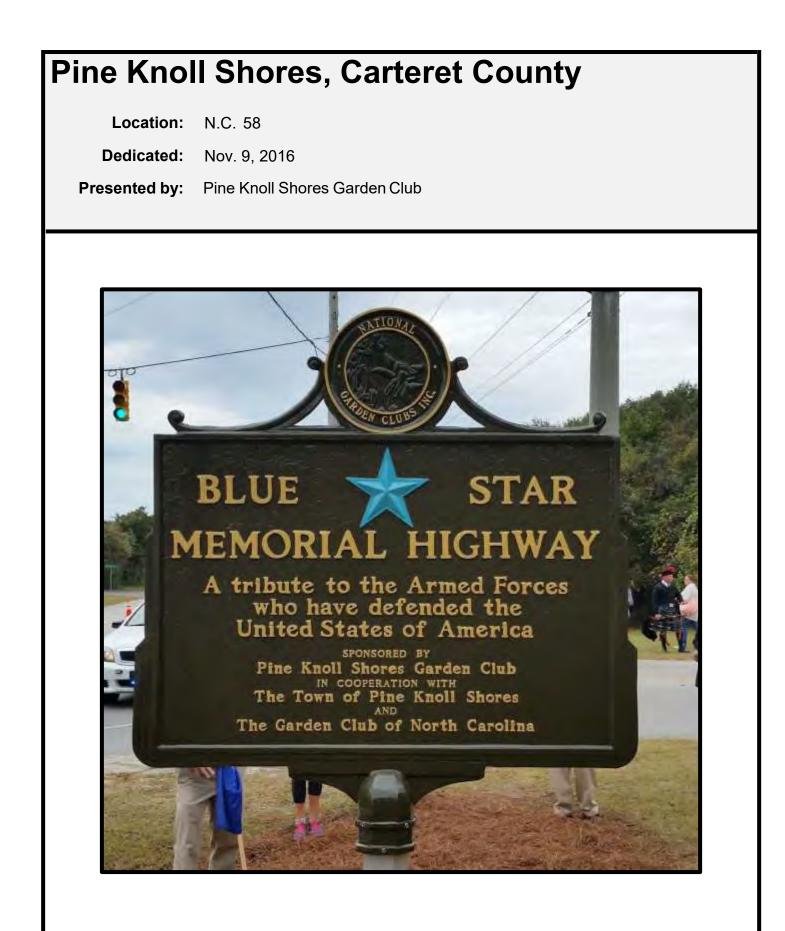
Pilot Mountain, Stokes County

Location: Pilot Mountain Scenic Overlook

Dedicated: Nov. 10, 2013

Presented by: Pinnacle Garden Club; Pilot Mountain Garden Club; Evening Bloomers Garden Club





Reidsville, Rockingham County Location: Access ramp at U.S. 158 West (Richardson Drive) and U.S. 29 South Business (Freeway Drive) **Dedicated:** Presented by: **Reidsville Council of Garden Clubs** MEMORIAL HIGHWAY

Rocky Mount, Nash County

Location: Sunset Avenue at Highway 301 (North Wesleyan Boulevard)

Dedicated: This marker was originally installed in 1949. It was reinstalled to its present location on Nov. 20, 2019 following a two-year road construction project.

Presented by: The Rocky Mount Garden Club in cooperation with The Garden Club of NC



Smithfield, Johnston County

Location: U.S. 301 (Brightleaf Boulevard) at Hospital Road

Dedicated:

Presented by: Smithfield Garden Club; Garden Club of North Carolina; North Carolina Highway & Public Works Commission



Spivey's Corner, Sampson County

Location: Spivey's Corner Fire Station

Dedicated: May 25, 2013

Presented by: Just-A-Mere Garden Club; Woodmen of the World Lodge 1034



Back to Program Directory

Statesville, Iredell County

Location: U.S. 64/U.S. 21 intersection in east Statesville

Dedicated: 1950s

Presented by: Brookdale Garden Club



Statesville, Iredell County

Location: Jennings Road and Snow Creek Road

Dedicated: June 22, 2013

Presented by: Field and Stream Garden Club; North Iredell Ruritan Club



Tarboro, Edgecombe County

Location: 3503 N. Main St., west of Indian Lake Recreation Complex (originally U.S. 64A at Lake Valley Drive)
Dedicated: Originally unknown; renovated and moved March 28, 2018

Presented by: Garden Club of North Carolina; North Carolina Highway & Public Works Commission



Trent Woods, Craven County

Location: Chelsea Road near Trent Woods Town Hall

Dedicated: Sept. 9, 2012

Presented by: Trent Woods Garden Club; Town of Trent Woods; National Garden Clubs, Inc.



Wrightsville Beach, New Hanover County

Location: Keel Street at Causeway Drive

Dedicated: Nov. 9, 2023

Presented by: Harbor Island Garden Club and the Town of Wrightsville Beach



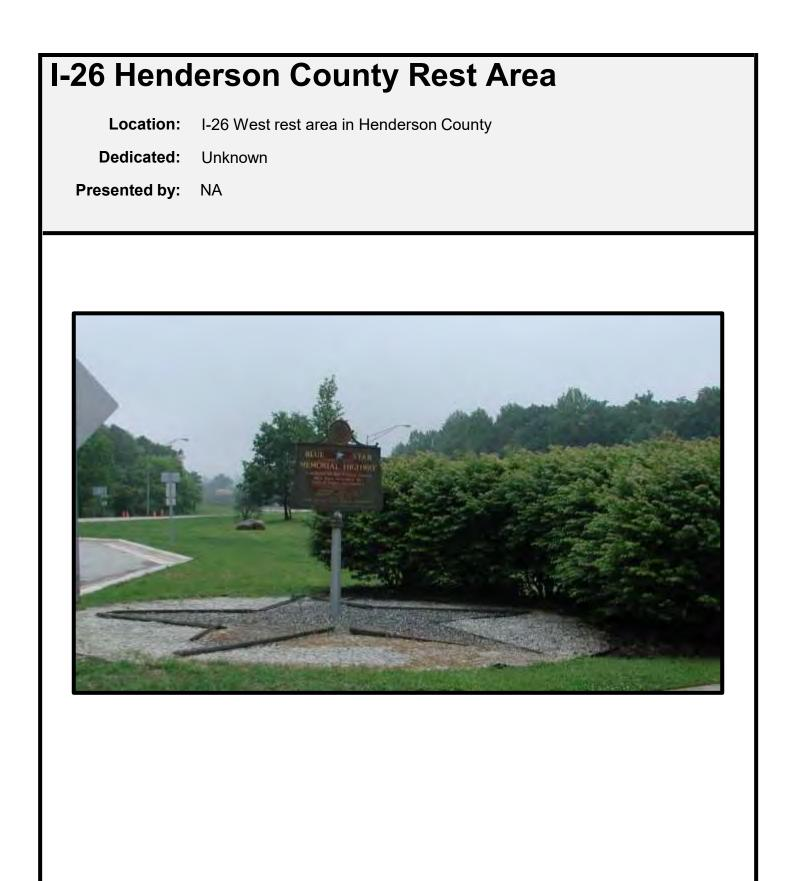
I-26 Buncombe/Henderson County

Location: I-26 Buncombe/Henderson eastbound rest area, relocated from I-26 west mile marker 10, 12 miles south of Asheville.

Dedicated: July 18, 2008

Presented by: Asheville Garden Club





I-26 Madison County

Location: I-26 Welcome Center, Mars Hill

Dedicated: May 18, 2024

Presented by: District 1 and 2 Garden Clubs, The Garden Club of NC and the N.C. Department of Transportation



I-26 Polk County

Location: I-26 West at milepost 36, south of Columbus

Dedicated: September 1977; refurbished and rededicated April 4, 2017

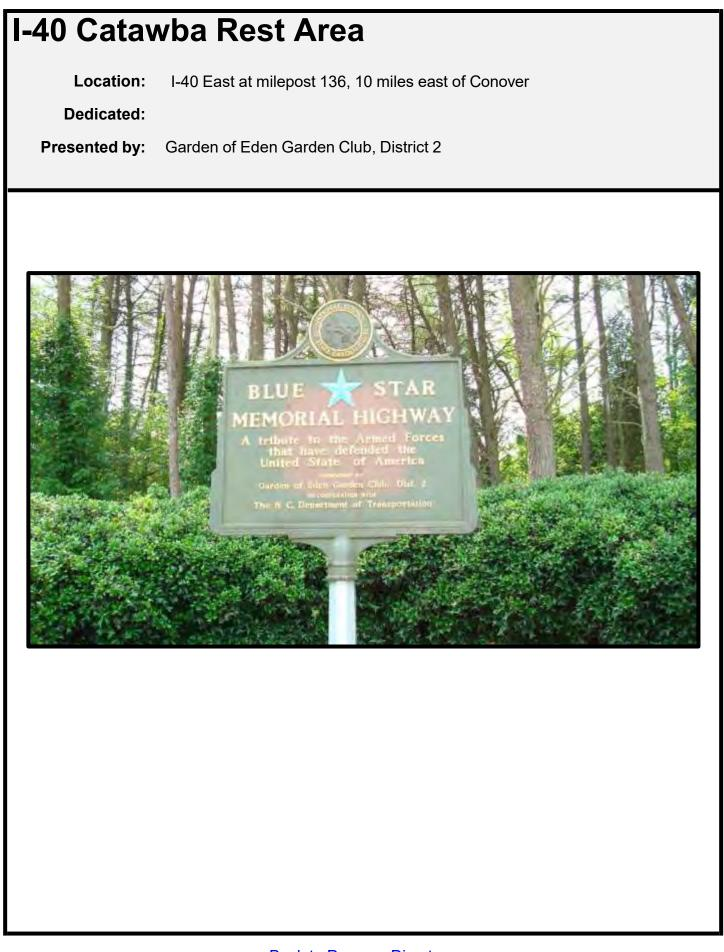
Presented by: Daffy Jills Garden Club; Garden Club of North Carolina; NCDOT

BLUE STAR MEMORIAL HIGHWAY

GARI

A tribute to the Armed Forces that have defended the United States of America

SPONSORED BY Daffy Jills Garden Club IN COOPERATION WITH The Garden Club of North Carolina, Inc. AND Department of Transportation - Raleigh, N. C.





I-40 Duplin County Rest Area I-40 at milepost 364, in median at N.C. 24 interchange, 2 miles west of Location: Warsaw Dedicated: April 6, 2005 Presented by: Garden Club of North Carolina, Inc.

I-40 McDowell County Welcome Center	
Location:	-40 West at milepost 82, 3 miles southwest of Marion
Dedicated:	
Presented by:	Marion Council of Garden Clubs
-	
	BLUE STAR MEMORIAL HIGHWAY
	that hart defended the United Surface of America
	The Matter Control of Control to
A CONTRACTOR	

I-77 Iredell County Rest Area

Location: I-77 Iredell County rest area (Originally I-77 South Mooresville Rest Area north of Statesville)

- **Dedicated:** Originally unknown; moved to new location Feb. 1, 2018
- Presented by: Statesville Garden Council; Garden Club of North Carolina; NCDOT





I-77 Surry County Welcome Center

Location: I-77 milepost 105, at Virginia state line

Dedicated: July 21, 2006

Presented by: Modern Gardeners Garden Club; Surry County Appearance Commission



I-85 Davidson County Rest Area

Location: I-85 North at milepost 99

Dedicated: May 19, 2014

Presented by: Garden Clubs of Davidson County; Davidson County Veterans Council



I-85 Davidson County Rest Area

Location: I-85 South at milepost 99

Dedicated: May 19, 2014

Presented by: Garden Clubs of Davidson County; Davidson County Veterans Council




I-95 Nash County Rest Area (Northbound Lane)

Location: Milepost 142, 1.5 miles north of Dortches, N.C.

Dedicated: This marker was originally dedicated in 1949 and was located at the intersection of Wesleyan Boulevard and May Drive. It was relocated to this rest area as a result of a road widening project that impacted the original location. This marker was rededicated on Nov. 15, 2019

Presented by: Rocky Mount Garden Club





I-95 Robeson County Welcome Center

Location: I-95 at milepost 5

Dedicated: Nov. 13, 2016

Presented by: Youth Garden Club*

*This is the first Youth Garden Club-sponsored Blue Star Memorial Highway Marker in North Carolina.



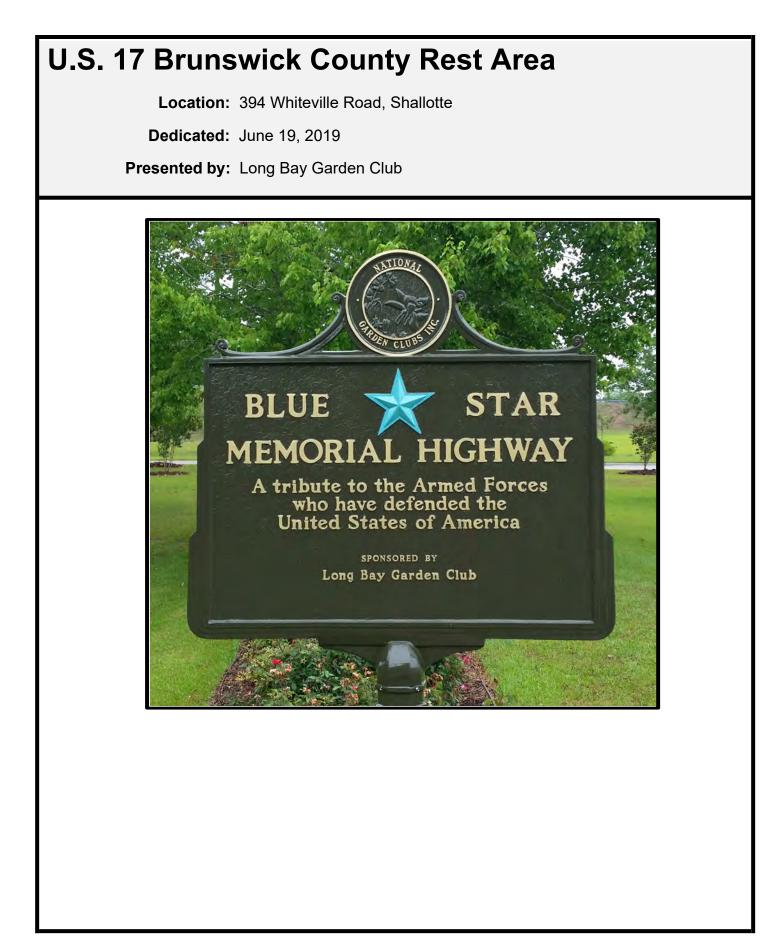
U.S. 17 Beaufort County Rest Area

Location: U.S. 17 rest area in Chocowinity

Dedicated: Nov. 10, 2018

Presented by: Washington Garden Club; American Legion Auxiliary Unit 15





U.S. 64 Dare County Rest Area

Location: U.S. 64 Rest Area in Roanoke Island (originally U.S. 64 and Budleigh Street)

Dedicated: Originally, Feb. 2, 1950; renovated and moved May 5, 2011

Presented by: Garden Club of North Carolina



U.S. 70 Craven County Rest Area

Location: U.S. 70 rest area in Craven County

Dedicated: Sept. 8, 2017

Presented by: Trent Woods Garden Club; Craven County Veterans Council; Elks Post #764, Knights of Columbus; NCDOT



CONTACT

For more information about the Blue Star Memorial Marker Program, please <u>contact the</u> <u>N.C. Department of Transportation</u>.