#### INDEX

### BOARD OF TRANSPORTATION MEETING

### February 6, 2020

	<u>Page No.</u>
Call to Order	9449
Ethics Statement	9449
Approval – Minutes of the January 9, 2020 Board Meeting Minutes	9449
Approval of Projects	9450
Delegated Authority Items	
Approval – Award of Highway Construction Contracts from the January 2020 Letting	9455
Approval – Award of Contracts to Private Firms for Engineering Services	9457
Approval – Funds for Secondary Road Improvement Projects – Statewide Contingency, Public Access, and Economic Development	9461
Approval – Funds for Division-wide Small Construction, Statewide Contingency, Public Access, and Economic Development	9464
Approval – Funds for Specific Spot Safety Improvement Projects	9496
Action Items	
Approval – Additions and Abandonments to State Secondary Road System	9462
Approval – Public Transportation Program	9466
Approval – Rail Program	9479
Approval – Bicycle and Pedestrian	9480
Approval – Aviation Program	9481
Approval – North Carolina Highway Trust Funds	9482
Approval – Funds for Specific Federal Aid Projects	9498
Approval – Revisions to the 2018-2027 and 2020-2029 STIPS	9506
Approval – Municipal and Special Agreements	9563

Approval – Municipal Street System Changes for Powell Bill Program	9570
Approval – Right of Way Resolutions and Ordinances	9571
Approval - Maintenance Allocations	9581
Approval - Submission of Comprehensive Transportation Plans for Mutual Adoption by the Board of Transportation	9588
Committee Reports	9593
Adjournment	9594

#### **BOARD OF TRANSPORTATION MEETING**

#### **February 6, 2020**

#### Call to Order

Chairman Fox called the meeting of the Board of Transportation to order at 9:01 a.m. on Thursday, February 6, 2020, in Raleigh, North Carolina with the following members present in the Board room: Chairman Fox, Overholt, Hunt, Clarke, Bowles, Tulloss, Tarleton, Alford, Moran, Debnam, Cody, Jordan, Zimmer, Taft and Mathis.

Vice Chairwoman Szlosberg-Landis, Board Member Pope and Board Member Lathrop called in to the meeting.

Board Members Perkins was absent.

#### **Ethics Statement**

Chairman Fox read the Ethics Statement advising all members of the Board that may have any conflict of interest, or appearance of conflict, to refrain from participation in that particular item and to file the proper paperwork with the Secretary to the Board of Transportation.

#### Approval – January 9, 2020 Board Meeting Minutes

Chairman Fox stated that the meeting minutes were distributed for review prior to the meeting. Chairman Fox stated if there are no additions or corrections, he would accept a motion to approve the meeting minutes from the January 9, 2020 Board of Transportation meeting. The meeting minutes were unanimously approved by the Board following a motion made by Board Member Debnam and a second by Board Member Clarke.

#### **DELEGATED AUTHORITY ITEMS**

#### Approval – Award of Highway Construction Contracts in December 2019 Letting

Chairman Fox stated that items C, D, E, H, and L are delegated to the Secretary and require no formal action by the Board. He shared that for Item C: All projects were awarded by the Secretary to the low bidder.

#### **Product Evaluation Program Awareness**

Chairman Fox noted that copies of this month's Product Evaluation Program Awareness update were provided to members of the Board for review.

#### **Approval of Projects**

A motion was made by Board Member Clarke and seconded by Board Member Debnam to approve all projects for items G, I-1, I-2, I-4, K, M, N, O, P, R, S and T. (excluding items C, D, E, H, and L as they are delegated authority items and require no formal board action).

Board Member Zimmer recused himself from voting on the following project items:

- Item K Project R-4463A, WBS 35601.1.R2, Craven Co. Div. 2; NC 43 Connector from US 17 to south of US 70. \$1,388,772.00 has previously been approved for preliminary engineering. \$446,494.93 of Regional Strategic Transportation Investments funds will be replaced with BUILD NC BOND funds.
- Item K Project U-5917, WBS 44679.1.1, Pitt Co. Div. 2; SR 1704 (Fourteenth Street) from Red Banks Road to SR 1708 (Firetower Road). \$1,990,439.00 has previously been approved for preliminary engineering. \$274,944.59 of Division Strategic Transportation Investments funds will be replaced with BUILD NC BOND funds.
- Item N Project B-4484, CRAVEN County; SR 1470, BRIDGE 138 AND BRIDGE 139

   OVER THE NEUSE RIVER ON SR 1470. PROJECT ADDED TO UTILIZE BUILD NC
   BONDS.
- Item N Project B-4863, CARTERET county; SR 1335 (ISLAND ROAD), REPLACE LIFT SPAN ON BRIDGE 150073 AND BRIDGE 150096 OVER THE STRAITS AT HARKERS ISLAND. PROJECT TO UTILIZE BUILD NC BONDS.
- Item N Project R-2513A, US 17, NC 43 TO SR 1438 (SPRUILL TOWN ROAD).
   PROJECT TO UTILIZE BUILD NC BONDS.
- Item N Project R-3403B, CRAVEN County; US 17, SR 1433 (ANTIOCH ROAD) TO NC 43. PROJECT TO UTILIZE BUILD NC BONDS.
- Item N Project R-4463A, CRAVEN County; NC 43 CONNECTOR, US 17 BUSINESS TO SOUTH OF US17/US 70. COST INCREASE EXCEEDING \$2 MILLION AND 25% THRESHOLDS.
- Item N Project EB-5600, NEW HANOVER COUNTY; SR 1219 (SOUTH 17TH STREET), HOSPITAL PLAZA TO INDEPENDENCE BOULEVARD. CONSTRUCT MULTIUSE PATH. TO BALANCE FUNDING, DELAY CONSTRUCTION FROM FY 20 TO FY 22.
- Item O C-5600 BB 50061, NEW HANOVER COUNTY; This Rail Agreement will provide operational support to the Authority to operate The Queen City Express Intermodal Service between the Port of Wilmington and the Authority's Charlotte inland terminal. The Agreement provides for extending funding of the Queen City Express as provided for federal fiscal years 2017, 2018 and 2019 in an earlier agreement. Federal CMAQ Funding set out in the new agreement will provide the first year of intermodal service followed by two years of continued support, subject to CMAQ funding availability

- (federal fiscal years 2020, 2021, and 2022). The total estimated cost to the Department is \$8,878,302.
- Item O Project U-4902C, 40238.1.3, NEW HANOVER COUNTY; This Project consists of improvements on US 17 Business (Market Street) from north of US 117 / NC 132 (College Road) to Station road. At the request of the Developer, the Department shall prepare the design for the installation of two turn lanes and drainage work for Hendrick Honda. The Developer shall reimburse the Department 100% of the work. The estimated reimbursement is \$32,100.
- Item R-9 Project 8.1620402, Hanes Mall Boulevard adjacent to I-40 in Winston-Salem Forsyth County; Disposal of approximately 1.31 acre surplus right of way to Mark English for \$147,225.

Board Member Lathrop recused himself from voting on the following project items:

- Item I-1 Project 21-CT-011, ANSON COUNTY; FY21 Community Transportation Admin. Administrative costs related to rural community transportation services Application Number: 1000008617.
- Item G Project 52038, Hoke County; Steeplechase; Extend SR 1265, Porlock Way;
   Extend SR 1268, Flat Race Lane.
- Item K Project U-5748; WBS 50168.1.1; US 401 at SR 2044 (Ligon Mill Road) / SR 2224 (Mitchell Mill Road) intersection in Raleigh. \$1,300,000.00 has previously been approved for preliminary engineering. \$617,277.72 of Regional Strategic Transportation Investments funds will be replaced with BUILD NC BOND funds. \$196,902.45 of additional BUILD NC BOND funds are requested.
- Item M Project C-5604OC; 43714.3.7, CMAQ-0520(058), Walnut Creek Greenway
  Extension from the existing greenway at SR 1348 (Trailwood Drive) to North Carolina
  State University Centennial Campus in Raleigh. Funds are needed for construction to
  install a greenway.
- Item M Project C-5604OC; 43714.2.7, CMAQ-0520(058); Walnut Creek Greenway
  Extension from the existing greenway at SR 1348 (Trailwood Drive) to North Carolina
  State University Centennial Campus in Raleigh. \$9,080.00 has previously been
  approved for right of way and utilities. Additional funds are needed as requested.

- Item N Project U-6093, SR 2542 (ROCK QUARRY ROAD), OLDE BIRCH ROAD TO SR 2544 (SUNNYBROOK ROAD) IN RALEIGH. WIDEN TO 4-LANE DIVIDED FACILITY. TO REFLECT CURRENT CITY DELIVERY SCHEDULE, DELAY RIGHT OF WAY AND CONSTRUCTION FROM FY 19 TO FY 20 (18-27 STIP) / ADD RIGHT OF WAY AND CONSTRUCTION IN FY 20 NOT PREVIOUSLY PROGRAMMED (20-29 STIP).
- Item N Project R-5709; NC 211, US 15 / US 501 IN ABERDEEN TO SR 1244 (WEST PALMER STREET) / SR 1311 (MOCKINGBIRD HILL ROAD) IN RAEFORD. WIDEN TO MULTILANES. PROJECT TO UTILIZE BUILD NC BONDS. TO ALLOW ADDITIONAL TIME FOR PLANNING AND DESIGN DELAY RIGHT-OF-WAY FROM FY 20 TO FY 21 AND CONSTRUCTION FROM FY 23 TO 24.
- Item N Project U-5857; SR 1406 (ROCKFISH ROAD), SR 1418 (LINDSAY ROAD) TO SR 1003 (CAMDEN ROAD) NEAR FAYETTEVILLE. WIDEN TO MULTILANES.
- PROJECT TO UTILIZE BUILD NC BONDS. COST INCREASE EXCEEDING \$2
   MILLION AND 25% THRESHOLDS.
- Item O Project U-6093, I-5111, 42346.3.1, 47748.1.1, 47748.2.1, 47748.3.1; The Project consists of improvements on I-40 from I-440 / US 64 (Exit 301) to just north of SR 1525 (Cornwallis Road) including improvements to NC 42 and SR 1010 (Cleveland Road) and SR 2542 (Rock Quarry Road) from Olde Birch Road to SR 2544 (Sunnybrook Road). The Department will utilize federal BGDA funding originally allocated to the Municipality for Project U-6093 and will incorporate the U- 6093 Project into the existing Design-Build contract. The Municipality will provide the non-federal match for the BGDA funding, all costs that exceed the total available funding for the U-6093 project, and funding for any betterments requested. This agenda item supersedes the item that was originally approved Jan 9, 2020.
- Item O Project U-5302, 48000.3.1; The Project consists of improvements on US 401 south of SR 1006 (Old Stage Road) to south of SR 2538 (Mechanical Boulevard). This Utility Agreement is to adjust and relocate water and sewer lines during construction.
   The Municipality shall pay all costs upon completion. The estimated cost is \$1,648,000.
- Item O Project C-5601F/C-5601G 50062.5.1, North Carolina State University, Clean Energy Technology Center (CETC) Wake County; This Project consists of the development and operation of a clean fuel advanced technology outreach and awareness program, including sub-awards for projects in eligible counties in North Carolina. The Project will be administered by the Clean Energy Technology Center

- (CETC) at NC State University. The Department shall reimburse 80% from the CMAQ funds, not to exceed \$2,335,132. The CETC will be responsible for the 20% (\$583,783) nonfederal match for the CMAQ funds authorized and all costs that exceed the total available funding of \$2,918,915.
- Item O Project EB-5787 46433.3.1, Town of Mooresville Iredell County; This Project consists of construction of a greenway extension from Bellingham Park to Johnson Dairy Road in Mooresville. The Department will participate in 80% of eligible costs up to \$3,555,200. The Municipality shall provide a 20% non-federal match of \$888,800 and all costs that exceed the total available funding of \$4,444,000.
- Item O Project 12RE.103613, 12RE.203613, 12.103611, 12.203611 City of Mount
  Holly Gaston County; This Project consist of routine maintenance and/or mowing
  services within the right of way of certain state-maintained routes in Mount Holly. The
  Municipality will perform the work. The Department shall reimburse the Municipality up to
  \$40,000 annually for the maintenance and/or mowing services.

## **NCDOT Board of Transportation Agenda**

### **ITEM C**

### **JANUARY 21, 2020**

According to Executive Order No. 2 and G.S. 143B-350(g), the Board is requested to concur with staff recommendations and delegate authority to the Secretary to award the following highway construction projects.

# HIGHWAY LETTING NORTH CAROLINA DEPARTMENT OF TRANSPORTATION DIVISION OF HIGHWAYS

RALEIGH N.C. JANUARY 21, 2020 DIVISION 00010

C204511 53019.3.GV1 0077022 MECKLENBURG I-5769

PROPOSAL LENGTH 1.360 MILES

TYPE OF WORK PAVEMENT AND BRIDGE REHABILITATION.

LOCATION I-77 FROM I-277 TO 0.7 MILE NORTH OF NC-27.

EST CONST PROGRESS.... FY-2020..35% OF BID

FY-2021..63% OF BID FY-2022..02% OF BID

RPN 001 7 BIDDER(S) DBE GOAL 2.00 %

ESTIMATE 12,694,427.12

DATE AVAILABLE MAR 02 2020 FINAL COMPLETION AUG 01 2021

	\$ TOTALS	% DIFF
BOGGS CONTRACTING INC MONROE, NC	10,448,341.26	-17.7
FLATIRON CONSTRUCTORS INC MORRISVILLE, NC	11,800,649.05	-7.0
SOUTHERN ROAD & BRIDGE LLC TARPON SPRINGS, FL	11,947,121.05	-5.9
AMERICAN CIVIL CONSTRUCTORS WEST COAST LLC BENICIA, CA	12,377,300.00	-2.5
CROWDER CONSTRUCTION COMPANY CHARLOTTE, NC	12,810,522.78	+0.9
OLYMPUS PAINTING CONTRACTORS INC TARPON SPRINGS, FL	13,138,121.39	+3.5
BLYTHE DEVELOPMENT CO CHARLOTTE, NC	17,443,338.88	+37.4

ESTIMATE TOTAL 12,694,427.12

LETTING TOTAL 10,448,341.26 -17.7



#### NCDOT FEBRUARY 2020 Board of Transportation Agenda

According to Executive Order No. 2 and G. S. 143B-350 (g) the Board is requested to concur with staff recommendations and delegate authority to the Secretary to award contracts to private firms for engineering services.

#### **Professional Services Management**

#### **Chief Deputy Secretary**

#### **Transportation Planning Division – Planning & Forecasting**

The following is a supplemental contract to a previous contract approved by the Board with the same engineering firm. This supplemental contract was necessary due to approved additional work that was unknown at the inception and is required of the firm to complete the project. Our staff has completed the actions in accordance with the policies and procedures adopted by the Board on May 7, 2009. This is for information only.

**STATEWIDE** 

Description of work: 2018 General Transportation Planning Services LSC Firm: AECOM Technical Services of North Carolina Inc.

Chicago, IL

Original Engineering Fee: \$250,000.00 Supplemental Fee: \$300,000.00

SPSF Utilization: 0%

#### **Transportation Planning Division**

After careful evaluation of the workload and schedules of the work that can be accomplished by our staff, it was determined necessary to employ private firms for Strategic Transportation Corridors Master Plans – Corridor Planning on an as needed basis for various federal-aid and state funded projects to support the Transportation Planning Division. These contracts will expire two (2) years; with a one (1) year extension possible after the date of execution or after the contract amount has been depleted, whichever occurs first. Our staff has completed the actions for employing private firms in accordance with the policies and procedures adopted by the Board on May 7, 2009. This is for information only.

#### **STATEWIDE**

Description of Work: 2020 Strategic Transportation Corridors Master Plans

Corridor Planning LSC
 GS NC PC, Nashville, TN

Firm: GS NC PC, Nashville, 1

Maximum Engineering Fee: \$500,000.00

SPSF Utilization: 0%

Description of Work: 2020 Strategic Transportation Corridors Master Plans

- Corridor Planning LSC

Firm: Dewberry Engineers Inc, Raleigh, NC

Maximum Engineering Fee: \$500,000.00

SPSF Utilization: Patriot Transportation Engineering PLLC

25% / \$125,000.00

Description of Work: 2020 Strategic Transportation Corridors Master Plans

Corridor Planning LSC

Firm: HNTB North Carolina PC, Raleigh, NC

Maximum Engineering Fee: \$500,000.00

SPSF Utilization: Clearbox Forecast Group PLLC

5% / \$25,000.00

Description of Work: 2020 Strategic Transportation Corridors Master Plans

- Corridor Planning LSC

Firm: Kimley-Horn & Associates Inc, Raleigh, NC

Maximum Engineering Fee: \$500,000.00

SPSF Utilization: 0%

Description of Work: 2020 Strategic Transportation Corridors Master Plans

Corridor Planning LSC

Firm: Three Oaks Engineering, Durham, NC

Maximum Engineering Fee: \$500,000.00

DBE/WBE/SPSF Utilization: 100%

### **Deputy Secretary for Multi-Modal Transportation**

#### **Ferry Division**

After careful evaluation of the workload and schedules of the work that can be accomplished by our staff, it was determined necessary to employ private firms for Naval Architecture & Related Engineering Services on an as needed basis for various federal-aid and state funded projects to support the Ferry Division. These contracts will expire two (2) years; with up to three (3) 1-year extensions possible after the date of execution or after the contract amount has been depleted, whichever occurs first. Our staff has completed the actions for employing private firms in accordance with the policies and procedures adopted by the Board on May 7, 2009. This is for information only.

#### **STATEWIDE**

Description of Work: 2020 Naval Architecture & Related Engineering

Services LSC

Firm: Elliott Bay Design Group North Carolina PLLC, Seattle,

WA

Maximum Engineering Fee: \$6,000,000.00

SPSF Utilization: 100%

#### **Chief Operating Officer**

#### Chief Engineer

#### **Transportation Mobility and Safety Division**

The following is a supplemental contract to a previous contract approved by the Board with the same engineering firm. This supplemental contract was necessary due to approved additional work that was unknown at the inception and is required of the firm to complete the project. Our staff has completed the actions in accordance with the policies and procedures adopted by the Board on May 7, 2009. This is for information only.

#### **STATEWIDE**

Description of work: 2018 Transportation Mobility and Safety Division LSC

Firm: Davenport, Winston-Salem, NC

Original Engineering Fee: \$1,000,000.00 Supplemental Fee: \$300,000.00

DBE/MBE/SPSF Utilization: 100%

#### **Deputy Chief Engineer**

#### Design-Build

The following are supplemental contracts to previous contracts approved by the Board with the same engineering firms. These supplemental contracts were necessary due to approved additional work that was unknown at the inception and is required of the firms to complete the project. Our staff has completed the actions in accordance with the policies and procedures adopted by the Board on May 7, 2009. This is for information only.

#### **STATEWIDE**

Description of work: 2016 On-Call General Engineering Services LSC

Firm: Mott MacDonald I&E LLC, Pittsburgh, PA

Original Engineering Fee: \$3,000,000.00 Previous Supplemental Fee: \$1,000,000.00

Supplemental Fee: One-year Time Extension Only.

SPSF Utilization: N/A

Description of work: 2016 On-Call General Engineering Services LSC

Firm: HNTB North Carolina PC, Raleigh, NC

Original Engineering Fee: \$3,000,000.00
Previous Supplemental Fee: \$1,500,000.00

Supplemental Fee: One-year Time Extension Only.

SPSF Utilization: N/A

#### **Technical Services**

#### **Environmental Analysis Unit**

The following are supplemental contracts to previous contracts approved by the Board with the same engineering firms. These supplemental contracts were necessary due to approved additional work that was unknown at the inception and is required of the firms to complete the project. Our staff has completed the actions in accordance with the policies and procedures adopted by the Board on May 7, 2009. This is for information only.

**STATEWIDE** 

Description of work: 2018 EAU Natural Environmental Studies and

Services LSC

Firm: NV5 Engineers and Consultants Inc, Raleigh, NC

Original Engineering Fee: \$3,000,000.00 Supplemental Fee: \$1,000,000.00

SPSF Utilization: 0%

Description of work: 2018 EAU Natural Environmental Studies and

Services LSC

Firm: RK&K, Raleigh, NC

Original Engineering Fee: \$3,000,000.00 Supplemental Fee: \$3,000,000.00

SPSF Utilization: 0%

# NCDOT FEBRUARY 2020 BOARD OF TRANSPORTATION AGENDA Secondary Road Improvement Projects (Highway and Trust Funds)

According to G.S. 143B-350(g), the Board is requested to concur with staff recommendations and delegate authority to the Secretary to approve funds for Secondary Road Improvement projects

Div / County	SR No. / Road Name	Description	Amount
Division 14	SR 1395	Grade, Drain, Base & Pave	
Haywood	Cove Creek	Increase Funds	\$378,000.00
	Road	WBS 47627.3.1	

**Item E Summary:** 

1 Projects to Increase Funds \$ 378,000.00

### Additions to the State Highway System:

County	Petition Number	Length Added (Miles)	Description and/or Subdivision	Date of Report
<b>Division 1</b> Dare	52034	0.07 0.38 0.09 0.13	Nottingham II and Wildwoods Maid Marian Court Extend SR 1315, Sherwood Drive Extend SR 1315, The Dogwoods Extend SR 1315, The Dogwoods West	01/08/20
<b>Division 4</b> Johnston	52035	0.13 0.08 0.20	Sherrill Place Edgewood Lane Fieldsview Drive Waterpine Drive	12 17/19
Johnston	52036	0.20 0.08 0.30 0.07 0.23	Vineyards at Tuscany Extend SR 2833, Tuscan Ridge Way E Copenhaver Drive W Copenhaver Drive N Stonehaven Way Rothes Court	12/18/19
<b>Division 8</b> Chatham	52037	0.62 0.11 0.10 0.10	Fieldstone Fieldstone Lane Clarence Lane Linda Lee Circle Runa Court	09/24/19
Hoke	52038	0.13 0.02	Steeplechase Extend SR 1265, Porlock Way Extend SR 1268, Flat Race Lane	10/28/19
<b>Division 9</b> Rowan	52039	0.11	Mooresville Motorsports Center Performance Road	12/06/19
Division 12 Iredell	52040	0.14 0.03	Windemere Habersham Loop Crofton Court	12/18/19
Lincoln	52041	0.40	Walnut Ridge Walnut Ridge Drive	09/18/19

### Abandonments from the State Highway System:

County	Petition Number	Length Abandoned (Miles)	Description and/or Subdivision	Date of Report
<b>Division 5</b> Vance	52042	0.15	SR 1563, Bryant Abbott Road Retain 0.49 miles	08/13/19
<b>Division 9</b> Forsyth	52043	0.02	SR 2603, Littlejohn Road Retain 0.29 miles	11/13/19
Rowan	52044	0.02	SR 1268, McCleave Road Retain 0.03 miles	12/09/19
Rowan	52045	0.32	SR 2684, RCCC Road Retain 0.00 miles	12/12/19
<b>Division 10</b> Mecklenburg	52046	0.31	SR 3644, Miller Road Retain 0.00 miles	11/08/19
Summary:		•	ned for addition – 22 ned for abandonment - 5	

### **Corrections to the State Highway System:**

County	Requested Action
Craven	Petition 52012 approved on January 9, 2020 incorrectly added SR 2086 for 0.56 miles. This distance should be corrected to 0.62 miles retroactive to January 9, 2020.
Lee	Petition 51753. The addition distance for Lark Lane, SR 1602 should be corrected to 0.47 miles. This correction is retroactive to December 6, 2018.
Lincoln	Petition 52031, Blue Sky Drive was erroneously omitted from the January 2020 Board agenda. Blue Sky Drive should have been added at a length of 0.15 miles. This correction is retroactive to January 9, 2020.
Pitt	Petition 52014 approved on January 9, 2020 incorrectly added SR 2518 for 0.21 miles. This distance should be corrected to 0.22 miles retroactive to January 9, 2020.
Union	The addition for Petition 52027, Hawfield Road was listed incorrectly as 0.03 miles. The correct length of addition should be 0.04 miles. This correction in retroactive to January 9, 2020.

### NCDOT FEBUARY 2020 BOARD OF TRANSPORTATION AGENDA

#### **Funds Request**

Division-wide Small Construction, Statewide Contingency, Public Access, Economic Development, High Impact/Low Cost

According to Executive Order No. 2 and G.S. 143B-350(g), the Board is requested to concur with staff recommendation and delegate authority to the Secretary to approve funds for specific Division-wide Small Construction / Statewide Contingency projects.

County	Description	Туре	Amount
County	Description	Турс	Amount
Div 2 Pitt	City of Greenville – traffic signal installation on Arlington Blvd at the entrance of Physicians East and West Arlington Commercial Park WBS 48186	Contingency	\$500,000.00
	WB3 40100	TOTAL	ψ300,000.00
Div 2 Pitt	NC-43 (5th Street) installation of pedestrian crosswalk off Treybrooke Circle near ECU College of Nursing	Contingency	\$80,000.00
	WBS 49085	TOTAL	\$80,000.00
Div 5 Wake	Town of Fuquay Varina – Install traffic signal at the proposed second entrance to industry on NC-55 just south of US-401	Econ Development	\$150,000.00
	WBS 49088	TOTAL	\$150,000.00
Div 6 Columbus	Town of Lake Waccamaw – Adjust sanitary sewer that conflicts with the bridge embankment near bridge 363 on SR 1947	Contingency	\$30,000.00
	(Bella Colla Rd) WBS 48840	TOTAL	\$30,000.00
Div.C	In stall singulation of OD 4400		
Div 6 Cumberland	Install signal at the intersection of SR 1108 (Lakewood Dr) and Towbridge Rd and construct 100' EB left turn lane and 100' WB	Contingency	\$163,000.00
	right turn lane on SR 1108 (Lakewood Dr) approach WBS 49081	TOTAL	\$163,000.00
Div 14 Henderson	Town of Fletcher – Install traffic signal at the intersection of SR 1553 (Hooper's Creek Rd) and Wildbriar Rd	Contingency	\$50,000.00
	WBS 49092	TOTAL	\$50,000.00
Statewide	WBS 72.2000 was established (06/16) for paving school bus drives and stabilizing bus parking areas at public schools [N.C.G.S. 136-	Public Access	(\$61,830.00)
	18(17)] Decrease funds	TOTAL	(\$61,830.00)

#### NCDOT FEBUARY 2020 BOARD OF TRANSPORTATION AGENDA

### **Funds Request**

Division-wide Small Construction, Statewide Contingency, Public Access, Economic Development, High Impact/Low Cost

Summary:	Number of Divisions	4
	Number of Projects	7

Small Construction Commitment	\$0.00
Public Access Commitment	(\$61,830.00)
Contingency Commitment	\$823,000.00
<b>Economic Development Commitment</b>	\$150,000.00
High Impact/Low Cost Commitment	\$0.00

TOTAL: \$911,170.00

### **Public Transportation Program**

Division	<u>Project</u> <u>Number</u>	<u>5311</u>	Estimated Proj	ect Cost
01	21-CT-005			
		ALBEMARLE REGIONAL FY21 Community Transportation Admin. Administrative costs related to rural community transportation services.	\$523,794	Total
		Application Number: 1000008524	\$419,035	Federal
			\$26,189	State
			\$78,570	Local
01	21-CT-023	CHOANOKE PUBLIC FY21 Community Transportation Admin.		
		Administrative costs related to rural community transportation services.  Application Number: 1000008302	\$573,728	Total
		·	\$458,982	Federal
			\$28,686	State
			\$86,060	Local
01	21-CT-025	HYDE COUNTY NON-PROFIT PRIVATE FY21 Community Transportation Admin.		
		Administrative costs related to rural community transportation services Application Number: 1000008455	\$136,063	Total
			\$108,850	Federal
			\$6,803	State
			\$20,410	Local
01	21-CT-040	COUNTY OF HARNETT		
		FY21 Community Transportation Admin. Administrative costs related to rural community transportation services Application Number: 1000008457	\$285,696	Total
		··	\$228,556	Federal
			\$14,284	State
			\$42,856	Local
01	21-CT-048	COUNTY OF DARE FY21 Community Transportation Admin.		
		Administrative costs related to rural community transportation services Application Number: 1000008448	\$143,399	Total
			\$114,719	Federal
			\$7,169	State
			\$21,511	Local
01	21-CT-066	WASHINGTON COUNTY FY21 Community Transportation Admin.		
		Administrative costs related to rural community transportation services Application Number: 1000008284	\$94,235	Total
		Application Hambon 1000000204	\$75,388	Federal
			\$4,711	State
			\$14,136	Local

01	21-CT-067	GATES COUNTY FY21 Community Transportation Admin. Administrative costs related to rural community transportation services Application Number: 1000008486	\$122,476	Total
			\$97,980	Federal
			\$6,123	State
			\$18,373	Local
02	21-CT-017	BEAUFORT COUNTY DEVELOPMENTAL		
		FY21 Community Transportation Admin.  Administrative costs related to rural community transportation services  Application Number: 1000008321	\$192,136	Total
		Application Number: 1000006321	\$153,708	Federal
			\$9,606	State
			\$28,822	Local
02	21-CT-029	CRAVEN COUNTY		
		FY21 Community Transportation Admin.  Administrative costs related to rural community transportation services.	\$314,032	Total
		Application Number: 1000008187	\$251,225	
			\$15,701	
			\$47,106	
00	04 07 000	ODAVEN COUNTY	, ,	
02	21-CT-029	CRAVEN COUNTY FY21 Community Transportation Operating		
		Operating costs related to rural community transportation services. Application Number: 1000008188	\$137,430	
			\$68,715	
				State
			\$68,715	Local
02	21-CT-034	LENOIR COUNTY FY21 Community Transportation Admin.		
		Administrative costs related to rural community transportation services Application Number: 1000008271	\$254,132	Total
			\$203,305	Federal
			\$12,706	State
			\$38,121	Local
02	21-CT-054	CARTERET COUNTY		
		FY21 Community Transportation Admin.  Administrative costs related to rural community transportation services	\$249,722	Total
		Application Number: 1000008510	\$199,777	Federal
			\$12,486	State
			\$37,459	Local
02	21-CT-059	GREENE COUNTY		
~ <b>-</b>	0. 000	FY21 Community Transportation Admin.  Administrative costs related to rural community transportation services	¢120 670	Total
		Application Number: 1000008586	\$120,678 \$96.542	
			\$96,542 \$6,033	
			\$18,103	
			φ10,103	Lucai

02	21-CT-064	PITT COUNTY FINANCE LF FY21 Community Transportation Admin. Administrative costs related to rural community transportation services.	<b>#</b> 040.004	Tarak
		Application Number: 1000008460	\$219,301	
			\$175,440	
			\$10,965	
			\$32,896	Local
03	21-CT-012	DUPLIN COUNTY FY21 Community Transportation Admin.		
		Administrative costs related to rural community transportation services Application Number: 1000008281	\$235,558	Total
		Application Name of the Control of t	\$188,446	Federal
			\$11,777	State
			\$35,335	Local
03	21-CT-015	SAMPSON COUNTY		
		FY21 Community Transportation Admin.  Administrative costs related to rural community transportation services	\$235,212	Total
		Application Number: 1000008130	\$188,169	
			\$11,760	
			\$35,283	
			φ33,263	Lucai
03	21-CT-055	ONSLOW UNITED TRANSIT FY21 Community Transportation Admin.		
		Administrative costs related to rural community transportation services.  Application Number: 1000008604	\$292,418	Total
			\$233,934	Federal
			\$14,620	State
			\$43,864	Local
03	21-CT-069	PENDER ADULT SERVICES, INC.		
		FY21 Community Transportation Admin. Administrative costs related to rural community transportation services	\$202,074	Total
		Application Number: 1000008594	\$161,659	Federal
			\$10,103	
			\$30,312	Local
00	04 07 005	DDUNGWICK TRANSIT SYSTEM INC		
03	21-CT-085	BRUNSWICK TRANSIT SYSTEM INC FY21 Community Transportation Admin.		
		Administrative costs related to rural community transportation services Application Number: 1000008598	\$252,331	Total
			\$201,864	
			\$12,616	
			\$37,851	Local
04	21-CT-039	COMMUNITY AND SENIOR SERVICES OF JOHNSTON COUNTY FY21 Community Transportation Admin.		
		Administrative costs related to rural community transportation services.	\$457,949	Total
		Application Number: 1000008215	\$366,359	Federal
			\$22,897	State
			\$68,693	Local

04	21-CT-043	CITY OF ROCKY MOUNT FY21 Community Transportation Admin. Administrative costs related to rural community transportation services	\$359,778	Total
		Application Number: 1000008418	\$287,822	Federal
			\$17,988	State
			\$53,968	
04	21-CT-043	CITY OF ROCKY MOUNT		
04	21-01-043	FY21 Community Transportation Operating Operating costs related to rural community transportation services		
		Application Number: 1000008422	\$250,000	
			\$125,000	
			\$0	State
			\$125,000	Local
04	21-CT-047	GOLDSBORO WAYNE TRANSPORTATION FY21 Community Transportation Admin.		
		Administrative costs related to rural community transportation services Application Number: 1000008620	\$267,084	Total
		Application Number: 100000020	\$213,667	Federal
			\$13,354	State
			\$40,063	Local
05	21-CT-030	KERR AREA TRANSPORTATION		
		FY21 Community Transportation Admin.  Administrative costs related to rural community transportation services.	\$768,266	Total
		Application Number: 1000008744	\$614,612	
			\$38,413	
			\$115,241	
			φ115,241	Local
05	21-CT-063	WAKE COUNTY FY21 Community Transportation Admin.		
		Administrative costs related to rural community transportation services Application Number: 1000008623	\$283,306	Total
			\$0	Federal
			\$240,810	State
			\$42,496	Local
05	21-CT-083	PERSON COUNTY		
		FY21 Community Transportation Admin. Administrative costs related to rural community transportation services	\$182,698	Total
		Application Number: 1000008146	\$146,158	Federal
			\$9,134	State
			\$27,406	Local
06	21 CT 044	CLIMBEDI AND COLINTY ENIANCE DEDT		
06	21-CT-044	CUMBERLAND COUNTY FINANCE DEPT FY21 Community Transportation Admin.  Administrative costs related to rural community transportation convices		
		Administrative costs related to rural community transportation services Application Number: 1000008557	\$187,697	
			\$150,157	
			\$9,384	
			\$28,156	Local

06	21-CT-053	BLADEN COUNTY FY21 Community Transportation Admin.		
		Administrative costs related to rural community transportation services Application Number: 1000008546	\$158,913	Total
			\$127,130	Federal
			\$7,945	
			\$23,838	Local
06	21-CT-074	ROBESON COUNTY FY21 Community Transportation Admin.		
		Administrative costs related to rural community transportation services Application Number: 1000008539	\$437,729	Total
		Application Hambon 1000000000	\$350,183	Federal
			\$21,886	State
			\$65,660	Local
06	21-CT-076	COLUMBUS COUNTY		
		FY21 Community Transportation Admin.  Administrative costs related to rural community transportation services	\$195,677	Total
		Application Number: 1000008548	\$156,541	
			\$9,783	
			\$29,353	
0.7	0004 OT 040	CLIII FORD COUNTY	. ,	
07	2021-CT-049	GUILFORD COUNTY FY21 Community Transportation Admin.		
		Administrative costs related to rural community transportation services Application Number: 1000008463	\$187,385	
			\$149,908	
			\$9,369	
			\$28,108	Local
07	21-CT-041	ALAMANCE COUNTY TRANSPORTATION FY21 Community Transportation Admin.		
		Administrative costs related to rural community transportation services Application Number: 1000008240	\$201,224	Total
		Application Number: 1000000240	\$160,979	Federal
			\$10,061	State
			\$30,184	Local
07	21-CT-056	ORANGE COUNTY		
		FY21 Community Transportation Admin.  Administrative costs related to rural community transportation services	\$179,189	Total
		Application Number: 1000008585	\$143,351	
			\$8,959	
			\$26,879	
07	04 OT 050	ADTO OF DOCKING HAM COLINTY	. ,	
07	21-CT-058	ADTS OF ROCKINGHAM COUNTY FY21 Community Transportation Admin.		
		Administrative costs related to rural community transportation services Application Number: 1000008502	\$330,198	
			\$264,158	
			\$16,509	
			\$49,531	Local

07	21-CT-088	CASWELL COUNTY FY21 Community Transportation Admin.		Total
		Administrative costs related to rural community transportation services Application Number: 1000008256	\$123,338	Federal
			\$98,670	State
			\$6,166	Local
			\$18,502	Local
08	21-CT-050	CHATHAM TRANSIT NETWORK		
		FY21 Community Transportation Admin.  Administrative costs related to rural community transportation services	\$265,604	Total
		Application Number: 1000008543	\$212,483	Federal
			\$13,280	
			\$39,841	Local
08	21-CT-061	THE COUNTY OF LEE		
08	21-01-001	FY21 Community Transportation Admin.	•	
		Administrative costs related to rural community transportation services.  Application Number: 1000008329	\$221,254	
			\$177,003	
			\$11,062	
			\$33,189	Local
08	21-CT-062	MOORE COUNTY FY21 Community Transportation Admin.		
		Administrative costs related to rural community transportation services.  Application Number: 1000008661	\$304,630	Total
		Application Number: 100000001	\$243,704	Federal
			\$15,231	State
			\$45,695	Local
08	21-CT-071	SCOTLAND COUNTY		
		FY21 Community Transportation Admin.  Administrative costs related to rural community transportation services	\$153,640	Total
		Application Number: 1000008482	\$122,912	
			\$7,682	
			\$23,046	
			<del></del> ,	
08	21-CT-073	RANDOLPH COUNTY SENIOR ADULTS FY21 Community Transportation Admin.		
		Administrative costs related to rural community transportation services. Application Number: 1000008413	\$513,401	
			\$410,720	
			\$25,670	
			\$77,011	Local
08	21-CT-075	RICHMOND INTERAGENCY FY21 Community Transportation Admin.		
		Administrative costs related to rural community transportation services Application Number: 1000008560	\$208,931	Total
			\$167,144	Federal
			\$10,446	State
			\$31,341	Local

09	21-CT-026	DAVIDSON COUNTY FY21 Community Transportation Admin. Administrative costs related to rural community transportation services	\$348,974	Total
		Application Number: 1000008346	\$279,179	
			\$17,448	
			\$52,347	
			ψ02,041	Local
09	21-CT-037	ROWAN COUNTY FY21 Community Transportation Admin.		
		Administrative costs related to rural community transportation services Application Number: 1000008171	\$241,940	Total
		••	\$193,552	Federal
			\$12,097	State
			\$36,291	Local
10	21-CT-011	ANSON COUNTY		
		FY21 Community Transportation Admin.  Administrative costs related to rural community transportation services	\$156,215	Total
		Application Number: 1000008617	\$124,972	
			\$7,810	
			\$23,433	
			Ψ20, 100	20001
10	21-CT-038	STANLY COUNTY FY21 Community Transportation Admin.		
		Administrative costs related to rural community transportation services Application Number: 1000008128	\$240,633	Total
			\$192,506	Federal
			\$12,031	State
			\$36,096	Local
10	21-CT-042	CABARRUS COUNTY		
		FY21 Community Transportation Admin.  Administrative costs related to rural community transportation services	\$150,553	Total
		Application Number: 1000008165	\$120,442	Federal
			\$7,527	
			\$22,584	Local
40	04 OT 000	LINION COLINITY		
10	21-CT-089	UNION COUNTY FY21 Community Transportation Admin.		
		Administrative costs related to rural community transportation services Application Number: 1000008258	\$231,556	Total
			\$185,244	Federal
			\$11,577	State
			\$34,735	Local
11	21-CT-006	WILKES TRANSPORTATION AUTHORITY		
		FY21 Community Transportation Admin.  Administrative costs related to rural community transportation services	\$297,513	Total
		Application Number: 1000008628	\$238,010	Federal
			\$14,875	State
			\$44,628	Local

11	21-CT-007	APPALCART FY21 Community Transportation Operating		
		Operating costs related to rural community transportation services Application Number: 1000008363	\$938,502	
			\$469,251	
			,	State
			\$469,251	Local
11	21-CT-007	APPALCART FY21 Community Transportation Admin.		
		Administrative costs related to rural community transportation services Application Number: 1000008382	\$468,305	Total
		Application Number: 1000000002	\$374,644	Federal
			\$23,415	State
			\$70,246	Local
11	21-CT-014	ASHE COUNTY TRANSPORTATION		
		FY21 Community Transportation Admin.  Administrative costs related to rural community transportation services	\$211,637	Total
		Application Number: 1000008505	\$169,309	
			\$10,581	
			\$31,747	
			ψοι,	2000.
11	21-CT-016	AVERY COUNTY TRANSPORTATION FY21 Community Transportation Admin.		
		Administrative costs related to rural community transportation services Application Number: 1000008425	\$167,095	Total
			\$133,676	Federal
			\$8,354	State
			\$25,065	Local
11	21-CT-031	YADKIN VALLEY ECONOMIC		
		FY21 Community Transportation Admin.  Administrative costs related to rural community transportation services	\$724,041	Total
		Application Number: 1000008201	\$579,232	Federal
			\$36,202	State
			\$108,607	Local
11	21-CT-031	YADKIN VALLEY ECONOMIC		
		FY21 Community Transportation Operating Operating costs related to rural community transportation services	\$168,835	Total
		Application Number: 1000008474	\$84,417	
			, ,	State
			\$84,418	
			ψ <b>3</b> 1, τ 1 <b>0</b>	
11	21-CT-086	ALLEGHANY COUNTY FY21 Community Transportation Admin.		
		Administrative costs related to rural community transportation services Application Number: 1000008589	\$124,076	Total
			\$99,260	Federal
			\$6,203	State
			\$18,613	Local

12	21-CT-008	GASTON COUNTY FY21 Community Transportation Admin. Administrative costs related to rural community transportation services	\$305,525	Total
		Application Number: 1000008445	\$244,420	Federal
			\$15,276	State
			\$45,829	Local
12	21-CT-024	IREDELL COUNTY		
12	21-01-024	FY21 Community Transportation Admin.  Administrative costs related to rural community transportation services	<b>#050.005</b>	Tatal
		Application Number: 1000008167	\$253,005	
			\$202,404	
			\$12,650	
			\$37,951	Local
12	21-CT-045	TRANSPORTATION ADMINISTRATION FY21 Community Transportation Admin.		
		Administrative costs related to rural community transportation services Application Number: 1000008320	\$298,232	Total
			\$238,585	Federal
			\$14,911	State
			\$44,736	Local
12	21-CT-080	WESTERN PIEDMONT REGIONAL		
		FY21 Community Transportation Operating Operating costs related to rural community transportation services	\$399,482	Total
		Application Number: 1000008392	\$199,741	
				State
			\$199,741	Local
40	04 CT 000	WESTERN RIEDMONT RESIGNAL		
12	21-CT-080	WESTERN PIEDMONT REGIONAL FY21 Community Transportation Admin.		
		Administrative costs related to rural community transportation services Application Number: 1000008394	\$430,875	
			\$344,700	
			\$21,543	
			\$64,632	Local
12	21-CT-087	LINCOLN COUNTY FY21 Community Transportation Admin.		
		Administrative costs related to rural community transportation services Application Number: 1000008313	\$247,456	Total
		Application Number: 1000000010	\$197,964	Federal
			\$12,372	State
			\$37,120	Local
13	21-CT-002	BUNCOMBE COUNTY		
		FY21 Community Transportation Admin.  Administrative costs related to rural community transportation services	\$386,826	Total
		Application Number: 1000008632	\$309,460	
			\$19,341	
			\$58,025	
			φυο,020	Lucai

13	21-CT-009	YANCEY COUNTY TRANSPORTATION FY21 Community Transportation Admin.		
		Administrative costs related to rural community transportation services Application Number: 1000008310	\$123,390	Total
			\$98,712	Federal
			\$6,169	State
			\$18,509	Local
13	21-CT-010	MITCHELL COUNTY TRANSPORTATION FY21 Community Transportation Admin.		
		Administrative costs related to rural community transportation services Application Number: 1000008538	\$151,492	Total
			\$121,193	Federal
			\$7,574	State
			\$22,725	Local
13	21-CT-015	MADISON COUNTY TRANSPORTATION		
		FY21 Community Transportation Admin.  Administrative costs related to rural community transportation services	\$127,628	Total
		Application Number: 1000008274	\$102,102	
			\$6,381	
			\$19,145	
40	04.07.000	DUTUEDECED COUNTY	, ,	
13	21-CT-068	RUTHERFORD COUNTY FY21 Community Transportation Admin.		
		Administrative costs related to rural community transportation services Application Number: 1000008637	\$278,376	Total
			\$222,700	Federal
			\$13,918	State
			\$41,758	Local
13	21-CT-099	COUNTY OF MCDOWELL		
		FY21 Community Transportation Admin.  Administrative costs related to rural community transportation services	\$168,869	Total
		Application Number: 1000008629	\$135,095	Federal
			\$8,443	State
			\$25,331	Local
14	21-CT-019	CHEROKEE COUNTY		
- •	2. 0. 0.0	FY21 Community Transportation Admin. Administrative costs related to rural community transportation services	¢160.270	Total
		Application Number: 1000008251	\$169,378	
			\$135,502	
			\$8,468	
			\$25,408	Locai
14	21-CT-020	CLAY COUNTY FY21 Community Transportation Admin.		
		Administrative costs related to rural community transportation services Application Number: 1000008106	\$136,378	Total
			\$109,102	Federal
			\$6,818	State
			\$20,458	Local

14	21-CT-022	WESTERN CAROLINA COMMUNITY FY21 Community Transportation Admin. Administrative costs related to rural community transportation services	¢160 200	Total
		Application Number: 1000008372	\$169,309	
			\$135,447	
			\$8,465	
			\$25,397	Locai
14	21-CT-027	MACON COUNTY FY21 Community Transportation Admin.		
		Administrative costs related to rural community transportation services Application Number: 1000008285	\$199,522	Total
		, pp. 104 104 104 104 104 104 104 104 104 104	\$159,617	Federal
			\$9,976	State
			\$29,929	Local
14	21-CT-032	SWAIN COUNTY FOCAL POINT		
		FY21 Community Transportation Admin.  Administrative costs related to rural community transportation services	\$99,601	Total
		Application Number: 1000008626	\$79,680	
			. ,	
			\$4,980	
			\$14,941	Local
14	21-CT-033	POLK COUNTY TRANSPORTATION FY21 Community Transportation Admin.		
		Administrative costs related to rural community transportation services Application Number: 1000008624	\$170,520	Total
		7, pp. 10000000 1	\$136,416	Federal
			\$8,526	State
			\$25,578	Local
14	21-CT-057	TRANSYLVANIA COUNTY		
		FY21 Community Transportation Admin.  Administrative costs related to rural community transportation services	\$158,881	Total
		Application Number: 1000008587	\$127,104	
			\$7,944	
			\$23,833	Lucai
14	21-CT-060	JACKSON COUNTY TRANSIT FY21 Community Transportation Admin.		
		Administrative costs related to rural community transportation services Application Number: 1000008466	\$188,859	Total
			\$151,087	Federal
			\$9,442	State
			\$28,330	Local
14	21-CT-070	MOUNTAIN PROJECTS, INC.		
		FY21 Community Transportation Admin.  Administrative costs related to rural community transportation services.	\$179,220	Total
		Application Number: 1000008172	\$143,376	
			\$8,961	_
			\$26,883	
			φ∠0,003	LUUAI

14 21-CT-079 GRAHAM COUNTY

FY21 Community Transportation Admin.

Administrative costs related to rural community transportation services
Application Number: 1000008580

\$94,502 Federal

\$118,128 Total

\$5,906 State

\$17,720 Local

### Item I – I - Total Projects 77 (Total Federal and State Funds) \$20,053,133

No of Projects	Program ID	Federal Amount	State Amount	Local Amount	<b>Total Amount</b>
5	P2021_5311_OPERATING	\$947,124	\$0	\$947,125	\$1,894,249
72	P2021_5311_ADMIN	\$14,300,434	\$1,134,551	\$2,723,899	\$18,158,884

### **Rail Program**

Town/County Division	Project Description	Estimated Cost
Statewide 43413	The Rail Division requests Board approval for additional funding, up to \$1,016,224 needed to support the operation of the "Carolinian" (Trains 79 & 80) between Charlotte and Washington, D.C. Funding will be used to cover all associated costs including fuel, host railroad payments, and estimated capital cost for Amtrak-owned passenger train equipment through the remaining federal fiscal year 2019, ending September 30, 2019. The requested funding will be applied to the FFY 2019 NCDOT-Amtrak agreement to adjust for changes in revenue due to reduction in trains from severe weather events and extensive track maintenance projects by Class 1 Railroads.	\$1,016,224

#### **Division of Bicycle and Pedestrian Transportation**

# Town/County Division

### **Project Description**

Estimated Cost

There will be no items presented for approval at the February 6, 2020, Board of Transportation meeting.

### **Aviation Program**

Division Airport County	Project Description
Division 3 Duplin County Airport Duplin County	Industrial Airpark Construction (amendment) (36244.20.13.3) This request is for design costs and additional estimated construction costs based on final design. [PR# 3260]
Division 1 Martin County Airport Martin County	AWOS Clearing and Site Preparation (amendment) (36237.33.16.2) This request is for additional state funds from the safety enhancement program to match federal funds based on bid costs. This project will install necessary utilities, complete grading, and install an access road for the installation of a new weather station. [PR# 2153]
Division 3 Odell Williamson Municipal Airport Brunswick County	ALP Update and Exhibit A (amendment) (36237.60.13.1) This request is for additional state funds from the safety enhancement program to match federal funds based on final negotiated costs. This project will update the Airport Layout Plan (ALP) establishing the airports immediate, short, and long-term plans.  [PR# 4230]

### ITEM I - 4 SUMMARY - 3 PROJECTS - (TOTAL STATE COST) \$2,127,571

<sup>\*</sup>Project selection and approval for award. Costs are estimated. Only eligible costs within the project scope of work will be reimbursed.

# NCDOT February 2020 Board of Transportation Agenda Approval of Strategic Transportation Investments Funds

Town/ County Division PROJ. CATEGORY	Project Description	Estimated Cost
Northampton Co. Div. 1 R-2582A STATEWIDE/ DIVISION	WBS 34472.1.4 US 158 from I-95 / NC 46 in Roanoke Rapids to SR 1312 (St. John Church Road) in Northampton County. \$3,831,437.00 has previously been approved for preliminary engineering. \$152,648.76 of additional BUILD NC BOND funds is requested. This project has previously been identified as a Trust Fund Intrastate System project.	\$152,648.76
Perquimans Co. Div. 1 R-5740 DIVISION	WBS 50198.1.1 SR 1329 (Woodville Road) from SR 1331 (Red Bank Road) to SR 1300 (New Hope Road). \$742,182.00 has previously been approved for preliminary engineering. \$61,300.95 of Division Strategic Transportation Investments funds will be replaced with BUILD NC BOND funds. \$59,790.10 of additional BUILD NC BOND funds is requested.	\$59,790.10
Craven Co. Div. 2 R-4463A REGIONAL	WBS 35601.1.R2 NC 43 Connector from US 17 to south of US 70. \$1,388,772.00 has previously been approved for preliminary engineering. \$446,494.93 of Regional Strategic Transportation Investments funds will be replaced with <b>BUILD NC BOND</b> funds.	\$0.00
Craven Co. Div. 2 R-5777B REGIONAL	WBS 44648.1.3 US 70 at West Thurman Road / East Thurman Road. \$1,000,000.00 has previously been approved for preliminary engineering. \$26,920.68 of Regional Strategic Transportation Investments funds will be replaced with <b>BUILD NC BOND</b> funds.	\$0.00
Greene Co. Div. 2 R-5812 DIVISION	WBS 46981.1.1 US 13 Bypass from NC 58 (Kingold Boulevard) to NC 91. \$1,555,257.00 has previously been approved for preliminary engineering. \$164,761.21 of Division Strategic Transportation Investments funds will be replaced with <b>BUILD NC BOND</b> funds.	\$0.00

Town/ County Division PROJ. CATEGORY	Project Description	Estimated Cost
Pitt Co. Div. 2 U-5917 DIVISION	WBS 44679.1.1 SR 1704 (Fourteenth Street) from Red Banks Road to SR 1708 (Firetower Road). \$1,990,439.00 has previously been approved for preliminary engineering. \$274,944.59 of Division Strategic Transportation Investments funds will be replaced with <b>BUILD NC BOND</b> funds.	\$0.00
Onslow Co. Div. 3 AV-5806 REGIONAL	WBS 46899.1.1 Albert J. Ellis Airport (OAJ). Extend runway 23 and Taxiway A 900 feet. Initial funds are requested for preliminary engineering.	\$315,000.00
Onslow Co. Div. 3 U-5719 STATEWIDE	WBS 50117.1.2 US 258 (Richlands Highway) at SR 1219 (Blue Creek Road) / SR 1396 (Ridge Road). \$575,000.00 has previously been approved for preliminary engineering. Funds need to be decreased (\$56,091.72). Project has gone to construction. WBS will be closed.	-\$56,091.72
Sampson Co. Div. 3 R-2303E STATEWIDE/ DIVISION	WBS 34416.1.S1 NC 24 from US 421 - 701 / SR 1296 (Sunset Avenue) to SR 1935 (Cecil Odie Road). \$3,137,599.00 has previously been approved for preliminary engineering. \$577,062.91 of Statewide/Division Strategic Transportation Investments funds will be replaced with <b>BUILD NC BOND</b> funds. \$278,653.58 of additional <b>BUILD NC BOND</b> funds are requested.	\$278,653.58
Wayne Co. Div. 4 U-2714 REGIONAL	WBS 38979.1.2 US 117 from US 70 Bypass to SR 1306 (Fedelon Trail) in Goldsboro. \$1,690,291.00 has previously been approved for preliminary engineering. \$101,499.52 of additional <b>BUILD NC BOND</b> funds are requested.	\$101,499.52

Town/ County Division PROJ. CATEGORY	Project Description	Estimated Cost
Wayne Co. Div. 4 U-3609B REGIONAL	WBS 39026.1.2 US 13 (Berkeley Boulevard) from SR 1003 (New Hope Road) to SR 1572 (Saulston Road). \$2,000,000.00 has previously been approved for preliminary engineering. \$234,006.14 of Regional Strategic Transportation Investments funds will be replaced with BUILD NC BOND funds.	\$0.00
Johnston/ Wake Cos. Divs. 4/5 R-2828 STATEWIDE	WBS 35516.2.TA1 Southern Wake Freeway (Future NC 540) from US 401 to I-40. \$10,000,000.00 has previously been approved for full right of way and utilities. Funds need to be decreased (\$10,000,0000.00) due to North Carolina Turnpike Authority repaying North Carolina Department of Transportation for temporary loans. WBS will be closed.	-\$10,000,000.00
Johnston/ Wake Cos. Divs. 4/5 R-2828 STATEWIDE	WBS 35516.3.TA0 Southern Wake Freeway (Future NC 540) from US 401 to I-40. \$25,000,000.00 has previously been approved for early activities pursuant to the May 3, 2018 Board of Transportation Resolution for Complete I-540 advance funding. Funds need to be decreased (\$25,000,0000.00) due to North Carolina Turnpike Authority repaying North Carolina Department of Transportation for temporary loans. WBS will be closed.	-\$25,000,000.00
Durham Co. Div. 5 U-5745 REGIONAL	WBS 50166.1.1 NC 751 (Hope Valley Road) at SR 1183 (University Drive) intersection in Durham. \$840,780.00 has previously been approved for preliminary engineering. \$383,768.56 of Regional <b>BUILD NC BOND</b> funds will be replaced with Strategic Transportation Investments funds.	\$0.00
Wake Co. Div. 5 R-2721A STATEWIDE	WBS 37673.3.TA2 NC 540 from NC 55 Bypass to east of SR 1152 (Holly Springs Road). \$6,318,697.00 has previously been approved for construction. Funds need to be decreased (\$5,000,000.00) due to North Carolina Turnpike Authority repaying North Carolina Department of Transportation for temporary loans. WBS will be closed.	-\$5,000,000.00

Town/ County Division PROJ. CATEGORY	Project Description	Estimated Cost
Wake Co. Div. 5 R-2721A STATEWIDE	WBS 37673.2.TA1 NC 540 from NC 55 Bypass to east of SR 1152 (Holly Springs Road). \$20,000,000.00 has previously been approved for full right of way and utilities. Funds need to be decreased (\$20,000,000.00) due to North Carolina Turnpike Authority repaying North Carolina Department of Transportation for temporary loans. WBS will be closed.	-\$20,000,000.00
Wake Co. Div. 5 R-2721B STATEWIDE	WBS 37673.3.TA3 NC 540 from east of SR 1152 (Holly Springs Road) to east of US 401. \$10,903,821.00 has previously been approved for early activities pursuant to the May 3, 2018 Board of Transportation Resolution for Complete 540 advance funding. Funds need to be decreased (\$10,000,000.00) due to North Carolina Turnpike Authority repaying North Carolina Department of Transportation for temporary loans. WBS will be closed.	-\$10,000,000.00
Wake Co. Div. 5 R-2721B STATEWIDE	WBS 37673.2.TA2 NC 540 from east of SR 1152 (Holly Springs Road) to east of US 401. \$30,000,000.00 has previously been approved for full right of way and utilities. Funds need to be decreased (\$30,000,000.00) due to North Carolina Turnpike Authority repaying North Carolina Department of Transportation for temporary loans. WBS will be closed.	-\$30,000,000.00
Wake Co. Div. 5 U-5302 REGIONAL	WBS 48000.1.1 US 401 from south of SR 1006 (Old Stage Road) to south of SR 2538 (Mechanical Boulevard) in Garner. \$1,145,000.00 has previously been approved for preliminary engineering. \$54,641.14 of Regional Strategic Transportation Investments funds will be replaced with BUILD NC BOND funds. \$258,681.55 of additional BUILD NC BOND funds are requested.	\$258,681.55
Wake Co. Div. 5 U-5747 REGIONAL	WBS 50167.1.1 NC 54 at SR 1635 (McCrimmon Parkway) in Morrisville. \$1,800,000.00 has previously been approved for preliminary engineering. \$128,000.00 of Regional Strategic Transportation Investments funds will be replaced with <b>BUILD NC BOND</b> funds. \$532,071.68 of additional <b>BUILD NC BOND</b> funds are requested.	\$532,071.68

Town/ County Division PROJ. CATEGORY	Project Description	Estimated Cost
Wake Co. Div. 5 U-5748 REGIONAL	WBS 50168.1.1 US 401 at SR 2044 (Ligon Mill Road) / SR 2224 (Mitchell Mill Road) intersection in Raleigh. \$1,300,000.00 has previously been approved for preliminary engineering. \$617,277.72 of Regional Strategic Transportation Investments funds will be replaced with <b>BUILD NC BOND</b> funds. \$196,902.45 of additional <b>BUILD NC BOND</b> funds are requested.	\$196,902.45
Wake Co. Div. 5 U-5750 REGIONAL	WBS 50170.1.1 NC 54 from NC 540 to Perimeter Park Drive in Morrisville. \$1,850,000.00 has previously been approved for preliminary engineering. \$162,741.88 of Regional Strategic Transportation Investments funds will be replaced with <b>BUILD NC BOND</b> funds.	\$0.00
Wake Co. Div. 5 U-5827 DIVISION	WBS 44400.1.1 SR 1632 (Louis Stephens Drive) from Poplar Pike Lane in Morrisville to SR 2153 (Little Drive) in Research Triangle Park. \$939,525.00 has previously been approved for preliminary engineering. \$26,778.63 of Division Strategic Transportation Investments funds will be replaced with BUILD NC BOND funds. \$27,047.10 of additional BUILD NC BOND funds are requested.	\$27,047.10
Robeson Co. Div. 6 R-5754 DIVISION	WBS 46414.1.1 NC 20 from NC 71 to I-95; intersection improvements. \$300,000.00 has previously been approved for preliminary engineering. Funds need to be decreased (\$37,465.34). Project has gone to construction. WBS will be closed.	-\$37,465.34
Guilford Co. Div. 7 R-4707 REGIONAL	WBS 36599.1.5 US 29 / SR 4771 (Reedy Fork Parkway) at US 29 / SR 4771 (Reedy Fork Parkway) interchange in Greensboro. \$3,035,000.00 has previously been approved for preliminary engineering. \$358,894.52 of Regional Strategic Transportation Investments funds will be replaced with BUILD NC BOND funds. \$84,069.50 of additional BUILD NC BOND funds are requested.	\$84,069.50

Town/ County Division PROJ. CATEGORY	Project Description	Estimated Cost
Guilford Co. Div. 7 U-2581BA DIVISION	WBS 34840.1.4 US 70 from SR 3045 (Mount Hope Church Road) to SR 3175 (Birch Creek Road). \$1,046,512.00 has previously been approved for preliminary engineering. \$191,446.86 of Regional Strategic Transportation Investments funds will be replaced with BUILD NC BOND funds. \$172,015.36 of additional BUILD NC BOND funds are requested.	\$172,015.36
Guilford Co. Div. 7 U-5896 DIVISION	WBS 44674.1.2 US 29 / US 70 / Business 85 at SR 1009 (South Main Street) in High Point. \$1,049,894.00 has previously been approved for preliminary engineering. \$150,000.00 of Division Strategic Transportation Investments funds will be replaced with BUILD NC BOND funds. \$460,230.07 of additional BUILD NC BOND funds are requested.	\$460,230.07
Montgomery Co. Div. 8 R-2527 STATEWIDE/ REGIONAL	WBS 35572.1.1 NC 24 - 27 from NC 73 to the Troy Bypass. \$5,472,912.00 has previously been approved for preliminary engineering. \$200,000.00 of Statewide/Regional Strategic Transportation Investments funds will be replaced with BUILD NC BOND funds. \$588,954.21 of additional BUILD NC BOND funds are requested. This project has previously been identified as a Trust Fund Intrastate System project.	\$588,954.21
Moore Co. Div. 8 AV-5855 DIVISION	WBS 47208.1.1 Moore County Airport (SOP), construct hangar taxiways and internal airfield service road. \$300,000.00 has previously been approved for preliminary engineering. Additional funds are requested.	\$5,000.00
Randolph Co. Div. 8 U-5308 DIVISION	WBS 47028.1.2 SR 1547 (Finch Farm Road) from south of SR 3106 (Kennedy Road) to I-85. \$1,800,000.00 has previously been approved for preliminary engineering. \$322,906.11 of Division Strategic Transportation Investments funds will be replaced with BUILD NC BOND funds. \$300,611.89 of additional BUILD NC BOND funds are requested.	\$300,611.89

Town/ County Division PROJ. CATEGORY	Project Description	Estimated Cost
Richmond Co. Div. 8 R-3421A REGIONAL	WBS 34542.2.7 US 220 Bypass from US 74 Bypass west of Rockingham at SR 1109 (Zion Church Road) Interchange to south of SR 1140 (Old Charlotte Highway). This is a <b>BUILD NC BOND</b> project with a principal amount of \$1,000,000.00. Bond repayment requires \$85,800.00 of State Highway Trust funds in SFY 20 through SFY 34. This project also has \$2,780,000.00 in additional State Highway Trust funds in SFY 20.	\$4,067,000.00
Forsyth Co. Div. 9 U-2729 DIVISION	WBS 34853.1.2 SR 1672 (Hanes Mill Road) from Museum Drive to SR 4000 (University Parkway). \$1,000,000.00 has previously been approved for preliminary engineering. \$135,037.56 of Division STI funds will be replaced with <b>BUILD NC BOND</b> funds.	\$0.00
Cabarrus/ Mecklenburg Cos. Div. 10 U-6032 DIVISION	WBS 46965.1.1 SR 2467 (Mallard Creek Road) / SR 1445 (Derita Road) from I-485 to Concord Mills Boulevard (SR 2894). \$1,107,367.00 has previously been approved for preliminary engineering. \$6,145.18 of Division Strategic Transportation Investments funds will be replaced with BUILD NC BOND funds. \$161,005.97 of additional BUILD NC BOND funds is requested.	\$161,005.97
Mecklenburg Co. Div. 10 I-5838 STATEWIDE	WBS 53044.1.1 I-85, rehabilitate bridges 203 (I-85 Northbound) and 204 (I-85 Southbound) over Seaboard Coastline Railroad. \$10,000.00 has previously been approved for preliminary engineering. Additional funds are requested.	\$80,000.00
Mecklenburg Co. Div. 10 U-4713A DIVISION	WBS 39077.1.2 SR 3440 (McKee Road Extension) from SR 3448 (Pleasant Plains Road) to SR 1009 (John Street). \$700,670.00 has previously been approved for preliminary engineering. \$21,348.85 of Division Strategic Transportation Investments funds will be replaced with BUILD NC BOND funds. \$187,817.89 of additional BUILD NC BOND funds is requested.	\$187,817.89

Town/ County Division PROJ. CATEGORY	Project Description	Estimated Cost
Mecklenburg Co. Div. 10 U-5108 DIVISION	WBS 42370.1.1 Northcross Drive Extension extend SR 2316 (Northcross Drive) from just north of NC 73 (Sam Furr Road) in Huntersville to SR 2147 (Westmoreland Road) in Cornelius. \$1,470,000.00 has previously been approved for preliminary engineering. Additional funds are requested.	\$960,000.00
Mecklenburg Co. Div. 10 U-5765 REGIONAL	WBS 50178.1.1 NC 73 (Sam Furr Road) from SR 5544 (West Catawba Avenue) to SR 2316 (Northcross Avenue). \$510,000.00 has previously been approved for preliminary engineering. Additional funds are requested.	\$750,000.00
Mecklenburg Co. Div. 10 U-5873 BONUS ALLOCATION	WBS 46425.1.1 Intersection of NC 115 and Potts Street. \$900,000.00 has previously been approved for preliminary engineering. Additional funds are requested. <b>This is a Bonus Allocation project.</b>	\$100,000.00
Mecklenburg Co. Div. 10 U-5873 BONUS ALLOCATION	WBS 46425.2.1 Intersection of NC 115 and Potts Street. \$1,000,000.00 has previously been approved for full right of way and utilities. Additional funds are requested. <b>This is a Bonus Allocation project.</b>	\$1,700,000.00
Mecklenburg Co. Div. 10 U-5906 BONUS ALLOCATION	WBS 46451.1.1 Intersection improvements. SR 2195 (Torrence Chapel Road) and SR 5544 (West Catawba Avenue) in Cornelius. \$1,001,257.00 has previously been approved for preliminary engineering. Additional funds are requested. This is a Bonus Allocation project.	\$849,000.00

Town/ County Division PROJ. CATEGORY	Project Description	Estimated Cost
Mecklenburg Co. Div. 10 U-5906 BONUS ALLOCATION	WBS 46451.2.1 Intersection improvements. SR 2195 (Torrence Chapel Road) and SR 5544 (West Catawba Avenue) in Cornelius. \$2,000,000.00 has previously been approved for full right of way and utilities. Additional funds are requested. This is a Bonus Allocation project.	\$1,153,000.00
Stanly Co. Div. 10 R-2530B REGIONAL	WBS 34446.1.6 NC 24 - 27 from Bird Road in Albemarle to west of the Pee Dee River. \$5,779,425.00 has previously been approved for preliminary engineering. \$185,000.00 of Regional Strategic Transportation Investments funds will be replaced with <b>BUILD NC BOND</b> funds. \$130,921.07 of additional <b>BUILD NC BOND</b> funds is requested. This project has previously been identified as a Trust Funds Intrastate System project.	\$130,921.07
Wilkes Co. Div. 11 R-5759 DIVISION	WBS 44691.1.1  NC 115 from US 421 to 2nd Street. \$1,000,000.00 has previously been approved for preliminary engineering. \$268,687.19 of Division Strategic Transportation Investments funds will be replaced with BUILD NC BOND funds. \$56,341.84 of additional BUILD NC BOND funds is requested.	\$56,341.84
Gaston Co. Div. 12 U-2523B REGIONAL	WBS 34819.2.3 NC 279 (New Hope Road) from north of SR 2275 (Robinson - Clemmer Road) to west of NC 275 in Dallas. Initial funds are requested for advanced acquisition of Specific Parcel 900 (Property of Lawrence Walt).	\$111,946.00
Iredell Co. Div. 12 R-5100A DIVISION	WBS 41890.1.2 SR 1109 (Williamson Road) from I-77 to SR 1100 (Brawley School Road). \$500,000.00 has previously been approved for preliminary engineering. \$211,670.89 of Division Strategic Transportation Investments funds will be replaced with <b>BUILD NC BOND</b> funds.	\$0.00

Town/ County Division PROJ. CATEGORY	Project Description	Estimated Cost
Iredell Co. Div. 12 U-5799 REGIONAL	WBS 44371.1.1 US 21 from SR 1933 to Fort Dobbs Road. \$1,485,052.00 has previously been approved for preliminary engineering. \$141,100.00 of Regional Strategic Transportation Investments funds will be replaced with BUILD NC BOND funds. \$271,621.33 of additional BUILD NC BOND funds is requested.	\$271,621.33
Iredell Co. Div. 12 U-6153 DIVISION/ BONUS ALLOCATION	WBS 48384.1.1 SR 1363 (Bethlehem Road) adjacent to Statesville Regional Airport. \$10,000.00 has previously been approved for preliminary engineering. Additional funds are requested. <b>This is a Bonus Allocation project.</b>	\$452,000.00
McDowell Co. Div. 13 U-5818 DIVISION	WBS 44390.1.1 SR 1001 (Sugar Hill Road) from I-40 westbound ramps to 0.3 mile west of I-40 eastbound ramps. \$1,190,716.00 has previously been approved for preliminary engineering. \$37,471.69 of Division Strategic Transportation Investments funds will be replaced with BUILD NC BOND funds. \$15,026.98 of additional BUILD NC BOND funds is requested.	\$15,026.98
Rutherford Co. Div. 13 U-5833 DIVISION	WBS 50225.1.1 SR 2241 (Oak Street) from SR 2159 (Pine Ridge Road) to US 74. \$1,392,668.00 has previously been approved for preliminary engineering. \$642,915.57 of Division <b>BUILD NC BOND</b> funds will be replaced with Strategic Transportation Investments funds.	\$0.00
Cherokee Co. Div. 14 R-5735 DIVISION	WBS 50193.1.1 US 19 / US 74 / US 64 / US 129 from the end of 4-lane divided section to US 19 Business (Hiwassee Street). \$4,178,393.00 has previously been approved for preliminary engineering. \$62,874.68 of Division STI funds will be replaced with <b>BUILD NC BOND</b> funds.	\$0.00

Town/ County Division PROJ. CATEGORY	Project Description	Estimated Cost
Clay Co. Div. 14 R-5742 DIVISION	WBS 46325.1.D1 NC 175 from Georgia State Line to US 64, upgrade roadway. \$1,948,893.00 has previously been approved for preliminary engineering. \$10,901.04 of Division Strategic Transportation Investments funds will be replaced with <b>BUILD NC BOND</b> funds.	\$0.00
Haywood Co. Div. 14 U-5839 DIVISION	WBS 50230.1.1 US 276 (Russ Avenue) from US 23/74 to US 23 Business (Main Street). \$2,743,401.00 has previously been approved for preliminary engineering. \$579,428.59 of Division Strategic Transportation Investments funds will be replaced with <b>BUILD NC BOND</b> funds.	\$0.00
Henderson Co. Div. 14 U-5840 DIVISION	WBS 50231.1.D1 SR 1547 (Old Airport Road) from US 25 to Mills Gap Road. \$2,321,736.00 has previously been approved for preliminary engineering. \$1,101,000.95 of Division <b>BUILD NC BOND</b> funds will be replace with Strategic Transportation Investments funds.	\$0.00
Macon Co. Div. 14 R-5734B REGIONAL	WBS 50192.1.2 US 23 / US 441 from SR 1652 (Wide Horizon Drive) / SR 1152 (Belden Circle) to SR 1649 (Prentiss Bridge Road). \$975,000.00 has previously been approved for preliminary engineering. \$141,710.85 of Regional Strategic Transportation Investments funds will be replaced with <b>BUILD NC BOND</b> funds.	\$0.00
Statewide M-0392 STATEWIDE/ REGIONAL/ DIVISION	WBS 40290.1.2 Hydraulics and preliminary engineering for miscellaneous projects. \$2,639,436.00 has previously been approved for preliminary engineering. Additional funds are requested using 40% Statewide (\$40,000.00) / 30% Regional (\$30,000.00) / 30% Division (\$30,000.00) Tier funding.	\$100,000.00

Town/ County Division PROJ. CATEGORY	Project Descriptio	on	Estimated Cost
Statewide Div. 19 M-0534 STATEWIDE/ REGIONAL/ DIVISION	WBS 48496.1.1 FEMA & NFIP compliance and floo has previously been approved fo Additional funds are requested (\$800,000.00) / 30% Regional (\$60 (\$600,000.00) Tier funding.	r preliminary engineering. using 40% Statewide	\$2,000,000.00
Wayne Co. Div. 4 AV-5740 DIVISION	WBS 46334.1.1 Wayne Executive Jetport, (GWW), Land has previously been approved for Additional funds are requested.		\$21,000.00
STATEWIDE S	TRATEGIC TRANSPORTATION	8 PROJECTS	-\$99,976,091.72
REGIONAL ST	RATEGIC TRANSPORTATION S	17 PROJECTS	\$6,819,713.10
DIVISION STR	ATEGIC TRANSPORTATION	22 PROJECTS	\$2,388,421.86
	CATION STRATEGIC TION INVESTMENTS	4 PROJECTS	\$3,802,000.00
	IVISION STRATEGIC TION INVESTMENTS	2 PROJECTS	\$431,302.34
	EGIONAL STRATEGIC TION INVESTMENTS	1 PROJECT	\$588,954.21
	EGIONAL/DIVISION STRATEGIC TION INVESTMENTS	2 PROJECTS	\$2,100,000.00
	IUS ALLOCATION STRATEGIC TION INVESTMENTS	1 PROJECT	\$452,000.00
STRATEGIC T	RANSPORTATION INVESTMENTS	57 PROJECTS	-\$83,393,700.21

ITEM K SUMMARY -Strategic Transportation 57 PROJECT(S) -\$83,393,700.21

Investments

**TOTAL:** 57 PROJECT(S) -\$83,393,700.00

#### NCDOT February 2020 Board of Transportation Agenda Approval of Funds for Specific Spot Safety Improvement Projects and for Specific Spot Mobility Projects

According to Executive Order No. 2 and G.S. 143B-350(g) the Board is requested to concur with staff recommendations and delegate authority to the Secretary to approve Funds for Specific Spot Safety and Spot Mobility Improvement Projects

Town/ County Division PROJ. CATEGORY	Project Description	Estimated Cost
Robeson Co. Div. 6 SS-6006H	WBS 49087.3.1 US 301 at SR 1723 (Parkton Tobermory Road). Initial Spot Safety construction funds are needed for All-Way Stop installation. File 06-17-49185-1C	\$47,000.00
Robeson Co. Div. 6 SS-6006H	WBS 49087.2.1 US 301 at SR 1723 (Parkton Tobermory Road). Initial Spot Safety right of way and utilities funds are needed for All-Way Stop installation. File 06-17-49185-1R	\$2,000.00
Robeson Co. Div. 6 SS-6006H	WBS 49087.1.1 US 301 at SR 1723 (Parkton Tobermory Road). Initial Spot Safety preliminary engineering funds are needed for All-Way Stop installation. File 06-17-49185-1P	\$1,000.00
Union Co. Div. 10 SS-4910DG	WBS 48162.2.1 SR 1344 (Matthews Weddington Road) at SR 1362 (Chestnut Lane) near Stallings. \$20,000.00 in Spot Safety right of way and utility funds has previously been approved for roundabout installation. This project is being set up as a 20% companion match to allocated STBG-DA funds for the location. Additional funds are needed due to right of way and utility cost increases. Re-open ROW WBS, increase funds, transfer \$35,000 from SS-4910DG (WBS 48162.2.1) to U-6091 (WBS 47885.2.1) to cover the 20% state match needed, and then re-close 48162.2.1 File 10-17-207-3	\$35,000.00

#### NCDOT February 2020 Board of Transportation Agenda Approval of Funds for Specific Spot Safety Improvement Projects and for Specific Spot Mobility Projects

According to Executive Order No. 2 and G.S. 143B-350(g) the Board is requested to concur with staff recommendations and delegate authority to the Secretary to approve Funds for Specific Spot Safety and Spot Mobility Improvement Projects

Town/	Project	Estimated Cost
County	Description	
Division		
PROJ.		
CATEGORY		-\$63,000.00

Union Co. WBS 48162.3.1

Div. 10 SR 1344 (Matthews Weddington Road) at SR 1362

SS-4910DG (Chestnut Lane) near Stallings. \$179,000.00 in Spot Safety

construction funds has previously been approved for roundabout installation. This project is being set up as a 20% companion match to allocated STBG-DA funds for the location. Funds need to be reduced due to construction cost decreases

File 10-17-207-4

ITEM L SUMMARY 5 PROJECTS \$22,000.00

### **Division 1**

#### Interstate

Town/ County/PROJ CATEGORY	Project Description	Estimated Cost	
Northampton/ Halifax Co. I-5839 STATEWIDE	53045.3.3, Federal No. 0095075 I-95 from Milemarker 172 (Chockoyotte Creek) to Milemarker 182 (Virginia State Line). Funds are needed for construction to install strip seal bridge joints.	\$2,100,000.00 \$1,680,000.00 \$420,000.00	Fed.

### Division 4

### **Rail Program**

Town/ County/PROJ CATEGORY	Project Description	Estimated Cost	
Edgecombe Co. Y-5500DD DIVISION	45533.1.17, Federal No. 0431033 Rail crossing closure at CSX Crossing #629 778T and Pitt Street in Rocky Mount. Funds are needed for preliminary engineering.	\$2,000.00 \$2,000.00	

#### **Division 5**

### **Congestion Mitigation**

Town/ County/PROJ CATEGORY	Project Description	Estimated Cost
Wake Co. C-5604OC EXEMPT	43714.3.7, CMAQ-0520(058) Walnut Creek Greenway Extension from the existing greenway at SR 1348 (Trailwood Drive) to North Carolina State University Centennial Campus in Raleigh. Funds are needed for construction to install a greenway.	\$853,598.00 Cost \$571,910.00 Fed. \$281,688.00 Local
Wake Co. C-5604OC EXEMPT	43714.2.7, CMAQ-0520(058) Walnut Creek Greenway Extension from the existing greenway at SR 1348 (Trailwood Drive) to North Carolina State University Centennial Campus in Raleigh. \$9,080.00 has previously been approved for right of way and utilities. Additional funds are needed as requested.	\$73,713.00 Cost \$49,387.00 Fed. \$24,326.00 Local
Wake Co. C-5604OF EXEMPT	43714.1.17, CMAQ-0520(123) Blue Ridge Road Bicycle and Pedestrian Improvements including a pedestrian bridge over Wade Avenue. Funds are needed for preliminary engineering.	\$10,000.00 Cost \$7,800.00 Fed. \$2,200.00 Local
	Safety	
Wake Co. W-5705H DIVISION	44851.2.9, HSIP-2509(002) SR 2509 (Mial Plantation Road) at SR 2506 (Major Slade Road) and at SR 2233 (Smithfield Road) in Marks Creek. Funds are needed for full right of way and utilities.	\$145,000.00 Cost \$130,500.00 Fed. \$14,500.00 State

### Division 7

### **Bicycle and Pedestrian**

Town/ Project County/PROJ Description CATEGORY		Estimated Cost
Guilford Co.	41823.3.20, STPDA-0708(043)	\$2,618,968.00 Cost
EL-5101DM	Holts Chapel Road and Lowdermilk Street Sidewalk Project in	\$2,095,174.00 Fed.
DIVISION	Greensboro. \$3,500,000.00 has previously been approved for construction. Additional funds are needed as requested.	\$523,794.00 Local

### Division 9

### Urban

Town/ County/PROJ CATEGORY	Project Description	Estimated Cost
Forsyth Co. U-5617 DIVISION	47082.1.1, STBGDA-1173(005) Williams Road Widening and Improvements along SR 1173 (Williams Road) from the roundabout just east of US 421 to west of the roundabout at SR 1001 (Shallowford Road), and improvements at the roundabouts just west and east of Bridge #187 over US 421. \$170,280.00 has previously been approved for preliminary engineering. Additional funds are needed as requested.	\$104,819.00 Cost \$83,855.00 Fed. \$20,964.00 Local
	Bridge	
Forsyth Co. B-5004 DIVISION	41107.3.F1, BRSTP-0918(076) Replace Bridge #86 over Salem Creek and Bridge #87 over Brushy Fork Creek on Reynolds Park Road in Winston-Salem. \$3,875,000.00 has previously been approved for construction. Additional funds are needed as requested to complete the bridge replacements.	\$70,000.00 Cost \$56,000.00 Fed. \$14,000.00 Local
	Bicycle and Pedestrian	
Davie Co. EB-5958 DIVISION	48434.1.1, STBGDA-0158(079) Blue Heron Trail from Twins Way (near the US 158 intersection) west to the pedestrian tunnel under I-40 in Bermuda Run. Funds are needed for preliminary engineering.	\$5,000.00 Cost \$4,000.00 Fed. \$1,000.00 Local

#### **Division 10**

### **Congestion Mitigation**

Town/ County/PROJ CATEGORY	Project Description	Estimated Cost
Mecklenburg Co. C-5541 EXEMPT	51011.3.1, CMS-1003(132) Sidewalks and pedestrian improvements along Providence Road from Provence Village Lane to East Barden Road in Charlotte. \$500,000.00 has previously been approved for construction. Additional funds are needed as requested to install sidewalks.	\$71,429.00 Cost \$50,000.00 Fed. \$21,429.00 Local
	Safety	
Stanly Co. W-5710AB DIVISION	44856.2.28, HSIP-1542(012) SR 1542 (Ridge Street) and SR 1524 (Carter Acre Road) near Albemarle. Funds are needed for full right of way and utilities.	\$75,000.00 Cost \$67,500.00 Fed. \$7,500.00 State

#### **Division 13**

#### **Interstate**

Town/ County/PROJ CATEGORY	Project Description	Estimated Cost
Buncombe Co. I-6063 STATEWIDE	48755.3.GV1, Federal No. 0040097 I-40 from Milemarker 50 to Milemarker 55 in Buncombe County. Funds are needed for construction based on the estimate from the 12-Month Tentative Letting List published December 12, 2019. This is a <b>GARVEE BOND</b> project with a principal amount of \$5,000,000.00. Repayment of the bond requires \$429,000.00 of Federal Funds in FY20 through FY34 and <b>cashflowed State Match funds</b> of \$833,333.00 in FY20 and \$833,334.00 in FY21. This project also includes National Highway Performance Program (NHPP) funds of \$6,533,033.00 in FY20 and \$6,533,034.00 in FY21 with <b>cashflowed State Match funds</b> of \$1,633,300.00 in both FY20 and FY21.	\$24,434,334.00 Cost \$19,501,067.00 Fed. \$4,933,267.00 State

#### **Statewide**

#### **Planning and Research**

Town/ County/PROJ CATEGORY	Project Description	Estimated Cost
Statewide NO ID EXEMPT	44100.20.8, Federal No. 0SPR292 NCDOT Research Project to evaluate the effects of Safety Vest Color on visual attention in simulated construction work zones. \$100,000.00 has previously been approved for research and development. Reduce funds as requested by the Research and Development Unit. This project will be funded under the FY 2020 Research Program 44100.20.6.	-\$100,000.00 Cost -\$60,000.00 Fed. -\$40,000.00 State
Statewide NO ID EXEMPT	44100.20.7, Federal No. 0SPR293 NCDOT Research Project to evaluate the Economic Impact of Superstreets. \$184,925.00 has previously been approved for research and development. Reduce funds as requested by the Research and Development Unit. This project will be funded under the FY 2020 Research Program 44100.20.6.	-\$184,925.00 Cost -\$147,940.00 Fed. -\$36,985.00 State

ITEM M SUMMARY - 15 PROJECT(S) - (TOTAL FEDERAL AND STATE) \$29,389,535.00

# HIGHWAY PROGRAM STIP ADDITIONS

DIVISION 2
------------

* B-4484 CRAVEN PROJ.CATEGORY DIVISION	SR 1470, BRIDGE 138 AND BRIDGE 139 OVER THE NEUSE RIVER ON SR 1470.  PROJECT ADDED TO UTILIZE BUILD NC BONDS.	BUILD NC CONST	FY 2021 - FY 2023 - FY 2024 - FY 2025 - FY 2026 - FY 2027 - FY 2029 - FY 2030 - FY 2031 - FY 2021 - FY 2021 - FY 2022 - FY 2021 - FY 2023 - FY 2024 - FY 2025 - FY 2026 - FY 2027 - FY 2028 - FY 2028 - FY 2027 - FY 2028 - FY 2029 - FY 2030 - FY 2031 - FY 2032 - FY 2031 - FY 2032 -	\$112,000 \$112,000 \$112,000 \$112,000 \$112,000 \$112,000 \$112,000 \$112,000 \$112,000 \$112,000 \$112,000 \$112,000 \$336,000 \$858,000	
		CONSTRUCTION	POST YR- FY 2020 - FY 2021 -	\$1,716,000 \$3,350,000 \$3,350,000 \$21,250,000	(T) (T) (T)
* B-5301 PITT PROJ.CATEGORY REGIONAL	NC 33, BRIDGE 87 OVER THE NORFOLK SOUTHERN RAILROAD ON NC 33.  PROJECT ADDED TO UTILIZE BUILD NC BONDS.	BUILD NC CONST	FY 2020 - FY 2021 - FY 2022 - FY 2023 - FY 2024 - FY 2025 - FY 2026 - FY 2027 - FY 2029 - FY 2030 - FY 2031 - FY 2032 - POST YR- FY 2020 - FY 2021 -	\$386,000 \$386,000 \$386,000 \$386,000 \$386,000 \$386,000 \$386,000 \$386,000 \$386,000 \$386,000 \$386,000 \$386,000 \$386,000 \$386,000 \$386,000 \$386,000 \$386,000 \$386,000 \$386,000 \$386,000	(T) (T) (T) (T) (T) (T) (T) (T) (T) (T)

### HIGHWAY PROGRAM STIP ADDITIONS

D۱۷	'ISI	ION	<b> </b> 2
-----	------	-----	------------

* B-5302 BEAUFORT PROJ.CATEGORY REGIONAL	US 17 BUS, BRIDGE 3 OVER THE NORFOLK SOUTHERN RAILROAD ON US 17 BUS.; RESERVATION OF BRIDGE NO. 25 ON US 17 BUS. OVER PAMLICO RIVER (COMB W/15BPR.42).  **PROJECT ADDED TO UTILIZE BUILD NC BONDS.**	BUILD NC CONST  CONSTRUCTION	FY 2020 - FY 2021 - FY 2022 - FY 2023 - FY 2025 - FY 2026 - FY 2027 - FY 2029 - FY 2030 - FY 2031 - FY 2032 - POST YR- FY 2020 - FY 2021 -	\$257,000 \$257,000 \$257,000 \$257,000 \$257,000 \$257,000 \$257,000 \$257,000 \$257,000 \$257,000 \$257,000 \$257,000 \$257,000 \$1,750,000	(T) (T) (T) (T) (T) (T) (T) (T) (T) (T)
DIVISION 3 * B-5534 DUPLIN PROJ.CATEGORY REGIONAL	NC 111, BRIDGE 82 OVER BURNT COAT CREEK ON NC 111.  PROJECT ADDED TO UTILIZE BUILD NC BONDS.	ENGINEERING	FY 2021 - FY 2022 - FY 2023 - FY 2024 - FY 2025 - FY 2026 - FY 2027 - FY 2028 - FY 2030 - FY 2031 - FY 2032 -	\$34,000 \$34,000 \$34,000 \$34,000 \$34,000 \$34,000 \$34,000 \$34,000 \$34,000 \$34,000	
		BUILD NC CONST	POST YR- FY 2021 - FY 2022 - FY 2023 - FY 2024 - FY 2025 - FY 2026 - FY 2027 - FY 2028 - FY 2029 - FY 2030 - FY 2031 - FY 2032 - POST YR-	\$172,000 \$172,000 \$172,000 \$172,000 \$172,000 \$172,000 \$172,000 \$172,000 \$172,000 \$172,000 \$172,000 \$172,000 \$172,000 \$172,000	(T) (T) (T) (T) (T) (T) (T)
		CONSTRUCTION	FY 2021 - FY 2022	\$800,000 \$800,000 \$4,690,000	(T) (T)

# HIGHWAY PROGRAM STIP ADDITIONS

* B-5639 DUPLIN PROJ.CATEGORY REGIONAL	NC 111, BRIDGE 36 OVER MAXWELL CREEK ON NC 11.  PROJECT ADDED TO UTILIZE BUILD NC BONDS.	RIGHT-OF-WAY BUILD NC CONST	FY 2021 - FY 2022 - FY 2023 - FY 2024 - FY 2025 - FY 2026 - FY 2027 - FY 2030 - FY 2031 - FY 2032 - POST YR- FY 2022 - FY 2023 - FY 2024 - FY 2024 - FY 2025 - FY 2026 - FY 2027 - FY 2028 - FY 2029 - FY 2030 - FY 2031 - FY 2032 - POST YR-	\$17,000 \$17,000 \$17,000 \$17,000 \$17,000 \$17,000 \$17,000 \$17,000 \$17,000 \$17,000 \$17,000 \$17,000 \$172,000	$\begin{array}{c} (\top) \\ (\top) \\$
		CONSTRUCTION	POST YR- FY 2021 - FY 2022	\$516,000 \$675,000 \$675,000 \$4,241,000	(T) (T)

# HIGHWAY PROGRAM STIP ADDITIONS

* B-5662	NC 561, BRIDGE 93 OVER CONOCONNARA SWAMP ON	ENGINEERING	FY 2021 -	\$26,000	(T)
HALIFAX	NC 561 (COMB WITH BR-0113 & BR-0116).		FY 2022 -	\$26,000	(T)
PROJ.CATEGORY	PROJECT ADDED TO UTILIZE BUILD NC BONDS.		FY 2023 -	\$26,000	(T)
REGIONAL			FY 2024 -	\$26,000	(T)
			FY 2025 -	\$26,000	(T)
			FY 2026 -	\$26,000	(T)
			FY 2027 -	\$26,000	(T)
			FY 2028 -	\$26,000	(T)
			FY 2029 -	\$26,000	(T)
			FY 2030 -	\$26,000	(T)
			FY 2031 -	\$26,000	(T)
			FY 2032 -	\$26,000	(T)
			POST YR-	\$78,000	(T)
		BUILD NC CONST	FY 2020 -	\$172,000	(T)
			FY 2021 -	\$172,000	(T)
			FY 2022 -	\$172,000	(T)
			FY 2023 -	\$172,000	(T)
			FY 2024 -	\$172,000	(T)
			FY 2025 -	\$172,000	(T)
			FY 2026 -	\$172,000	(T)
			FY 2027 -	\$172,000	(T)
			FY 2028 -	\$172,000	(T)
			FY 2029 -	\$172,000	(T)
			FY 2030 -	\$172,000	(T)
			FY 2031 -	\$172,000	(T)
			FY 2032 -	\$172,000	(T)
			POST YR-	\$344,000	(T)
		CONSTRUCTION	FY 2020 -	\$725,000	(T)
			FY 2021	\$725,000	(T)
				\$4,420,000	

# HIGHWAY PROGRAM STIP ADDITIONS

#### **DIVISION 4**

* B-5666	US 117, REPLACE BRIDGE 47 OVER SEABOARD COAST	ENGINEERING	FY 2021 -	\$17,000 (T)
WILSON	LINE RAILROAD ON US 117.		FY 2022 -	\$17,000 (T)
PROJ.CATEGORY	PROJECT ADDED TO UTILIZE BUILD NC BONDS.		FY 2023 -	\$17,000 (T)
REGIONAL	<u> </u>		FY 2024 -	\$17,000 (T)
			FY 2025 -	\$17,000 (T)
			FY 2026 -	\$17,000 (T)
			FY 2027 -	\$17,000 (T)
			FY 2028 -	\$17,000 (T)
			FY 2029 -	\$17,000 (T)
			FY 2030 -	\$17,000 (T)
			FY 2031 -	\$17,000 (T)
			FY 2032 -	\$17,000 (T)
			POST YR-	\$51,000 (T)
		BUILD NC CONST	FY 2021 -	\$172,000 (T)
			FY 2022 -	\$172,000 (T)
			FY 2023 -	\$172,000 (T)
			FY 2024 -	\$172,000 (T)
			FY 2025 -	\$172,000 (T)
			FY 2026 -	\$172,000 (T)
			FY 2027 -	\$172,000 (T)
			FY 2028 -	\$172,000 (T)
			FY 2029 -	\$172,000 (T)
			FY 2030 -	\$172,000 (T)
			FY 2031 -	\$172,000 (T)
			FY 2032 -	\$172,000 (T)
			POST YR-	\$516,000 (T)
		CONSTRUCTION	FY 2021 -	\$775,000 (T)
			FY 2022	\$775,000 (T)

\$4,385,000

# HIGHWAY PROGRAM STIP ADDITIONS

* B-5671 EDGECOMBE PROJ.CATEGORY REGIONAL	NC 97, BRIDGE 87 OVER SWIFT CREEK ON NC 97.  PROJECT ADDED TO UTILIZE BUILD NC BONDS.	BUILD NC CONST  CONSTRUCTION	FY 2021 - FY 2022 - FY 2023 - FY 2024 - FY 2025 - FY 2026 - FY 2027 - FY 2030 - FY 2031 - FY 2032 - POST YR- FY 2022 - FY 2023 - FY 2025 - FY 2026 - FY 2026 - FY 2027 - FY 2026 - FY 2027 - FY 2027 - FY 2028 - FY 2027 - FY 2028 - FY 2027 - FY 2030 - FY 2031 - FY 2032 - POST YR- FY 2031 -	\$17,000 \$17,000 \$17,000 \$17,000 \$17,000 \$17,000 \$17,000 \$17,000 \$17,000 \$17,000 \$17,000 \$17,000 \$51,000 \$86,00	
		CONSTRUCTION	FY 2020 - FY 2021	\$725,000 \$725,000 \$2,995,000	(T) (T)

# HIGHWAY PROGRAM STIP ADDITIONS

* BR-0036 NASH <b>PROJ.CATEGORY</b> REGIONAL	NC 33, BRIDGE 630041 ON NC 33 OVER I-95.  PROJECT ADDED TO UTILIZE BUILD NC BONDS.	ENGINEERING	FY 2021 - FY 2022 - FY 2023 - FY 2024 - FY 2025 - FY 2026 - FY 2027 - FY 2028 - FY 2029 - FY 2030 - FY 2031 - FY 2032 - POST YR-	\$26,000 \$26,000 \$26,000 \$26,000 \$26,000 \$26,000 \$26,000 \$26,000 \$26,000 \$26,000 \$26,000 \$78,000	(T) (T) (T) (T) (T) (T) (T) (T) (T) (T)
		BUILD NC CONST	FY 2020 - FY 2021 - FY 2022 - FY 2023 - FY 2024 - FY 2025 - FY 2026 - FY 2027 - FY 2028 - FY 2029 - FY 2030 - FY 2031 - FY 2032 - POST YR-	\$300,000 \$300,000 \$300,000 \$300,000 \$300,000 \$300,000 \$300,000 \$300,000 \$300,000 \$300,000 \$300,000 \$300,000	
		CONSTRUCTION	FY 2020 - FY 2021	\$1,100,000 \$1,100,000 \$7,090,000	(T) (T)

# HIGHWAY PROGRAM STIP ADDITIONS

* BR-0039 NASH PROJ.CATEGORY DIVISION	SR 1510, BRIDGE 224 ON SR 1510 OVER I-95.  PROJECT ADDED TO UTILIZE BUILD NC BONDS.	BUILD NC CONST	FY 2021 - FY 2022 - FY 2023 - FY 2024 - FY 2025 - FY 2026 - FY 2027 - FY 2028 - FY 2030 - FY 2031 - FY 2032 - POST YR- FY 2022 - FY 2023 - FY 2024 - FY 2025 - FY 2026 - FY 2027 - FY 2028 - FY 2027 - FY 2028 - FY 2028 - FY 2029 - FY 2030 - FY 2031 - FY 2032 -	\$26,000 \$26,000 \$26,000 \$26,000 \$26,000 \$26,000 \$26,000 \$26,000 \$26,000 \$26,000 \$300,000 \$300,000 \$300,000 \$300,000 \$300,000 \$300,000 \$300,000 \$300,000 \$300,000 \$300,000 \$300,000 \$300,000 \$300,000 \$300,000 \$300,000 \$300,000	
		CONSTRUCTION	POST YR- FY 2020 - FY 2021	\$600,000 \$962,000 \$963,000 \$6,815,000	(T) (T) (T)

# HIGHWAY PROGRAM STIP ADDITIONS

* BR-0014 CUMBERLAND PROJ.CATEGORY REGIONAL	NC 242, BRIDGE 250025 OVER BEAVER DAM CREEK ON NC 242.  PROJECT ADDED TO UTILIZE BUILD NC BONDS.	BUILD NC CONST	FY 2021 - FY 2022 - FY 2023 - FY 2024 - FY 2025 - FY 2026 - FY 2027 - FY 2028 - FY 2030 - FY 2031 - FY 2032 - POST YR- FY 2020 - FY 2021 - FY 2022 - FY 2023 - FY 2025 - FY 2026 - FY 2027 - FY 2027 - FY 2028 - FY 2029 - FY 2030 - FY 2031 -	\$17,000 (T) \$172,000 (T)	
		CONSTRUCTION		\$172,000 (T \$172,000 (T \$172,000 (T \$344,000 (T \$700,000 (T \$700,000 (T)	Γ) Γ) Γ)

# HIGHWAY PROGRAM STIP ADDITIONS

D۱۷	'ISI	ON	<b>1</b> 7
-----	------	----	------------

* BR-0042 ROCKINGHAM PROJ.CATEGORY DIVISION	SR 2600 (MIZPAH CHURCH ROAD), REPLACE BRIDGE 780116 OVER US 29.  **PROJECT ADDED TO UTILIZE BUILD NC BONDS.**  **P	ENGINEERING  BUILD NC CONST  CONSTRUCTION	FY 2021 - FY 2022 - FY 2023 - FY 2024 - FY 2025 - FY 2026 - FY 2027 - FY 2029 - POST YR- FY 2020 - FY 2021 - FY 2023 - FY 2024 - FY 2025 - FY 2026 - FY 2026 - FY 2027 - FY 2027 - FY 2028 - FY 2028 - FY 2029 - POST YR- FY 2029 -	\$40,000 \$40,000 \$40,000 \$40,000 \$40,000 \$40,000 \$40,000 \$40,000 \$352,000 \$352,000 \$352,000 \$352,000 \$352,000 \$352,000 \$352,000 \$352,000 \$352,000 \$352,000 \$352,000 \$352,000 \$352,000 \$352,000 \$352,000 \$352,000 \$352,000 \$352,000 \$352,000	(T) (T) (T) (T) (T) (T) (T) (T) (T) (T)
* BR-0044 ROCKINGHAM PROJ.CATEGORY REGIONAL	NC 14 / NC 87, REPLACE BRIDGE 780168 OVER SMITH RIVER.  PROJECT ADDED TO UTILIZE BUILD NC BONDS.	ENGINEERING  BUILD NC CONST  CONSTRUCTION	FY 2021 - FY 2022 - FY 2023 - FY 2024 - FY 2025 - FY 2026 - FY 2027 - FY 2029 - POST YR- FY 2020 - FY 2021 - FY 2025 - FY 2025 - FY 2026 - FY 2026 - FY 2026 - FY 2027 - FY 2026 - FY 2027 - FY 2028 - FY 2028 - FY 2029 - POST YR- FY 2020 - FY 2021 FY 2021 FY 2021 -	\$47,000 \$47,000 \$47,000 \$47,000 \$47,000 \$47,000 \$47,000 \$47,000 \$47,000 \$626,000 \$627,000 \$627,000 \$628,000 \$628,000 \$628,000 \$628,000 \$628,000 \$628,000 \$628,000 \$628,000 \$628,000 \$628,000 \$628,000 \$628,000	

# HIGHWAY PROGRAM STIP ADDITIONS

STIF ADDITIONS						
* TA-4767 GUILFORD PROJ.CATEGORY	REPLACEMENT PARATRANSIT BUSES  FUNDING ADDED AT THE REQUEST OF THE  GREENSBORO MPO	CAPITAL	FY 2021 - FY 2021 - FY 2022 - FY 2022 - FY 2023 - FY 2023 -	\$93,000 \$529,000 \$93,000 \$529,000 \$93,000 \$529,000 \$1,866,000	(L) (5309) (L) (5309) (L) (5309)	
* TG-4759 GUILFORD <b>PROJ.CATEGORY</b>	, PREVENTIVE MAINTENANCE <u>FUNDING ADDED AT THE REQUEST OF THE</u> <u>GREENSBORO MPO</u>	CAPITAL	FY 2020 - FY 2020 - FY 2021 - FY 2021 - FY 2022 - FY 2022 - FY 2023 - FY 2023 -	\$2,546,000 \$637,000 \$2,546,000 \$637,000 \$2,546,000 \$2,546,000 \$637,000 \$12,732,000	(5307) (L) (5307) (L) (5307) (L) (5307) (L)	
* BR-0035 MOORE PROJ.CATEGORY REGIONAL	NC 22, REPLACE BRIDGE 62 OVER NICKS CREEK.IN CARTHAGE.  PROJECT ADDED TO UTILIZE BUILD NC BONDS.	ENGINEERING  BUILD NC CONST	FY 2021 - FY 2022 - FY 2023 - FY 2024 - FY 2026 - FY 2027 - FY 2029 - POST YR- FY 2021 - FY 2022 - FY 2023 - FY 2024 - FY 2025 - FY 2026 - FY 2027 - FY 2026 - FY 2027 - FY 2028 - FY 2027 - FY 2028 - FY 2029 - POST YR-	\$31,000 \$31,000 \$31,000 \$31,000 \$31,000 \$31,000 \$31,000 \$31,000 \$103,000 \$103,000 \$103,000 \$103,000 \$103,000 \$103,000 \$103,000 \$103,000 \$103,000 \$103,000 \$103,000 \$103,000 \$103,000 \$103,000		

CONSTRUCTION FY 2021 - \$1,200,000 (T)

\$3,212,000

# HIGHWAY PROGRAM STIP ADDITIONS

* BR-0047	SR 1105 (MEADOWBROOK DRIVE), REPLACE BRIDGE	ENGINEERING	FY 2021 -	\$45,000	(T)
STOKES	840010 OVER US 52 IN KING.		FY 2022 -	\$45,000	(T)
PROJ.CATEGORY	PROJECT ADDED TO UTILIZE BUILD NC BONDS.		FY 2023 -	\$45,000	(T)
DIVISION			FY 2024 -	\$45,000	(T)
			FY 2025 -	\$45,000	(T)
			FY 2026 -	\$45,000	(T)
			FY 2027 -	\$45,000	(T)
			FY 2028 -	\$45,000	(T)
			FY 2029 -	\$45,000	(T)
			POST YR-	\$271,000	(T)
		BUILD NC CONST	FY 2020 -	\$275,000	(T)
			FY 2021 -	\$275,000	(T)
			FY 2022 -	\$275,000	(T)
			FY 2023 -	\$275,000	(T)
			FY 2024 -	\$275,000	(T)
			FY 2025 -	\$275,000	(T)
			FY 2026 -	\$275,000	(T)
			FY 2027 -	\$275,000	(T)
			FY 2028 -	\$275,000	(T)
			FY 2029 -	\$275,000	(T)
			POST YR-	\$1,373,000	(T)
		CONSTRUCTION	FY 2020	\$3,200,000	(T)
				\$7,999,000	

# HIGHWAY PROGRAM STIP ADDITIONS

* B-5810	NC 24 NC 27, BRIDGE 22 OVER ROCKY RIVER ON NC 24	ENGINEERING	FY 2021 -	\$52,000	(T)
CABARRUS	AND NC 27		FY 2022 -	\$52,000	(T)
PROJ.CATEGORY	PROJECT ADDED TO UTILIZE BUILD NC BONDS		FY 2023 -	\$52,000	(T)
REGIONAL			FY 2024 -	\$52,000	(T)
			FY 2025 -	\$52,000	(T)
			FY 2026 -	\$52,000	(T)
			FY 2027 -	\$52,000	(T)
			FY 2028 -	\$52,000	(T)
			FY 2029 -	\$52,000	(T)
			FY 2030 -	\$52,000	(T)
			FY 2031 -	\$52,000	(T)
			FY 2032 -	\$52,000	(T)
			POST YR-	\$156,000	(T)
		BUILD NC CONST	FY 2021 -	\$343,000	(T)
			FY 2022 -	\$343,000	(T)
			FY 2023 -	\$343,000	(T)
			FY 2024 -	\$343,000	(T)
			FY 2025 -	\$343,000	(T)
			FY 2026 -	\$343,000	(T)
			FY 2027 -	\$343,000	(T)
			FY 2028 -	\$343,000	(T)
			FY 2029 -	\$343,000	(T)
			FY 2030 -	\$343,000	(T)
			FY 2031 -	\$343,000	(T)
			FY 2032 -	\$343,000	(T)
			POST YR-	\$1,029,000	(T)
		CONSTRUCTION	FY 2021 -	\$1,100,000	(T)
			FY 2022	\$1,100,000	(T)
				\$8,125,000	

## HIGHWAY PROGRAM STIP ADDITIONS

* B-5813	NC 73, BRIDGE 132 OVER DUTCH BUFFALO CREEK ON	ENGINEERING	FY 2021 -	\$26,000 (T)
CABARRUS	NC 73		FY 2022 -	\$26,000 (T)
PROJ.CATEGORY	PROJECT ADDED TO UTILIZE BUILD NC BONDS		FY 2023 -	\$26,000 (T)
REGIONAL			FY 2024 -	\$26,000 (T)
			FY 2025 -	\$26,000 (T)
			FY 2026 -	\$26,000 (T)
			FY 2027 -	\$26,000 (T)
			FY 2028 -	\$26,000 (T)
			FY 2029 -	\$26,000 (T)
			FY 2030 -	\$26,000 (T)
			FY 2031 -	\$26,000 (T)
			FY 2032 -	\$26,000 (T)
			POST YR-	\$78,000 (T)
		BUILD NC CONST	FY 2021 -	\$215,000 (T)
			FY 2022 -	\$215,000 (T)
			FY 2023 -	\$215,000 (T)
			FY 2024 -	\$215,000 (T)
			FY 2025 -	\$215,000 (T)
			FY 2026 -	\$215,000 (T)
			FY 2027 -	\$215,000 (T)
			FY 2028 -	\$215,000 (T)
			FY 2029 -	\$215,000 (T)
			FY 2030 -	\$215,000 (T)
			FY 2031 -	\$215,000 (T)
			FY 2032 -	\$215,000 (T)
			POST YR-	\$645,000 (T)
		CONSTRUCTION	FY 2021 -	\$900,000 (T)
			FY 2022	\$900,000 (T)
				\$5,415,000

# HIGHWAY PROGRAM STIP ADDITIONS

### **DIVISION 11**

* BR-0002	NC 194, BRIDGE 040008 ON NC 194 OVER NORTH FORK	ENGINEERING	FY 2021 -	\$42,000	(T)
ASHE	NEW RIVER		FY 2022 -	\$42,000	(T)
PROJ.CATEGORY	PROJECT ADDED TO UTILIZE BUILD NC BONDS		FY 2023 -	\$42,000	(T)
REGIONAL			FY 2024 -	\$42,000	(T)
			FY 2025 -	\$42,000	(T)
			FY 2026 -	\$42,000	(T)
			FY 2027 -	\$42,000	(T)
			FY 2028 -	\$42,000	(T)
			FY 2029 -	\$42,000	(T)
			FY 2030 -	\$42,000	(T)
			FY 2031 -	\$42,000	(T)
			FY 2032 -	\$42,000	(T)
			POST YR-	\$126,000	(T)
		BUILD NC CONST	FY 2020 -	\$257,000	(T)
			FY 2021 -	\$257,000	(T)
			FY 2022 -	\$257,000	(T)
			FY 2023 -	\$257,000	(T)
			FY 2024 -	\$257,000	(T)
			FY 2025 -	\$257,000	(T)
			FY 2026 -	\$257,000	(T)
			FY 2027 -	\$257,000	(T)
			FY 2028 -	\$257,000	(T)
			FY 2029 -	\$257,000	(T)
			FY 2030 -	\$257,000	(T)
			FY 2031 -	\$257,000	(T)
			FY 2032 -	\$257,000	(T)
			POST YR-	\$514,000	(T)
		CONSTRUCTION	FY 2020 -	\$1,250,000	(T)
			FY 2021	\$1,250,000	(T)

\$6,985,000

## HIGHWAY PROGRAM STIP ADDITIONS

ח	W	S	n	N	1	1
_	·		•			

* BR-0048 SURRY PROJ.CATEGORY REGIONAL	NC 268, BRIDGE 850103 ON NC 268 OVER MITCHELL RIVER  PROJECT ADDED TO UTILIZE BUILD NC BONDS	BUILD NC CONST	FY 2021 - FY 2022 - FY 2023 - FY 2024 - FY 2025 - FY 2026 - FY 2027 - FY 2030 - FY 2031 - FY 2032 - POST YR- FY 2022 - FY 2023 - FY 2024 - FY 2025 - FY 2026 - FY 2027 - FY 2027 - FY 2028 - FY 2027 - FY 2030 - FY 2031 - FY 2031 - FY 2032 - POST YR- FY 2032 - POST YR- FY 2031 -	\$32,000 (T) \$172,000 (T)
		CONSTRUCTION		\$516,000 (T) \$725,000 (T)
DIVISION 13				

#### **DIVISION 13**

\* R-5967 SR 1687 (GOAT FARM ROAD), IMPROVE EXISTING SR CONSTRUCTION FY 2020 - \$1,500,000 (APD)
BURKE 1687 (GOAT FARM ROAD) ACCESS ROAD INTO THE \$1,500,000

**PROJ.CATEGORY** PROPOSED INDUSTRIAL PARK.

EXEMPT ADD NEW APPALACHIAN REGIONAL COMMISSION PROJECT

### STIP MODIFICATIONS

#### **DIVISION 1**

I-6028C US 64 (FUTURE I-87), NC 125 TO US 13/17 AND US 64 CONSTRUCTION FY 2021 - \$5,242,000 (NHPIM) MARTIN INTERCHANGE. \$5,242,000

PROJ.CATEGORY <u>TO BALANCE FUNDING, DELAY CONSTRUCTION FROM</u>

STATEWIDE FY 20 TO FY 21.

## HIGHWAY PROGRAM STIP MODIFICATIONS

* B-4863 CARTERET PROJ.CATEGORY DIVISION	SR 1335 (ISLAND ROAD), REPLACE LIFT SPAN ON BRIDGE 150073 AND BRIDGE 150096 OVER THE STRAITS AT HARKERS ISLAND.  PROJECT TO UTILIZE BUILD NC BONDS.	BUILD NC CONST	FY 2021 - FY 2022 - FY 2023 - FY 2026 - FY 2026 - FY 2027 - FY 2028 - FY 2030 - FY 2031 - FY 2032 - POST YR- FY 2020 - FY 2021 - FY 2022 - FY 2025 - FY 2026 - FY 2027 - FY 2026 - FY 2027 - FY 2028 - FY 2028 - FY 2029 - FY 2030 - FY 2031 -	\$257,000 \$257,000 \$257,000 \$257,000 \$257,000 \$257,000 \$257,000 \$257,000 \$257,000 \$257,000 \$257,000 \$257,000 \$1,716,000 \$1,716,000 \$1,716,000 \$1,716,000 \$1,716,000 \$1,716,000 \$1,716,000 \$1,716,000 \$1,716,000 \$1,716,000 \$1,716,000 \$1,716,000 \$1,716,000 \$1,716,000 \$1,716,000 \$1,716,000 \$1,716,000 \$1,716,000 \$1,716,000	
		CONSTRUCTION	FY 2030 - FY 2031 - FY 2032 - POST YR- FY 2020 - FY 2021 - FY 2022 -	\$1,716,000 \$1,716,000 \$3,432,000 \$5,466,000 \$5,467,000	(T) (T) (T) (T) (T) (T)

## HIGHWAY PROGRAM STIP MODIFICATIONS

* R-2513A CRAVEN PROJ.CATEGORY DIVISION	US 17, NC 43 TO SR 1438 (SPRUILL TOWN ROAD).  PROJECT TO UTILIZE BUILD NC BONDS.	BUILD NC ROW	FY 2021 - FY 2022 - FY 2023 - FY 2024 - FY 2025 - FY 2026 - FY 2027 - FY 2030 - FY 2031 - FY 2032 - POST YR- FY 2022 - FY 2023 - FY 2024 - FY 2025 - FY 2026 - FY 2027 - FY 2028 - FY 2028 - FY 2027 - FY 2028 - FY 2027 - FY 2028 - FY 2029 - FY 2030 - FY 2031 - FY 2032 - POST YR-	\$120,000 \$120,000 \$120,000 \$120,000 \$120,000 \$120,000 \$120,000 \$120,000 \$120,000 \$120,000 \$120,000 \$172,000 \$17	
		RIGHT-OF-WAY	FY 2020 - FY 2021 -	\$400,000 \$2,200,000	(T) (T)
		UTILITIES	FY 2020 - FY 2021 -	\$300,000 \$300,000	(T) (T)
		CONSTRUCTION	FY 2024 - FY 2025 - FY 2026 -	\$3,075,000 \$3,075,000 \$3,075,000 \$3,075,000 \$19,880,000	(T) (T) (T) (T)

## **HIGHWAY PROGRAM STIP MODIFICATIONS**

DIVISION 2					
* R-3403B	US 17, SR 1433 (ANTIOCH ROAD) TO NC 43.	ENGINEERING	FY 2021 -	\$197,000	(T)
CRAVEN	PROJECT TO UTILIZE BUILD NC BONDS.		FY 2022 -	\$197,000	(T)
PROJ.CATEGORY	THOSE OF TO OTHER PORCE NO BONDO.		FY 2023 -	\$197,000	(T)
REGIONAL			FY 2024 -	\$197,000	(T)
			FY 2025 -	\$197,000	(T)
			FY 2026 -	\$197,000	(T)
			FY 2027 -	\$197,000	(T)
			FY 2028 -	\$197,000	(T)
			FY 2029 -	\$197,000	(T)
			FY 2030 -	\$197,000	(T)
			FY 2031 -	\$197,000	(T)
			FY 2032 -	\$197,000	(T)
			POST YR-	\$591,000	(T)
		BUILD NC ROW	FY 2020 -	\$386,000	(T)
			FY 2021 -	\$386,000	(T)
			FY 2022 -	\$386,000	(T)
			FY 2023 -	\$386,000	(T)
			FY 2024 -	\$386,000	(T)
			FY 2025 -	\$386,000	(T)
			FY 2026 -	\$386,000	(T)
			FY 2027 -	\$386,000	(T)
			FY 2028 -	\$386,000	(T)
			FY 2029 -	\$386,000	(T)
			FY 2030 -	\$386,000	(T)
			FY 2031 -	\$386,000	(T)
			FY 2032 -	\$386,000	(T)
		DIOLIT OF MAN	POST YR-	\$772,000	(T)
		RIGHT-OF-WAY	FY 2020 -	\$1,150,000	(T)
			FY 2021 -	\$1,150,000	(T)
		UTILITIES	FY 2020 -	\$450,000	(T)
			FY 2021 -	\$450,000	(T)
		BUILD NC CONST	FY 2024 -	\$1,373,000	(T)
			FY 2025 -	\$1,373,000	(T)
			FY 2026 - FY 2027 -	\$1,373,000 \$1,373,000	(T) (T)
			FY 2028 -	\$1,373,000	
			FY 2029 -	\$1,373,000	(T) (T)
			FY 2030 -	\$1,373,000	(T)
			FY 2031 -	\$1,373,000	(T)
			FY 2032 -	\$1,373,000	(T)
			POST YR-	\$8,238,000	(T)
		CONSTRUCTION	FY 2024 -	\$1,585,000	(T)
		CONSTRUCTION	FY 2025 -	\$10,039,000	(T)
			FY 2026 -	\$10,037,000	(T)
			2020	+ 10,007,000	(')

FY 2027 - <u>\$10,038,000</u> (T) \$64,241,000

## HIGHWAY PROGRAM STIP MODIFICATIONS

## **DIVISION 2**

<b>DIVISION 2</b>					
* R-4463A	NC 43 CONNECTOR, US 17 BUSINESS TO SOUTH OF	ENGINEERING	FY 2020 -	\$76,000	(T)
CRAVEN	US17/US 70.		FY 2021 -	\$76,000	(T)
PROJ.CATEGORY	COST INCREASE EXCEEDING \$2 MILLION AND 25%		FY 2022 -	\$76,000	(T)
REGIONAL	THRESHOLDS.		FY 2023 -	\$76,000	(T)
			FY 2024 -	\$76,000	(T)
			FY 2025 -	\$76,000	(T)
			FY 2026 -	\$76,000	(T)
			FY 2027 -	\$76,000	(T)
			FY 2028 -	\$76,000	(T)
			FY 2029 -	\$76,000	(T)
			FY 2030 -	\$76,000	(T)
			FY 2031 -	\$76,000	(T)
			FY 2032 -	\$76,000	(T)
		B B 1.0 B 0.11	POST YR-	\$152,000	(T)
		BUILD NC ROW	FY 2020 -	\$85,000	(T)
			FY 2021 -	\$85,000	(T)
			FY 2022 -	\$85,000	(T)
			FY 2023 -	\$85,000	(T)
			FY 2024 -	\$85,000	(T)
			FY 2025 -	\$85,000	(T)
			FY 2026 -	\$85,000	(T)
			FY 2027 -	\$85,000	(T)
			FY 2028 -	\$85,000	(T)
			FY 2029 - FY 2030 -	\$85,000 \$85,000	(T)
			FY 2030 -	\$85,000	(T)
			FY 2032 -	\$85,000	(T)
			POST YR-	\$170,000	(T) (T)
		BUILD NC CONST	FY 2020 -	\$386,000	(T)
		DOIED NO CONST	FY 2021 -	\$386,000	(T)
			FY 2022 -	\$386,000	(T)
			FY 2023 -	\$386,000	(T)
			FY 2024 -	\$386,000	(T)
			FY 2025 -	\$386,000	(T)
			FY 2026 -	\$386,000	(T)
			FY 2027 -	\$386,000	(T)
			FY 2028 -	\$386,000	(T)
			FY 2029 -	\$386,000	(T)
			FY 2030 -	\$386,000	(T)
			FY 2031 -	\$386,000	(T)
			FY 2032 -	\$386,000	(T)
			POST YR-	\$772,000	(T)
		CONSTRUCTION	FY 2020 -	\$6,666,000	(T)
			FY 2021 -	\$6,667,000	(T)
			FY 2022	\$6,667,000	(T)
				¢20 20E 000	

\$28,205,000

## HIGHWAY PROGRAM STIP MODIFICATIONS

DIVISION 3
------------

EB-5600 SR 1219 (SOUTH 17TH STREET), HOSPITAL PLAZA TO CONSTRUCTION FY 2022 -\$746,000 (BGANY) INDEPENDENCE BOULEVARD. CONSTRUCT MULTI-FY 2022 - \_\_\_ NFW HANOVER \$187,000 (L) USE PATH. \$933,000 PROJ.CATEGORY DIVISION TO BALANCE FUNDING, DELAY CONSTRUCTION FROM FY 20 TO FY 22. \* R-3300B US 17, NC 210 TO US 17 NORTH OF HAMPSTEAD. **ENGINEERING** FY 2021 -\$172,000 (T) PENDER FY 2022 -\$172,000 (T) PROJECT TO UTILIZE BUILD NC BONDS PROJ.CATEGORY FY 2023 -\$172.000 (T) REGIONAL FY 2024 -\$172,000 (T) FY 2025 -\$172,000 (T) FY 2026 -\$172,000 (T) FY 2027 -\$172,000 (T) FY 2028 -\$172,000 (T) \$172,000 (T) FY 2029 -FY 2030 -\$172,000 (T) FY 2031 -\$172,000 (T) FY 2032 -\$172,000 (T) POST YR-\$516,000 (T) BUILD NC CONST FY 2021 -\$3,707,000 (T) \$3,707,000 (T) FY 2022 -FY 2023 -\$3.707.000 (T) FY 2024 -\$3,707,000 (T) FY 2025 -\$3.707.000 (T) FY 2026 -\$3.707.000 (T) FY 2027 -\$3.707.000 (T) FY 2028 -\$3,707,000 (T) FY 2029 -\$3.707.000 (T) FY 2030 -\$3,707,000 (T) FY 2031 -\$3,707,000 (T) FY 2032 -\$3,707,000 (T) POST YR- \$11,121,000 (T) CONSTRUCTION FY 2021 - \$12,800,000 (T)FY 2022 - \$12,800,000 (T) FY 2023 - \$12,800,000 (T) \$96,585,000 \* TA-6700 CAPE FEAR PUBLIC TRANSPORTATION AUTHORITY, CAPITAL FY 2020 -\$150,000 (BGDA) NEW HANOVER ADA FY 2020 - \$30,000 (L) \$180,000 **PROJ.CATEGORY** FUNDING ADDED AT THE REQUEST OF THE WILMINGTON MPO \* TG-6784 CAPE FEAR PUBLIC TRANSPORTATION AUTHORITY, CAPITAL FY 2020 -\$350,000 (BGDA) \$70,000 (L) NFW HANOVER PREVENTIVE MAINTENANCE FY 2020 -PROJ.CATEGORY FUNDING ADDED AT THE REQUEST OF THE \$420,000 **WILMINGTON MPO** 

## HIGHWAY PROGRAM STIP MODIFICATIONS

* U-5724 WAYNE PROJ.CATEGORY REGIONAL	US 13 (BERKELEY BOULEVARD), REALIGNMENT OF SR 1709 (CENTRAL HEIGHTS ROAD) AT BERKELEY BOULEVARD IN GOLDSBORO.  **PROJECT TO UTILIZE BUILD NC BONDS.**  1. **Comparison of the comparison of the	BUILD NC CONST	FY 2021 - FY 2022 - FY 2023 - FY 2026 - FY 2026 - FY 2027 - FY 2028 - FY 2030 - FY 2031 - FY 2032 - POST YR- FY 2021 - FY 2021 - FY 2022 - FY 2023 - FY 2026 - FY 2027 - FY 2026 - FY 2027 - FY 2028 - FY 2029 - FY 2029 - FY 2030 - FY 2031 -	\$180,000 \$180,000 \$180,000 \$180,000 \$180,000 \$180,000 \$180,000 \$180,000 \$180,000 \$180,000 \$180,000 \$515,000	
		CONSTRUCTION		\$515,000 \$515,000 \$1,030,000 \$4,200,000	

## HIGHWAY PROGRAM STIP MODIFICATIONS

* U-5996 NASH PROJ.CATEGORY DIVISION	SR 1603 (OLD CARRIAGE ROAD), GREEN HILLS ROAD TO SR 1770 (EASTERN AVENUE). ADD CENTER TURN LANE AND WIDEN US 64 BRIDGE OVER SR 1603.  **PROJECT TO UTILIZE BUILD NC BONDS.**  1. **Common Street **Common Stre	RIGHT-OF-WAY UTILITIES BUILD NC CONST	FY 2021 - FY 2022 - FY 2023 - FY 2026 - FY 2026 - FY 2028 - FY 2029 - FY 2030 - FY 2031 - FY 2020 - FY 2020 - FY 2021 - FY 2022 - FY 2025 - FY 2026 - FY 2026 - FY 2026 - FY 2027 - FY 2027 - FY 2028 - FY 2028 - FY 2029 - FY 2030 - FY 2031 -	\$120,000 \$120,000 \$120,000 \$120,000 \$120,000 \$120,000 \$120,000 \$120,000 \$120,000 \$120,000 \$120,000 \$120,000 \$1,000,000 \$1,030,000 \$1,030,000 \$1,030,000 \$1,030,000 \$1,030,000 \$1,030,000 \$1,030,000 \$1,030,000 \$1,030,000 \$1,030,000 \$1,030,000 \$1,030,000 \$1,030,000 \$1,030,000 \$1,030,000 \$1,030,000 \$1,030,000	
		CONSTRUCTION		\$1,030,000 \$1,030,000 \$1,030,000 \$3,090,000 \$5,970,000	

## HIGHWAY PROGRAM STIP MODIFICATIONS

#### **DIVISION 4**

DIVISION

* W-5600 JOHNSTON PROJ.CATEGORY REGIONAL	US 70, US 70 BUSINESS TO NEUSE RIVER BRIDGE. CONVERT TO FREEWAY WITH INTERCHANGES AT SR 1501 (SWIFT CREEK ROAD) AND SR 1919 (WILSON'S MILLS ROAD).  PROJECT TO UTILIZE BUILD NC BONDS.	BUILD NC CONST  CONSTRUCTION	FY 2022 - FY 2023 - FY 2024 - FY 2025 - FY 2026 - FY 2027 - FY 2028 - FY 2030 - FY 2031 - FY 2032 - POST YR- FY 2021 - FY 2022 -	\$309,000 \$309,000 \$309,000 \$309,000 \$309,000 \$309,000 \$309,000 \$309,000 \$309,000 \$309,000 \$309,000 \$309,000 \$358,000 \$85	
* U-4727 CHATHAM DURHAM ORANGE PROJ.CATEGORY	VARIOUS, DURHAM-CHAPEL HILL-CARRBORO METROPOLITAN PLANNING ORGANIZATION (DCHCMPO) PLANNING ALLOCATION AND UNIFIED WORK PROGRAM.  ADD PLANNING IN FY 20 AND FY 21 NOT PREVIOUSLY	PLANNING	FY 2020 - FY 2020 - FY 2021 - FY 2021 -	\$1,799,000 \$450,000 \$2,025,000 \$506,000 \$4,780,000	(BGDA) (L) (BGDA) (L)

PROGRAMMED, AT THE REQUEST OF MPO.

## HIGHWAY PROGRAM STIP MODIFICATIONS

#### **DIVISION 5**

PROJ.CATEGORY

U-5826 WAKE PROJ.CATEGORY DIVISION	SR 2000 (FALLS OF NEUSE ROAD), I-540 TO SR 2006 (DURANT ROAD). ADD LANES.  PROJECT TO UTILIZE BUILD NC BONDS FOR PRELIMINARY ENGINEERING.	BUILD NC CONST	FY 2021 - FY 2022 - FY 2023 - FY 2024 - FY 2026 - FY 2027 - FY 2028 - FY 2020 - FY 2021 - FY 2021 - FY 2022 - FY 2023 - FY 2025 - FY 2026 - FY 2027 - FY 2026 - FY 2027 - FY 2028 - FY 2029 - POST YR-	\$117,000 \$117,000 \$117,000 \$117,000 \$117,000 \$117,000 \$117,000 \$117,000 \$117,000 \$257,000 \$257,000 \$257,000 \$257,000 \$257,000 \$257,000 \$257,000 \$257,000 \$257,000 \$257,000 \$257,000 \$257,000 \$257,000 \$257,000 \$257,000 \$257,000 \$257,000 \$257,000 \$257,000	(T) (T) (T) (T) (T) (T) (T) (T)
		CONSTRUCTION	FY 2020	\$3,500,000 \$9,110,000	(T)
* U-6093 WAKE <b>PROJ.CATEGORY</b> DIVISION	SR 2542 (ROCK QUARRY ROAD), OLDE BIRCH ROAD TO SR 2544 (SUNNYBROOK ROAD) IN RALEIGH. WIDEN TO 4-LANE DIVIDED FACILITY.  TO REFLECT CURRENT CITY DELIVERY SCHEDULE, DELAY RIGHT OF WAY AND CONSTRUCTION FROM FY 19 TO FY 20 (18-27 STIP) / ADD RIGHT OF WAY AND CONSTRUCTION IN FY 20 NOT PREVIOUSLY PROGRAMMED (20-29 STIP).	RIGHT-OF-WAY CONSTRUCTION		\$1,324,000 \$567,000 \$7,743,000 \$3,319,000 \$12,953,000	(BGDA) (L) (BGDA) (L)
* W-5705DIV DURHAM FRANKLIN GRANVILLE PERSON VANCE WAKE WARREN	VARIOUS, SAFETY IMPROVEMENTS AT VARIOUS LOCATIONS.  ADD RIGHT-OF-WAY AND CONSTRUCTION IN FY 20 NOT PREVIOUSLY PROGRAMMED AT REQUEST OF DIVISION.	RIGHT-OF-WAY CONSTRUCTION	FY 2020 - FY 2020	\$30,000 \$180,000 \$210,000	(HSIP) (HSIP)

## **HIGHWAY PROGRAM** STIP MODIFICATIONS

#### DIVISION 5

\* W-5705REG VARIOUS, SAFETY IMPROVEMENTS AT VARIOUS DURHAM LOCATIONS.

RIGHT-OF-WAY <u>ADD RIGHT-OF-WAY AND CONS</u>TRUCTION IN FY 20

FY 2020 -

\$30,000 (HSIP)

CONSTRUCTION FY 2020 - \$180,000 (HSIP) \$210,000

FRANKLIN **GRANVILLE** PERSON

NOT PREVIOUSLY PROGRAMMED AT REQUEST OF DIVISION. VANCE WAKE

WARREN **PROJ.CATEGORY** 

REGIONAL

VARIOUS, SAFETY IMPROVEMENTS AT VARIOUS

LOCATIONS.

ADD RIGHT-OF-WAY AND CONSTRUCTION IN FY 20 NOT PREVIOUSLY PROGRAMMED AT REQUEST OF

DIVISION.

**PERSON** VANCE WAKE

\* W-5705SW

DURHAM

FRANKLIN

**GRANVILLE** 

WARREN

**PROJ.CATEGORY** STATEWIDE

RIGHT-OF-WAY FY 2020 -\$40,000 (HSIP) CONSTRUCTION FY 2020 - \$240,000 (HSIP)

\$280,000

## HIGHWAY PROGRAM STIP MODIFICATIONS

* R-5020B COLUMBUS PROJ.CATEGORY DIVISION	US 701 BYPASS, SR 1437 (VIRGIL AVENUE) TO US 74/US 76.  PROJECT TO UTILIZE BUILD NC BONDS.	BUILD NC CONST	FY 2021 - FY 2022 - FY 2023 - FY 2026 - FY 2027 - FY 2028 - FY 2029 - FY 2030 - FY 2031 - FY 2021 - FY 2022 - FY 2023 - FY 2026 - FY 2026 - FY 2027 - FY 2028 - FY 2026 - FY 2027 - FY 2028 - FY 2028 - FY 2029 - FY 2030 - FY 2031 - FY 2031 - FY 2031 - FY 2032 -	\$154,000 \$154,000 \$154,000 \$154,000 \$154,000 \$154,000 \$154,000 \$154,000 \$154,000 \$154,000 \$154,000 \$154,000 \$944,000	
			FY 2030 -	\$944,000	(T)
		CONSTRUCTION	FY 2032 - POST YR- FY 2021 - FY 2022 -	\$944,000 \$2,832,000 \$6,400,000	

## **HIGHWAY PROGRAM STIP MODIFICATIONS**

#### **DIVISION 6**

* U-5797 ROBESON PROJ.CATEGORY DIVISION	SR 1997 (FAYETTEVILLE ROAD), FARRINGTON STREET TO EAST 22ND STREET. WIDEN TO MULTI-LANES.  **PROJECT TO UTILIZE BUILD NC BONDS.**  **PROJECT TO UTILIZE BUILD NC BONDS	BUILD NC ROW  RIGHT-OF-WAY UTILITIES	FY 2021 - FY 2022 - FY 2023 - FY 2024 - FY 2026 - FY 2026 - FY 2027 - FY 2030 - FY 2031 - FY 2032 - POST YR- FY 2022 - FY 2023 - FY 2024 - FY 2025 - FY 2026 - FY 2027 - FY 2026 - FY 2027 - FY 2027 - FY 2028 - FY 2029 - FY 2030 - FY 2031 - FY 2032 - FY 2031 - FY 2031 - FY 2032 - FY 2031 - FY 2032 - FY 2031 - FY 2031 - FY 2032 - FY 2031 -	\$163,000 \$163,000 \$163,000 \$163,000 \$163,000 \$163,000 \$163,000 \$163,000 \$163,000 \$163,000 \$163,000 \$257,000 \$200,000 \$200,000 \$200,000 \$200,000 \$200,000 \$200,000 \$200,000 \$200,000 \$200,000 \$200,000 \$200,000 \$200,000 \$200,000 \$200,000 \$200,000 \$200,000 \$200,000 \$200,000 \$200,000	
			FY 2021 -	\$2,000,000	(T)
		UTILITIES	FY 2020 - FY 2021 -	\$420,000 \$420,000	(T) (T)
		CONSTRUCTION	FY 2024 - FY 2025 -	\$6,600,000 \$6,600,000 \$6,600,000 \$30,940,000	(T) (T) (T)

#### **DIVISION 7**

\* EB-6037C A&Y GREENWAY, SPRING GARDEN STREET TO SOUTH CONSTRUCTION FY 2021 - \$4,400,000 (TAANY) FY 2021 - \$1,100,000 (L) OF ROLLINS ROAD IN GREENSBORO. CONSTRUCT GUILFORD MULTIUSE PATH. PROJ.CATEGORY \$5,500,000 DIVISION

NEW PROJECT BREAK ADDED TO FACILITATE PROCESSING OF MUNICIPAL AGREEMENT AT

REQUEST OF MPO.

## HIGHWAY PROGRAM STIP MODIFICATIONS

 	 		_
	O	NI	7
 W	 	w	•

* TD-5279 GUILFORD <b>PROJ.CATEGORY</b>	GREENSBORO TRANSIT AUTHORITY, RENOVATION OF J. DOUGLAS GAYLON DEPOT FUNDING ADDED AT THE REQUEST OF THE GREENSBORO MPO	CAPITAL	FY 2020 - FY 2020 - FY 2020 -	\$373,000 \$373,000 \$1,489,000 \$2,235,000	(T) (L) (5309)
* TO-4971 GUILFORD <b>PROJ.CATEGORY</b>	GREENSBORO TRANSIT AUTHORITY, OPERATING- FIXED ROUTE  FUNDING ADDED AT THE REQUEST OF THE  GREENSBORO MPO	OPERATIONS		\$1,243,000 \$3,121,000 \$1,243,000 \$3,121,000 \$1,243,000 \$3,121,000 \$1,243,000 \$1,243,000 \$1,243,000	(L)
* TO-5221 GUILFORD PROJ.CATEGORY	GUILFORD COUNTY TRANSPORTATION, OPERATING- RURAL TRANSIT  FUNDING ADDED AT THE REQUEST OF THE  GREENSBORO MPO	OPERATIONS	FY 2020 - FY 2020 - FY 2021 - FY 2021 - FY 2022 - FY 2022 - FY 2023 - FY 2023 -	\$100,000 \$100,000 \$100,000 \$100,000 \$100,000 \$100,000 \$100,000 \$100,000 \$800,000	(5307) (L) (5307) (L) (5307) (L) (5307) (L)
* TP-5101 GUILFORD <b>PROJ.CATEGORY</b>	GREENSBORO TRANSIT AUTHORITY, PLANNING ASSISTANCE-5303  FUNDING ADDED AT THE REQUEST OF THE GREENSBORO MPO	PLANNING	FY 2020 - FY 2020 - FY 2021 - FY 2021 - FY 2022 - FY 2022 - FY 2023 - FY 2023 -	\$141,000 \$18,000 \$141,000 \$18,000 \$141,000 \$18,000 \$18,000 \$636,000	(5303) (L) (5303) (L) (5303) (L) (5303) (L)

# HIGHWAY PROGRAM STIP MODIFICATIONS

### **DIVISION 7**

DIVISION /					
U-6018	NC 62, SR 1154 (KERSEY VALLEY ROAD) TO SR 1162	ENGINEERING	FY 2021 -	\$57,000	(T)
GUILFORD	(WEANT ROAD) IN ARCHDALE. IMPROVE		FY 2022 -	\$57,000	(T)
PROJ.CATEGORY	INTERCHANGE AREA AND REALIGN SR 1154 AND SR		FY 2023 -	\$57,000	(T)
DIVISION	1162 INTERSECTIONS.		FY 2024 -	\$57,000	(T)
	PROJECT TO UTILIZE BUILD NC BONDS FOR		FY 2025 -	\$57,000	(T)
	<u>PRELIMINARY ENGINEERING.</u>		FY 2026 -	\$57,000	(T)
			FY 2027 -	\$57,000	(T)
			FY 2028 -	\$57,000	(T)
			FY 2029 -	\$57,000	(T)
			POST YR-	\$341,000	(T)
		BUILD NC ROW	FY 2020 -	\$129,000	(T)
			FY 2021 -	\$129,000	(T)
			FY 2022 -	\$129,000	(T)
			FY 2023 -	\$129,000	(T)
			FY 2024 -	\$129,000	(T)
			FY 2025 -	\$129,000	(T)
			FY 2026 -	\$129,000	(T)
			FY 2027 -	\$129,000	(T)
			FY 2028 -	\$129,000	(T)
			FY 2029 -	\$129,000	(T)
			POST YR-	\$644,000	(T)
		RIGHT-OF-WAY	FY 2020 -	\$1,700,000	(T)
		UTILITIES	FY 2020 -	\$200,000	(T)
		BUILD NC CONST	FY 2022 -	\$772,000	(T)
			FY 2023 -	\$772,000	(T)
			FY 2024 -	\$772,000	(T)
			FY 2025 -	\$772,000	(T)
			FY 2026 -	\$772,000	(T)
			FY 2027 -	\$772,000	(T)
			FY 2028 -	\$772,000	(T)
			FY 2029 -	\$772,000	(T)
			POST YR-	\$5,404,000	(T)
		CONSTRUCTION	FY 2022	\$1,300,000	(T)
				#17 F/O OOO	

\$17,568,000

## HIGHWAY PROGRAM STIP MODIFICATIONS

#### **DIVISION 8**

* R-5709	NC 211, US 15 / US 501 IN ABERDEEN TO SR 1244	ENGINEERING	FY 2021 -	\$329,000	(T)
HOKE	(WEST PALMER STREET) / SR 1311 (MOCKINGBIRD		FY 2022 -	\$329,000	(T)
MOORE	HILL ROAD) IN RAEFORD. WIDEN TO MULTILANES.		FY 2023 -	\$329,000	(T)
PROJ.CATEGORY	PROJECT TO UTILIZE BUILD NC BONDS. TO ALLOW		FY 2024 -	\$329,000	(T)
REGIONAL	ADDITIONAL TIME FOR PLANNING AND DESIGN DELAY		FY 2025 -	\$329,000	(T)
	RIGHT-OF-WAY FROM FY 20 TO FY 21 AND		FY 2026 -	\$329,000	(T)
	CONSTRUCTION FROM FY 23 TO 24.		FY 2027 -	\$329,000	(T)
			FY 2028 -	\$329,000	(T)
			FY 2029 -	\$329,000	(T)
			POST YR-	\$1,975,000	(T)
		BUILD NC ROW	FY 2021 -	\$1,030,000	(T)
			FY 2022 -	\$1,030,000	(T)
			FY 2023 -	\$1,030,000	(T)
			FY 2024 -	\$1,030,000	(T)
			FY 2025 -	\$1,030,000	(T)
			FY 2026 -	\$1,030,000	(T)
			FY 2027 -	\$1,030,000	(T)
			FY 2028 -	\$1,030,000	(T)
			FY 2029 -	\$1,030,000	(T)
			POST YR-	\$6,178,000	(T)
		RIGHT-OF-WAY	FY 2021 -	\$13,275,000	(T)
			FY 2022 -	\$13,275,000	(T)
				\$13,275,000	(T)
		UTILITIES	FY 2021 -	\$1,659,000	(T)
			FY 2022 -	\$1,658,000	(T)
			FY 2023 -	\$1,659,000	(T)
		CONSTRUCTION	FY 2024 -	\$28,900,000	(T)
				\$28,900,000	(T)
			FY 2026 -	\$28,900,000	(T)
			-	\$28,900,000	(T)

\$180,785,000

## HIGHWAY PROGRAM STIP MODIFICATIONS

*11.5700	CD 1007 (CADTILACE CTDEET) CD 11E0 (FIDE TOWED	ENCINEEDING	EV/ 2021	¢111 000	/T\
* U-5709 LEE	SR 1237 (CARTHAGE STREET), SR 1152 (FIRE TOWER ROAD) TO NC 42 (WICKER STREET) IN SANFORD.	ENGINEERING	FY 2021 - FY 2022 -	\$111,000 \$111,000	(T)
PROJ.CATEGORY	WIDEN ROADWAY.		FY 2023 -	\$111,000	(T)
DIVISION	PROJECT TO UTILIZE BUILD NC BONDS.		FY 2024 -	\$111,000	(T)
DIVISION	FROJECT TO OTILIZE BUILD INC BUINDS.		FY 2025 -	\$111,000	(T)
			FY 2026 -	\$111,000	(T)
			FY 2027 -	\$111,000	(T)
			FY 2028 -	\$111,000	(T)
			FY 2029 -	\$111,000	(T)
			POST YR-	\$666,000	(T)
		BUILD NC ROW	FY 2020 -	\$129,000	(T)
			FY 2021 -	\$129,000	(T)
			FY 2022 -	\$129,000	(T)
			FY 2023 -	\$129,000	(T)
			FY 2024 -	\$129,000	(T)
			FY 2025 -	\$129,000	(T)
			FY 2026 -	\$129,000	(T)
			FY 2027 -	\$129,000	(T)
			FY 2028 -	\$129,000	(T)
			FY 2029 -	\$129,000	(T)
			POST YR-	\$644,000	(T)
		RIGHT-OF-WAY	FY 2020 -	\$1,174,000	(T)
		UTILITIES	FY 2020 -	\$698,000	(T)
		CONSTRUCTION	FY 2024 -	\$3,400,000	(T)
			FY 2025	\$3,400,000	(T)
				\$12,271,000	

## HIGHWAY PROGRAM STIP MODIFICATIONS

### **DIVISION 8**

* U-5743	NC 42, SR 2237 (EAST SALISBURY STREET) TO NORTH	ENGINEERING	FY 2021 -	\$56,000	(T)
RANDOLPH	OF US 64 / NC 49 (DIXIE DRIVE) IN ASHEBORO. WIDEN		FY 2022 -	\$56,000	(T)
PROJ.CATEGORY	TO THREE LANES.		FY 2023 -	\$56,000	(T)
REGIONAL	PROJECT TO UTILIZE BUILD NC BONDS. TO ALLOW		FY 2024 -	\$56,000	(T)
	ADDITIONAL TIME FOR SUBMITTAL OF UTILITY PLANS		FY 2025 -	\$56,000	(T)
	BY CITY, DELAY CONSTRUCTION FROM FY 21 TO FY		FY 2026 -	\$56,000	(T)
			FY 2027 -	\$56,000	(T)
			FY 2028 -	\$56,000	(T)
			FY 2029 -	\$56,000	(T)
			POST YR-	\$334,000	(T)
		BUILD NC ROW	FY 2020 -	\$86,000	(T)
			FY 2021 -	\$86,000	(T)
			FY 2022 -	\$86,000	(T)
			FY 2023 -	\$86,000	(T)
			FY 2024 -	\$86,000	(T)
			FY 2025 -	\$86,000	(T)
			FY 2026 -	\$86,000	(T)
			FY 2027 -	\$86,000	(T)
			FY 2028 -	\$86,000	(T)
			FY 2029 -	\$86,000	(T)
			POST YR-	\$430,000	(T)
		CONSTRUCTION	FY 2022 -	\$3,650,000	(T)
			FY 2023	\$3,650,000	(T)

\$9,428,000

## HIGHWAY PROGRAM STIP MODIFICATIONS

### **DIVISION 8**

* U-5770	I-85, SR 1009 (SOUTH MAIN STREET) IN ARCHDALE.	ENGINEERING	FY 2021 -	\$77,000	(T)
RANDOLPH	INTERCHANGE IMPROVEMENTS.		FY 2022 -	\$77,000	(T)
PROJ.CATEGORY	PROJECT TO UTILIZE BUILD NC BONDS.		FY 2023 -	\$77,000	(T)
REGIONAL			FY 2024 -	\$77,000	(T)
			FY 2025 -	\$77,000	(T)
			FY 2026 -	\$77,000	(T)
			FY 2027 -	\$77,000	(T)
			FY 2028 -	\$77,000	(T)
			FY 2029 -	\$77,000	(T)
			POST YR-	\$464,000	(T)
		BUILD NC ROW	FY 2020 -	\$343,000	(T)
			FY 2021 -	\$343,000	(T)
			FY 2022 -	\$343,000	(T)
			FY 2023 -	\$343,000	(T)
			FY 2024 -	\$343,000	(T)
			FY 2025 -	\$343,000	(T)
			FY 2026 -	\$343,000	(T)
			FY 2027 -	\$343,000	(T)
			FY 2028 -	\$343,000	(T)
			FY 2029 -	\$343,000	(T)
			POST YR-		(T)
		RIGHT-OF-WAY	FY 2020 -	\$6,051,000	(T)
			FY 2021 -	\$6,051,000	(T)
		UTILITIES	FY 2020 -	\$273,000	(T)
			FY 2021 -	\$273,000	(T)
		CONSTRUCTION	FY 2022	\$11,800,000	(T)
				¢20 7E1 000	

\$30,751,000

## HIGHWAY PROGRAM STIP MODIFICATIONS

### **DIVISION 8**

DIVISION 6					
* U-5857	SR 1406 (ROCKFISH ROAD), SR 1418 (LINDSAY ROAD)	ENGINEERING	FY 2021 -	\$80,000	(T)
HOKE	TO SR 1003 (CAMDEN ROAD) NEAR FAYETTEVILLE.		FY 2022 -	\$80,000	(T)
PROJ.CATEGORY	WIDEN TO MULTILANES.		FY 2023 -	\$80,000	(T)
DIVISION	PROJECT TO UTILIZE BUILD NC BONDS. COST		FY 2024 -	\$80,000	(T)
	INCREASE EXCEEDING \$2 MILLION AND 25%		FY 2025 -	\$80,000	(T)
	THRESHOLDS.		FY 2026 -	\$80,000	(T)
			FY 2027 -	\$80,000	(T)
			FY 2028 -	\$80,000	(T)
			FY 2029 -	\$80,000	(T)
			POST YR-	\$428,000	(T)
		BUILD NC ROW	FY 2020 -	\$172,000	(T)
			FY 2021 -	\$172,000	(T)
			FY 2022 -	\$172,000	(T)
			FY 2023 -	\$172,000	(T)
			FY 2024 -	\$172,000	(T)
			FY 2025 -	\$172,000	(T)
			FY 2026 -	\$172,000	(T)
			FY 2027 -	\$172,000	(T)
			FY 2028 -	\$172,000	(T)
			FY 2029 -	\$172,000	(T)
			POST YR-	\$858,000	(T)
		RIGHT-OF-WAY	FY 2020 -	\$5,685,000	(T)
			FY 2021 -	\$5,685,000	(T)
		UTILITIES	FY 2020 -	\$619,000	(T)
		CONSTRUCTION	FY 2022 -	\$12,027,000	(T)
			FY 2023 -	\$12,027,000	(T)
			=	¢20.740.000	

\$39,769,000

## HIGHWAY PROGRAM STIP MODIFICATIONS

### **DIVISION 9**

FORSYTH

TRANSITION

PROJ.CATEGORY

* R-2577A FORSYTH PROJ.CATEGORY REGIONAL	US 158, MULTI-LANES NORTH OF US 421 / I-40 BUSINESS TO SR 1965 (BELEWS CREEK ROAD)  PROJECT TO UTILIZE BUILD NC BONDS. TO ALLOW  ADDITIONAL TIME FOR RIGHT OF WAY, DELAY  CONSTRUCTION FROM FY 22 TO FY 23.	BUILD NC ROW	FY 2021 - FY 2022 - FY 2023 - FY 2024 - FY 2025 - FY 2026 - FY 2027 - FY 2029 - POST YR- FY 2020 - FY 2021 - FY 2022 - FY 2023 - FY 2024 - FY 2026 - FY 2026 - FY 2027 - FY 2027 - FY 2028 -	\$127,000 \$127,000 \$127,000 \$127,000 \$127,000 \$127,000 \$127,000 \$127,000 \$127,000 \$343,000 \$343,000 \$343,000 \$343,000 \$343,000 \$343,000 \$343,000 \$343,000 \$343,000 \$343,000 \$343,000 \$343,000 \$343,000 \$343,000	
		RIGHT-OF-WAY UTILITIES BUILD NC CONST	FY 2024 - FY 2025 - FY 2026 -	\$343,000 \$1,716,000 \$3,800,000 \$469,000 \$858,000 \$858,000 \$858,000	(T) (T) (T) (T) (T) (T) (T)
		CONSTRUCTION	FY 2027 - FY 2028 - FY 2029 - POST YR- FY 2023 - FY 2024 - FY 2025 -	\$858,000 \$858,000 \$858,000 \$6,864,000 \$11,800,000 \$11,800,000 \$59,590,000	(T) (T) (T) (T) (T) (T)
U-2579BA	FUTURE I-74, WINSTON-SALEM NORTHERN BELTWAY,	CONSTRUCTION	FY 2020	\$10,000,000	(NHP)

EASTERN SECTION, US 421 / NC 150 / BUSINESS 40 TO

PROJECT BREAK ADDED FOR SEPARATE LETTING OF

US 158. STREAM RELOCATION.

STREAM RELOCATION COMPONENT.

9541

\$10,000,000

## HIGHWAY PROGRAM STIP MODIFICATIONS

#### **DIVISION 9**

* U-5757	NC 8 (WINSTON ROAD), 9TH STREET TO SR 1408	ENGINEERING	FY 2020 -	\$102,000	(T)
DAVIDSON	(BIESECKER ROAD) IN LEXINGTON. WIDEN TO		FY 2021 -	\$102,000	(T)
PROJ.CATEGORY	MULTILANES.		FY 2022 -	\$102,000	(T)
REGIONAL	PROJECT TO UTILIZE BUILD NC BONDS.		FY 2023 -	\$102,000	(T)
			FY 2024 -	\$102,000	(T)
			FY 2025 -	\$102,000	(T)
			FY 2026 -	\$102,000	(T)
			FY 2027 -	\$102,000	(T)
			FY 2028 -	\$102,000	(T)
			FY 2029 -	\$102,000	(T)
			POST YR-	\$510,000	(T)
		BUILD NC ROW	FY 2020 -	\$1,030,000	(T)
			FY 2021 -	\$1,030,000	(T)
			FY 2022 -	\$1,030,000	(T)
			FY 2023 -	\$1,030,000	(T)
			FY 2024 -	\$1,030,000	(T)
			FY 2025 -	\$1,030,000	(T)
			FY 2026 -	\$1,030,000	(T)
			FY 2027 -	\$1,030,000	(T)
			FY 2028 -	\$1,030,000	(T)
			FY 2029 -	\$1,030,000	(T)
			POST YR-	\$5,148,000	(T)
		RIGHT-OF-WAY	FY 2020 -	\$2,167,000	(T)
			FY 2021 -	\$2,166,000	(T)
		CONSTRUCTION	FY 2022	\$4,500,000	(T)
				¢ ጋ ፫   በ 1 1   በ በ በ	

\$25,811,000

## HIGHWAY PROGRAM STIP MODIFICATIONS

* U-5824	NC 66 (OLD HOLLOW ROAD), HARLEY DRIVE TO US 158	ENGINEERING	FY 2021 -	\$111,000	(T)
FORSYTH	IN WALKERTOWN. WIDEN TO MULTILANES.		FY 2022 -	\$111,000	(T)
PROJ.CATEGORY	<u>PROJECT TO UTILIZE BUILD NC BONDS.</u>		FY 2023 -	\$111,000	(T)
DIVISION			FY 2024 -	\$111,000	(T)
			FY 2025 -	\$111,000	(T)
			FY 2026 -	\$111,000	(T)
			FY 2027 -	\$111,000	(T)
			FY 2028 -	\$111,000	(T)
			FY 2029 -	\$111,000	(T)
			POST YR-	\$666,000	(T)
		BUILD NC ROW	FY 2020 -	\$343,000	(T)
			FY 2021 -	\$343,000	(T)
			FY 2022 -	\$343,000	(T)
			FY 2023 -	\$343,000	(T)
			FY 2024 -	\$343,000	(T)
			FY 2025 -	\$343,000	(T)
			FY 2026 -	\$343,000	(T)
			FY 2027 -	\$343,000	(T)
			FY 2028 -	\$343,000	(T)
			FY 2029 -	\$343,000	(T)
			POST YR-	\$1,716,000	(T)
		CONSTRUCTION	FY 2023 -	\$8,250,000	(T)
			FY 2024	\$8,250,000	(T)
				\$23,311,000	

## HIGHWAY PROGRAM STIP MODIFICATIONS

* U-5761 CABARRUS PROJ.CATEGORY REGIONAL	NC 3 (DALE EARNHARDT BOULEVARD), INTERSECTION OF NC 3 (DALE EARNHARDT BOULEVARD) AND US 29/601 (CANNON BOULEVARD). CONSTRUCT INTERSECTION IMPROVEMENTS.  **PROJECT TO UTILIZE BUILD NC BONDS**  **PROJECT TO UTILIZE	BUILD NC CONST  CONSTRUCTION	FY 2021 - FY 2022 - FY 2023 - FY 2024 - FY 2025 - FY 2026 - FY 2028 - FY 2030 - FY 2031 - FY 2032 - POST YR- FY 2022 - FY 2023 - FY 2025 - FY 2026 - FY 2026 - FY 2027 - FY 2026 - FY 2027 - FY 2027 - FY 2028 - FY 2028 - FY 2027 - FY 2028 - FY 2028 - FY 2027 - FY 2028 - FY 2029 - FY 2030 - FY 2031 - FY 2031 - FY 2032 - POST YR- FY 2032 - POST YR- FY 2032 - FY 2031 - FY 2031 - FY 2031 -	\$96,000 \$96,000 \$96,000 \$96,000 \$96,000 \$96,000 \$96,000 \$96,000 \$96,000 \$96,000 \$300,000 \$300,000 \$300,000 \$300,000 \$300,000 \$300,000 \$300,000 \$300,000 \$300,000 \$1,900,000 \$1,900,000	
			FY 2021	\$1,900,000	(1)

## HIGHWAY PROGRAM STIP MODIFICATIONS

* U-6031 UNION PROJ.CATEGORY DIVISION	SR 1009 (CHARLOTTE AVENUE), SEYMOUR STREET TO NC 200 (DICKERSON BOULEVARD). WIDEN TO FOURLANES DIVIDED.  **PROJECT TO UTILIZE BUILD NC BONDS**  **PROJECT TO UTILIZE BUILD NC	BUILD NC ROW	FY 2021 - FY 2022 - FY 2023 - FY 2024 - FY 2025 - FY 2026 - FY 2028 - FY 2030 - FY 2031 - FY 2032 - POST YR- FY 2020 - FY 2021 - FY 2022 - FY 2025 - FY 2026 - FY 2026 - FY 2027 - FY 2026 - FY 2027 - FY 2028 - FY 2028 - FY 2029 - FY 2030 - FY 2031 -	\$49,000 \$49,000 \$49,000 \$49,000 \$49,000 \$49,000 \$49,000 \$49,000 \$49,000 \$49,000 \$429,000	
			FY 2031 - FY 2032 -	\$429,000 \$429,000	(T) (T)
			POST YR-	\$858,000	(T)
		RIGHT-OF-WAY	FY 2020 -	\$7,650,000	(T)
			FY 2021 -	\$7,650,000	(T)
		UTILITIES	FY 2020 -	\$500,000	(T)
		CONSTRUCTION	FY 2024 -	\$3,000,000	(T)
			FY 2025	\$3,000,000	(T)
				\$28,970,000	

## HIGHWAY PROGRAM STIP MODIFICATIONS

* B-5825 YADKIN PROJ.CATEGORY REGIONAL	NC 67, REPLACE BRIDGE 980035 OVER YADKIN RIVER.  PROJECT TO UTILIZE BUILD NC BONDS	BUILD NC CONST	FY 2021 - FY 2022 - FY 2023 - FY 2024 - FY 2026 - FY 2027 - FY 2028 - FY 2030 - FY 2031 - FY 2032 - POST YR- FY 2020 - FY 2021 - FY 2022 - FY 2024 - FY 2025 - FY 2025 - FY 2026 - FY 2027 - FY 2028 - FY 2029 - FY 2029 - FY 2020 - FY 2021 - FY 2021 - FY 2021 - FY 2022 - FY 2023 - FY 2024 - FY 2025 - FY 2026 - FY 2027 - FY 2028 - FY 2029 - FY 2029 - FY 2029 -	\$45,000 \$45,000 \$45,000 \$45,000 \$45,000 \$45,000 \$45,000 \$45,000 \$45,000 \$45,000 \$45,000 \$45,000 \$429,000 \$429,000 \$429,000 \$429,000 \$429,000 \$429,000 \$429,000 \$429,000 \$429,000 \$429,000 \$429,000 \$429,000 \$429,000 \$429,000 \$429,000 \$429,000	
			FY 2029 - FY 2030 -	\$429,000 \$429,000	
		CONSTRUCTION	FY 2031 - FY 2032 - POST YR- FY 2020 - FY 2021 -	\$429,000 \$429,000 \$858,000 \$3,700,000 \$14,510,000	(T) (T) (T) (T) (T)
				φ14,510,000	

## HIGHWAY PROGRAM STIP MODIFICATIONS

* R-2915E ASHE <b>PROJ.CATEGORY</b> DIVISION	US 221, US 221 BYPASS TO US 221 BUSINESS/NC 88 IN JEFFERSON <i>PROJECT TO UTILIZE BUILD NC BONDS</i>	ENGINEERING	FY 2021 - FY 2022 - FY 2023 - FY 2024 - FY 2025 -	\$185,000 (T \$185,000 (T \$185,000 (T \$185,000 (T \$185,000 (T	T) T) T)
			FY 2026 -	\$185,000 (T	
			FY 2027 - FY 2028 -	\$185,000 (T \$185,000 (T	
			FY 2020 -	•	
			FY 2030 -	\$185,000 (T \$185,000 (T	
			FY 2031 -	\$185,000 (T	
			FY 2032 -	\$185,000 (T	
			POST YR-	\$555,000 (T	
		BUILD NC CONST	FY 2020 -	\$1,373,000 (T	
			FY 2021 -	\$1,373,000 (T	
			FY 2022 -	\$1,373,000 (T	T)
			FY 2023 -	\$1,373,000 (T	Γ)
			FY 2024 -	\$1,373,000 (T	
			FY 2025 -	\$1,373,000 (T	
			FY 2026 -	\$1,373,000 (T	
			FY 2027 -	\$1,373,000 (T	
			FY 2028 -	\$1,373,000 (T	
			FY 2029 -	\$1,373,000 (T	
			FY 2030 -	\$1,373,000 (T	
			FY 2031 -	\$1,373,000 (T	
			FY 2032 -	\$1,373,000 (T	
		CONSTRUCTION	POST YR- FY 2020 -	\$2,746,000 (T \$4,925,000 (T	
		CONSTINUCTION	FY 2020 -	\$4,925,000 (T \$4,925,000 (T	
			FY 2021 -	\$4,925,000 (T	
			FY 2023 -	*	
				\$43,070,000	. ,

## **HIGHWAY PROGRAM STIP MODIFICATIONS**

<b>DIVISION 11</b>					
* U-5810 WATAUGA	SR 1514 (BAMBOO ROAD); SR 1523 (WILSON RIDGE), US 421/US 221 TO SR 1522 (DEERFIELD ROAD). WIDEN	ENGINEERING	FY 2021 - FY 2022 -	\$76,000 \$76,000	(T) (T)
PROJ.CATEGORY	ROADWAY TO 12-FEET LANES WITH 4-FEET PAVED		FY 2023 -	\$76,000	(T)
DIVISION	SHOULDERS.		FY 2024 -	\$76,000	(T)
	<u>PROJECT TO UTILIZE BUILD NC BONDS</u>		FY 2025 -	\$76,000	(T)
			FY 2026 - FY 2027 -	\$76,000 \$76,000	(T) (T)
			FY 2027 -	\$76,000	(T)
			FY 2029 -	\$76,000	(T)
			FY 2030 -	\$76,000	(T)
			FY 2031 -	\$76,000	(T)
			FY 2032 -	\$76,000	(T)
			POST YR-	\$228,000	(T)
		BUILD NC ROW	FY 2020 -	\$300,000	(T)
			FY 2021 -	\$300,000	(T)
			FY 2022 -	\$300,000	(T)
			FY 2023 -	\$300,000	(T)
			FY 2024 -	\$300,000	(T)
			FY 2025 -	\$300,000	(T)
			FY 2026 -	\$300,000	(T)
			FY 2027 -	\$300,000	(T)
			FY 2028 -	\$300,000 \$300,000	(T)
			FY 2029 - FY 2030 -	\$300,000	(T) (T)
			FY 2031 -	\$300,000	(T)
			FY 2032 -	\$300,000	(T)
			POST YR-	\$600,000	(T)
		RIGHT-OF-WAY	FY 2020 -	\$3,525,000	(T)
		BUILD NC CONST	FY 2021 -	\$429,000	(T)
			FY 2022 -	\$429,000	(T)
			FY 2023 -	\$429,000	(T)
			FY 2024 -	\$429,000	(T)
			FY 2025 -	\$429,000	(T)
			FY 2026 -	\$429,000	(T)
			FY 2027 -	\$429,000	(T)
			FY 2028 -	\$429,000	(T)
			FY 2029 -	\$429,000	(T)
			FY 2030 -	\$429,000	(T)
			FY 2031 -	\$429,000	(T)
			FY 2032 -	\$429,000	(T)
		CONSTRUCTION	POST YR- FY 2021 -	\$1,287,000 \$867,000	(T) (T)
		CONSTRUCTION	FY 2021 - FY 2022 -	\$867,000	(T) (T)
			FY 2023 -	\$867,000	(T)
			1 1 2020 -	\$18,201,000	(1)
				÷ 10,201,000	

## HIGHWAY PROGRAM STIP MODIFICATIONS

DIV	'ISI	ON	12
-----	------	----	----

* C-5196 CATAWBA PROJ.CATEGORY DIVISION	HICKORY, 16TH STREET (SANDY RIDGE ROAD) AT 21 ST. AVENUE NE IN HICKORY. CONSTRUCT ROUNDABOUT.  TO ALLOW ADDITIONAL TIME FOR PLANNING AND DESIGN, DELAY RIGHT-OF-WAY FROM FY 19 TO FY 20 AND CONSTRUCTION FROM FY 21 TO FY 22	CONSTRUCTION		\$2,390,000 \$598,000 \$2,988,000	(BGDA) (L)
C-5623 GASTON <b>PROJ.CATEGORY</b> EXEMPT	CRAMER MOUNTAIN ROAD, BALTIMORE DRIVE TO SOUTH NEW HOPE ROAD. CONSTRUCT SIDEWALK.  TO ALLOW ADDITIONAL TIME FOR PLANNING AND DESIGN, DELAY RIGHT-OF-WAY FROM FY 19 TO FY 20 AND CONSTRUCTION FROM FY 19 TO FY 20	RIGHT-OF-WAY CONSTRUCTION	FY 2020 - FY 2020 - FY 2020 - FY 2020 -	\$2,000 \$360,000	,
EB-5701 GASTON PROJ.CATEGORY DIVISION	US 29/74 (EAST FRANKLIN BOULEVARD), SR 2200 (COX ROAD) TO CITY LIMITS. CONSTRUCT MISSING SIDEWALK ON NORTH SIDE.  TO ALLOW ADDITIONAL TIME FOR PLANNING AND DESIGN, DELAY RIGHT-OF-WAY FROM FY 19 TO FY 20	RIGHT-OF-WAY CONSTRUCTION	FY 2020 - FY 2020 - FY 2021 - FY 2021 -	\$116,000 \$29,000 \$875,000 \$219,000 \$1,239,000	
EB-5788 IREDELL <b>PROJ.CATEGORY</b> DIVISION	STATESVILLE, SHELTON AVENUE MULTI-USE PATH, GARNER BAGNAL BOULEVARD TO AMITY HILL ROAD. CONSTRUCT GREENWAY.  TO ALLOW ADDITIONAL TIME FOR PLANNING AND DESIGN, DELAY RIGHT-OF-WAY FROM FY 19 TO FY 20	RIGHT-OF-WAY	FY 2020 - FY 2020 -	\$201,000 \$50,000 \$251,000	(BGDA) (L)
EB-5808 BURKE CALDWELL CATAWBA PROJ.CATEGORY	HICKORY, UPGRADE CURRENT PEDESTRIAN SIGNALS AND INSTALL NEW PEDESTRIAN SIGNALS. <u>TO ALLOW ADDITIONAL TIME FOR PLANNING AND DESIGN, DELAY CONSTRUCTION FROM FY 19 TO FY 20</u>	CONSTRUCTION	FY 2020 - FY 2020	\$322,000 \$80,000 \$402,000	(BGDA) (L)

## HIGHWAY PROGRAM STIP MODIFICATIONS

	V	C	$\mathbf{a}$	N	4	2
U	ıvı	Э	ıO	N	1	Z

EB-5828	CLAREMONT, CENTENNIAL BOULEVARD, NORTH	RIGHT-OF-WAY	FY 2020 -	\$25,000	(BGDA)
CATAWBA	OXFORD STREET TO NORTH LOOKOUT STREET.		FY 2020 -	\$6,000	(L)
PROJ.CATEGORY	CONSTRUCT SIDEWALK.	CONSTRUCTION	FY 2021 -	\$433,000	(BGDA)
DIVISION	TO ALLOW ADDITIONAL TIME FOR PLANNING AND		FY 2021	\$108,000	(L)
	DESIGN, DELAY RIGHT-OF-WAY FROM FY 19 TO FY 20			\$572,000	
	AND CONSTRUCTION FROM FY 20 TO FY 21				

EB-5935 CLAREMONT, CONSTRUCT SIDEWALK ALONG CONSTRUCTION FY 2020 - \$480,000 (BGDA)
CATAWBA CENTENNIAL BOULEVARD FROM NORTH LOOKOUT FY 2020 - \$120,000 (L)

PROJ.CATEGORY STREET TO MAIN STREET - (PHASE II). \$600,000

TO ALLOW ADDITIONAL TIME FOR PLANNING AND DESIGN, DELAY CONSTRUCTION FROM FY 19 TO FY 20

## HIGHWAY PROGRAM STIP MODIFICATIONS

### **DIVISION 12**

DIVISION 12					
* U-5816 IREDELL PROJ.CATEGORY DIVISION	SR 1305 (OATES ROAD - MIDNIGHT LANE), US 21 (CHARLOTTE HIGHWAY) TO SR 1474 (BLUEFIELD ROAD). WIDEN TO THREE-LANES WITH OVERPASS OVER I-77.  **PROJECT TO UTILIZE BUILD NC BONDS**  **The image is a second of the image is a	ENGINEERING  BUILD NC ROW	FY 2021 - FY 2022 - FY 2023 - FY 2024 - FY 2025 - FY 2026 - FY 2027 - FY 2029 - FY 2030 - FY 2031 - FY 2032 - FY 2021 - FY 2021 - FY 2022 - FY 2023 - FY 2024 - FY 2026 - FY 2026 - FY 2027 -	\$93,000 \$93,000 \$93,000 \$93,000 \$93,000 \$93,000 \$93,000 \$93,000 \$93,000 \$93,000 \$515,000 \$515,000 \$515,000 \$515,000 \$515,000 \$515,000	
			FY 2025 -	\$515,000	(T)
			FY 2030 - FY 2031 - FY 2032 -	\$515,000 \$515,000 \$515,000	(T) (T) (T)
		RIGHT-OF-WAY	POST YR- FY 2020 - FY 2020 -	\$1,030,000 \$2,098,000 \$4,502,000	(T) (BA) (T)
		UTILITIES	FY 2020 -	\$500,000	(T)
		CONSTRUCTION	FY 2021 - FY 2024 -	\$500,000	(T)
		CONSTRUCTION	FY 2025 -	\$9,166,000 \$9,167,000	(T) (T)
			F Y ZUZO	\$9,167,000	(T)

\$44,220,000

## HIGHWAY PROGRAM STIP MODIFICATIONS

DIVISION 13					
* R-2233BA	US 221, NORTH OF US 74 BYPASS TO SOUTH OF US 74	ENGINEERING	FY 2021 -	\$76,000	(T)
RUTHERFORD	BUSINESS		FY 2022 -	\$76,000	(T)
PROJ.CATEGORY	PROJECT TO UTILIZE BUILD NC BONDS		FY 2023 -	\$76,000	(T)
DIVISION	THOSE OF THE OFFICE BOILD WE BOILD		FY 2024 -	\$76,000	(T)
			FY 2025 -	\$76,000	(T)
			FY 2026 -	\$76,000	(T)
			FY 2027 -	\$76,000	(T)
			FY 2028 -	\$76,000	(T)
			FY 2029 -	\$76,000	(T)
			FY 2030 -	\$76,000	(T)
			FY 2031 -	\$76,000	(T)
			FY 2032 -	\$76,000	(T)
			POST YR-	\$228,000	(T)
		BUILD NC ROW	FY 2020 -	\$858,000	(T)
			FY 2021 -	\$858,000	(T)
			FY 2022 -	\$858,000	(T)
			FY 2023 -	\$858,000	(T)
			FY 2024 -	\$858,000	(T)
			FY 2025 -	\$858,000	(T)
			FY 2026 -	\$858,000	(T)
			FY 2027 -	\$858,000	(T)
			FY 2028 -	\$858,000	(T)
			FY 2029 -	\$858,000	(T)
			FY 2030 -	\$858,000	(T)
			FY 2031 -	\$858,000	(T)
			FY 2032 -	\$858,000	(T)
			POST YR-	\$1,716,000	(T)
		RIGHT-OF-WAY	FY 2020 -	\$8,100,000	(T)
			FY 2021 -	\$8,100,000	(T)
		UTILITIES	FY 2020 -	\$850,000	(T)
			FY 2021 -	\$850,000	(T)
		BUILD NC CONST	FY 2023 -	\$6,907,000	(T)
			FY 2024 -	\$6,907,000	(T)
			FY 2025 -	\$6,907,000	(T)
			FY 2026 -	\$6,907,000	(T)
			FY 2027 -	\$6,907,000	(T)
			FY 2028 -	\$6,907,000	
			FY 2029 -	\$6,907,000	(T)
			FY 2030 -	\$6,907,000	(T)
			FY 2031 -	\$6,907,000	(T)
			FY 2032 -	\$6,907,000	(T)
		CONCTRUCTION		\$55,256,000	(T)
		CONSTRUCTION	FY 2023 -	\$4,325,000	(T)
			FY 2024 -	\$4,325,000	(T)
			FY 2025 -	\$4,325,000	(T)
			FY 2026	\$4,325,000 \$173,536,000	(T)
				φ1/3,030,000	

## HIGHWAY PROGRAM STIP MODIFICATIONS

* R-2233BB RUTHERFORD PROJ.CATEGORY DIVISION	US 221, SOUTH OF US 74 BUSINESS TO NORTH OF SR 1366 (ROPER LOOP ROAD)  PROJECT TO UTILIZE BUILD NC BONDS	ENGINEERING  BUILD NC CONST	FY 2021 - FY 2022 - FY 2023 - FY 2024 - FY 2025 - FY 2026 - FY 2028 - FY 2030 - FY 2031 - FY 2032 - POST YR- FY 2021 - FY 2022 - FY 2023 - FY 2025 - FY 2026 - FY 2026 - FY 2027 -	\$354,000 \$354,000 \$354,000 \$354,000 \$354,000 \$354,000 \$354,000 \$354,000 \$354,000 \$354,000 \$354,000 \$3432,000 \$3,432,000 \$3,432,000 \$3,432,000 \$3,432,000 \$3,432,000 \$3,432,000	
		CONSTRUCTION	FY 2027 - FY 2028 - FY 2029 - FY 2031 - FY 2032 - POST YR- FY 2021 - FY 2022 - FY 2023 -	\$3,432,000 \$3,432,000 \$3,432,000 \$3,432,000 \$3,432,000	

## HIGHWAY PROGRAM STIP MODIFICATIONS

### **DIVISION 14**

* D 0500D	NO 101 CD 1001 (MOUNTAIN DOAD) TO NO 000 COUTU	ENGINEEDING	EV 0004	4074000	(T)
* R-2588B	NC 191, SR 1381 (MOUNTAIN ROAD) TO NC 280 SOUTH	ENGINEERING	FY 2021 -	\$274,000	(T)
HENDERSON	OF MILLS RIVER.		FY 2022 -	\$274,000	(T)
PROJ.CATEGORY	PROJECT TO UTILIZE BUILD NC BONDS		FY 2023 -	\$274,000	(T)
DIVISION			FY 2024 -	\$274,000	(T)
			FY 2025 -	\$274,000	(T)
			FY 2026 - FY 2027 -	\$274,000 \$274,000	(T)
			FY 2027 -	\$274,000	(T) (T)
			FY 2029 -	\$274,000	(T)
			FY 2030 -	\$274,000	(T)
			FY 2030 -	\$274,000	(T)
			FY 2032 -	\$274,000	(T)
			POST YR-		(T)
		BUILD NC ROW	FY 2020 -	\$215,000	(T)
		DOILD NO NOW	FY 2021 -	\$215,000	(T)
			FY 2022 -	\$215,000	(T)
			FY 2023 -	\$215,000	(T)
			FY 2024 -	\$215,000	(T)
			FY 2025 -	\$215,000	(T)
			FY 2026 -	\$215,000	(T)
			FY 2027 -	\$215,000	(T)
			FY 2028 -	\$215,000	(T)
			FY 2029 -	\$215,000	(T)
			FY 2030 -	\$215,000	(T)
			FY 2031 -	\$215,000	(T)
			FY 2032 -	\$215,000	(T)
			POST YR-	\$430,000	(T)
		RIGHT-OF-WAY	FY 2020 -	\$1,300,000	(T)
			FY 2021 -	\$1,300,000	(T)
		UTILITIES	FY 2020 -	\$500,000	(T)
		CONSTRUCTION	FY 2023 -	\$19,200,000	(BGANY)
			FY 2024 -	\$19,200,000	(BGANY)
			FY 2025 -	\$19,200,000	(BGANY)
			FY 2026	\$19,200,000	(BGANY)

\$87,235,000

## HIGHWAY PROGRAM STIP MODIFICATIONS

#### **DIVISION 14**

DIVIDION 14					
* R-5600	NC 107 (US 23 BUSINESS), NC 116 TO US 23 BUSINESS.	ENGINEERING	FY 2021 -	\$208,000	(T)
JACKSON	US 23 BUSINESS, SR 1432 (SKYLAND DRIVE) TO		FY 2022 -	\$208,000	(T)
PROJ.CATEGORY	MUNICIPAL DRIVE. UPGRADE ROADWAY.		FY 2023 -	\$208,000	(T)
REGIONAL	PROJECT TO UTILIZE BUILD NC BONDS		FY 2024 -	\$208,000	(T)
	<u> </u>		FY 2025 -	\$208,000	(T)
			FY 2026 -	\$208,000	(T)
			FY 2027 -	\$208,000	(T)
			FY 2028 -	\$208,000	(T)
			FY 2029 -	\$208,000	(T)
			FY 2030 -	\$208,000	(T)
			FY 2031 -	\$208,000	(T)
			FY 2032 -	\$208,000	(T)
			POST YR-	\$624,000	(T)
		BUILD NC ROW	FY 2020 -	\$1,716,000	(T)
			FY 2021 -	\$1,716,000	(T)
			FY 2022 -	\$1,716,000	(T)
			FY 2023 -	\$1,716,000	(T)
			FY 2024 -	\$1,716,000	(T)
			FY 2025 -	\$1,716,000	(T)
			FY 2026 -	\$1,716,000	(T)
			FY 2027 -	\$1,716,000	(T)
			FY 2028 -	\$1,716,000	(T)
			FY 2029 -	\$1,716,000	(T)
			FY 2030 -	\$1,716,000	(T)
			FY 2031 -	\$1,716,000	(T)
			FY 2032 -	\$1,716,000	(T)
			POST YR-	\$3,432,000	(T)
		RIGHT-OF-WAY	FY 2020 -	\$4,760,000	(T)
			FY 2021 -	\$11,420,000	(T)
			FY 2022 -	\$11,420,000	(T)
		UTILITIES	FY 2020 -	\$1,100,000	(T)
		CONSTRUCTION	FY 2023 -	\$5,375,000	(BG5200)
			FY 2024 -	\$5,375,000	(BG5200)
			FY 2025 -	\$5,375,000	(BG5200)
			FY 2026	\$5,375,000	(BG5200)
				¢70 0/0 000	

\$79,060,000

## HIGHWAY PROGRAM STIP MODIFICATIONS

#### **DIVISION 14**

* R-5763	SR 1540 (WILSON ROAD), SR 1504 (OLD US 64) TO US	ENGINEERING	FY 2021 -	\$96,000	(T)
TRANSYLVANIA	276. UPGRADE ROADWAY.		FY 2022 -	\$96,000	(T)
PROJ.CATEGORY	<u>PROJECT TO UTILIZE BUILD NC BONDS</u>		FY 2023 -	\$96,000	(T)
DIVISION			FY 2024 -	\$96,000	(T)
			FY 2025 -	\$96,000	(T)
			FY 2026 -	\$96,000	(T)
			FY 2027 -	\$96,000	(T)
			FY 2028 -	\$96,000	(T)
			FY 2029 -	\$96,000	(T)
			FY 2030 -	\$96,000	(T)
			FY 2031 -	\$96,000	(T)
			FY 2032 -	\$96,000	(T)
			POST YR-	\$288,000	(T)
		BUILD NC ROW	FY 2021 -	\$172,000	(T)
			FY 2022 -	\$172,000	(T)
			FY 2023 -	\$172,000	(T)
			FY 2024 -	\$172,000	(T)
			FY 2025 -	\$172,000	(T)
			FY 2026 -	\$172,000	(T)
			FY 2027 -	\$172,000	(T)
			FY 2028 -	\$172,000	(T)
			FY 2029 -	\$172,000	(T)
			FY 2030 -	\$172,000	(T)
			FY 2031 -	\$172,000	(T)
			FY 2032 -	\$172,000	(T)
			POST YR-	\$516,000	(T)
		RIGHT-OF-WAY	FY 2021 -	\$2,000,000	(T)
		UTILITIES	FY 2021 -	\$100,000	(T)
		CONSTRUCTION	FY 2023 -	\$8,625,000	(T)
			FY 2024 -	\$8,625,000	(T)
			FY 2025 -	\$8,625,000	(T)
			FY 2026	\$8,625,000	(T)

\$40,620,000

## HIGHWAY PROGRAM STIP MODIFICATIONS

#### **DIVISION 14**

DIVISION 14					
* R-5799 TRANSYLVANIA PROJ.CATEGORY REGIONAL	US 64, US 276, NC 280, US 64, US 276, NC 280 AND US 64. CONSTRUCT INTERSECTION IMPROVEMENTS.  PROJECT TO UTILIZE BUILD NC BONDS	ENGINEERING  BUILD NC ROW	FY 2021 - FY 2022 - FY 2023 - FY 2024 - FY 2025 - FY 2026 - FY 2027 - FY 2030 - FY 2031 - FY 2032 - POST YR- FY 2022 - FY 2023 - FY 2024 - FY 2026 - FY 2026 - FY 2027 - FY 2028 - FY 2028 - FY 2028 - FY 2029 - FY 2029 - FY 2029 - FY 2029 - FY 2029 - FY 2030 - FY 2031 - FY 2031 - FY 2032 - FY 2032 - FY 2031 - FY 2032 - FY 2031 - FY 2032 - FY 2031 - FY 2032 - FY 2032 - FY 2032 - FY 2031 - FY 2032 - FY 2031 - FY 2032 - FY 2032 - FY 2032 - FY 2032 - FY 2031 - FY 2032 - FY 2031 - FY 2032 - FY 2032 - FY 2032 - FY 2032 -	\$118,000 \$118,000 \$118,000 \$118,000 \$118,000 \$118,000 \$118,000 \$118,000 \$118,000 \$118,000 \$118,000 \$215,000	
		RIGHT-OF-WAY	FY 2020 -	\$1,775,000	(T)
		UTILITIES	FY 2021 -	\$2,925,000	(T)
		CONSTRUCTION	FY 2020 - FY 2022 -	\$100,000 \$3,200,000	(T) (T)
		CONSTRUCTION	FY 2023		(T)

## HIGHWAY PROGRAM STIP MODIFICATIONS

#### **DIVISION 14**

DIVISION 14					
* R-5800 TRANSYLVANIA PROJ.CATEGORY REGIONAL	US 64, US 276, FORTUNE COVE ROAD TO US 64 BUSINESS (NORTH CALDWELL STREET). CONSTRUCT MEDIAN AND ACCESS CONTROL MEASURES.  PROJECT TO UTILIZE BUILD NC BONDS	ENGINEERING  BUILD NC ROW	FY 2021 - FY 2022 - FY 2023 - FY 2024 - FY 2025 - FY 2026 - FY 2027 - FY 2030 - FY 2030 - FY 2031 - FY 2032 - POST YR- FY 2020 - FY 2021 - FY 2022 - FY 2023 - FY 2023 - FY 2023 - FY 2024 -	\$74,000 \$74,000 \$74,000 \$74,000 \$74,000 \$74,000 \$74,000 \$74,000 \$74,000 \$74,000 \$172,000 \$172,000 \$172,000 \$172,000 \$172,000	
			FY 2025 - FY 2026 -	\$172,000 \$172,000	(T) (T)
			FY 2020 -	\$172,000	(T)
			FY 2027 -	\$172,000	
			FY 2020 -	\$172,000	(T)
			FY 2030 -	\$172,000	(T) (T)
			FY 2030 -	\$172,000	(T)
			FY 2031 -	\$172,000	(T)
			POST YR-	\$344,000	(T)
		RIGHT-OF-WAY	FY 2020 -	\$1,250,000	(T)
		MIGHT OF WAT	FY 2021 -	\$2,350,000	(T)
		UTILITIES	FY 2020 -	\$300,000	(T)
		3.7211120	FY 2021 -	\$300,000	(T)
		CONSTRUCTION	FY 2022 -	\$3,500,000	(T)
			FY 2023 -	\$3,500,000	(T)
			FY 2024	\$3,600,000	(T)
				¢10 400 000	

\$18,490,000

## HIGHWAY PROGRAM STIP MODIFICATIONS

#### **DIVISION 14**

* R-5861 CHEROKEE PROJ.CATEGORY DIVISION	US 19/129, GEORGIA STATE LINE TO US 64. WIE ROADWAY.  PROJECT TO UTILIZE BUILD NC BONDS	BUILD NC ROW	FY 2021 - FY 2022 - FY 2023 - FY 2024 - FY 2026 - FY 2027 - FY 2030 - FY 2031 - FY 2032 - POST YR- FY 2022 - FY 2023 - FY 2024 - FY 2025 - FY 2026 - FY 2027 - FY 2028 - FY 2028 - FY 2021 - FY 2022 - FY 2023 - FY 2024 - FY 2025 - FY 2026 - FY 2027 - FY 2028 - FY 2029 - FY 2030 - FY 2031 - FY 2031 - FY 2032 - POST YR-	\$215,000 \$215,000 \$215,000 \$215,000 \$215,000 \$215,000 \$215,000 \$215,000 \$215,000 \$215,000 \$215,000 \$215,000 \$215,000 \$29,000 \$89,000	
		RIGHT-OF-WAY	FY 2020 - FY 2021 -	\$1,000,000 \$1,000,000	(T) (T)
		UTILITIES	FY 2020 -	\$500,000	(T)
		CONSTRUCTION	FY 2023 -	\$6,925,000	(T)
			FY 2024 -	\$6,925,000	(T)
			FY 2025 -	\$6,925,000	(T)
			FY 2026		(T)
				\$34,760,000	

## HIGHWAY PROGRAM STIP MODIFICATIONS

#### **DIVISION 14**

HENDERSON   PROJ.CATEGORY   EXTEND ROADWAY.   FY 2022 -   EXTEND ROADWAY.   FY 2023 -   FY 2024 -   FY 2025 -   FY 2025 -   FY 2026 -   FY 2027 -   FY 2027 -   FY 2027 -   FY 2028 -   FY 2029 -   FY 2030 -   FY 2031 -   FY 2031 -   FY 2032 -   POST YR-   \$   FY 2021 -   \$   FY 2022 -   \$   FY 2023 -   \$   FY 2023 -   \$   FY 2023 -   \$   FY 2024 -   \$   FY 2025 -	\$59,000 \$59,000 \$59,000 \$59,000 \$59,000 \$59,000 \$59,000 \$59,000 \$59,000 \$59,000 257,000 257,000 257,000 257,000 257,000 257,000	
FY 2027 - \$	257,000 257,000	(T) (T)
FY 2029 - \$	257,000	(T)
	514,000	(T)
	623,000	(T)
	624,000	(T)
	623,000	(T)
	400,000	(T)
	500,000	(T)
	500,000	(T)
FY 2025 - \$5,	500,000	(T)

\$35,510,000

## HIGHWAY PROGRAM STIP MODIFICATIONS

#### **DIVISION 14**

* U-5887	SR 1783 (HIGHLAND LAKE ROAD), NC 225 TO US 176.	RIGHT-OF-WAY	FY 2020 -	\$500,000	(T)
HENDERSON	UPGRADE ROADWAY.	BUILD NC CONST	FY 2021 -	\$86,000	(T)
PROJ.CATEGORY	PROJECT TO UTILIZE BUILD NC BONDS		FY 2022 -	\$86,000	(T)
DIVISION			FY 2023 -	\$86,000	(T)
			FY 2024 -	\$86,000	(T)
			FY 2025 -	\$86,000	(T)
			FY 2026 -	\$86,000	(T)
			FY 2027 -	\$86,000	(T)
			FY 2028 -	\$86,000	(T)
			FY 2029 -	\$86,000	(T)
			FY 2030 -	\$86,000	(T)
			FY 2031 -	\$86,000	(T)
			FY 2032 -	\$86,000	(T)
			POST YR-	\$258,000	(T)
		CONSTRUCTION	FY 2021	\$1,600,000	(T)
				\$3,390,000	

#### **STIP DELETIONS**

* TA-6689 GUILFORD <b>PROJ.CATEGORY</b>	REPLACEMENT VEHICLES <u>DELETED AT THE REQUEST OF THE GREENSBORO</u> <u>MPO</u>	CAPITAL	FY 2020 - FY 2020 - FY 2021 - FY 2022 - FY 2022 - FY 2023 - FY 2023 -	\$8,000 L \$41,000 5309 \$8,000 L \$41,000 5309 \$8,000 L \$41,000 5309 \$8,000 L \$41,000 5309 \$196,000
* TG-5185 GUILFORD PROJ.CATEGORY	ROUTINE CAPITAL <u>DELETED AT THE REQUEST OF THE GREENSBORO</u> <u>MPO</u>	CAPITAL	FY 2020 - FY 2020 - FY 2021 - FY 2021 - FY 2022 - FY 2022 - FY 2023 - FY 2023 -	\$80,000 5707 \$20,000 L \$80,000 5707 \$20,000 L \$80,000 5707 \$20,000 L \$80,000 5707 \$20,000 L

## HIGHWAY PROGRAM STIP DELETIONS

#### **DIVISION 7**

* TG-4753	PREVENITIVE MAINTENANCE AND PESSENGER	CAPITAL	FY 2020 -	\$84,000	5307
GUILFORD	AMENITIES		FY 2020 -	\$21,000	L
PROJ.CATEGORY	DELETED AT THE REQUEST OF THE GREENSBORO		FY 2021 -	\$84,000	5307
	MPO		FY 2021 -	\$21,000	L
			FY 2022 -	\$84,000	5307
			FY 2022 -	\$21,000	L
			FY 2023 -	\$84,000	5307
			FY 2023 -	\$21,000	L
				\$420,000	

#### **ITEM N SUMMARY**

ADDITIONS	22 PROJECTS	\$156,083,000
MODIFICATIONS	58 PROJECTS	

DELETIONS 3 PROJECTS \$1,016,000

83 PROJECTS \$155,067,000

SUMMARY: There are a total of 14 agreements for approval by the Board of Transportation.

#### **Division 2**

Greenville Utilities Commission Pitt County BR-0119 48828.3.1 This Project consists of the replacement of Bridge No. 109 over Grindle Creek on SR 1514 (Stanton Mill Road). At the request of the Agency, the Department shall include in its construction contract the adjustment and/or relocation of water lines. The Agency shall reimburse the Department actual costs for the work. The estimated reimbursement is \$16.656.26.

United States Department of Agriculture, Forest Service (USFS) Craven County R-5777C 44648.1.4 This Category 6 Major Cost Recovery Agreement is for payment of the application fee for Project R-5777C in the Croatan National Forest. This Supplemental Agreement is to amend the amount of the processing fee for the Project. The Department shall reimburse the Forest Service the estimated additional processing fee of \$108,806.50. This additional fee will bring the total processing fee to \$151,314.06.

#### Division 3

North Carolina State Ports Authority (Authority) New Hanover County C-5600 BB 50061 This Rail Agreement will provide operational support to the Authority to operate The Queen City Express Intermodal Service between the Port of Wilmington and the Authority's Charlotte inland terminal. The Agreement provides for extending funding of the Queen City Express as provided for federal fiscal years 2017, 2018 and 2019 in an earlier agreement. Federal CMAQ Funding set out in the new agreement will provide the first year of intermodal service followed by two years of continued support, subject to CMAQ funding availability (federal fiscal years 2020, 2021, and 2022). The total estimated cost to the Department is \$8,878,302.

#### **Division 4**

City of Rocky Mount Nash County EB-5711 50407.1.1 50407.3.1 This Project consists of installing pedestrian signals on US 64 Business (Sunset Avenue) from SR 1838 (May Drive) to US 301 Business Northbound (Church Street).in Rocky Mount. The Department shall reimburse 80% of eligible expenses incurred by the Municipality up to a maximum amount of \$120,000 of Federal funds. The Municipality shall provide the 20% non-federal match (\$30,000) and all costs that exceed the total available funding of \$150,000.

#### **Division 5**

City of Raleigh Wake County I-5111 42346.3.1 U-6093 47748.1.1 47748.2.1 47748.3.1 The Project consists of improvements on I-40 from I-440 / US 64 (Exit 301) to just north of SR 1525 (Cornwallis Road) including improvements to NC 42 and SR 1010 (Cleveland Road) and SR 2542 (Rock Quarry Road) from Olde Birch Road to SR 2544 (Sunnybrook Road). The Department will utilize federal BGDA funding originally allocated to the Municipality for Project U-6093 and will incorporate the U-6093 Project into the existing Design-Build contract. The Municipality will provide the non-federal match for the BGDA funding, all costs that exceed the total available funding for the U-6093 project, and funding for any betterments requested. This agenda item supersedes the item that was originally approved Jan 9, 2020.

City of Raleigh Wake County U-5302 48000.3.1 The Project consists of improvements on US 401 south of SR 1006 (Old Stage Road) to south of SR 2538 (Mechanical Boulevard). This Utility Agreement is to adjust and relocate water and sewer lines during construction. The Municipality shall pay all costs upon completion. The estimated cost is \$1,648,000.

North Carolina State University, Clean Energy Technology Center (CETC) Wake County C-5601F/C-5601G 50062.5.1

This Project consists of the development and operation of a clean fuel advanced technology outreach and awareness program, including sub-awards for projects in eligible counties in North Carolina. The Project will be administered by the Clean Energy Technology Center (CETC) at NC State University. The Department shall reimburse 80% from the CMAQ funds, not to exceed \$2,335,132. The CETC will be responsible for the 20% (\$583,783) nonfederal match for the CMAQ funds authorized and all costs that exceed the total available funding of \$2,918,915.

#### **Division 7**

City of Burlington Alamance County U-5752 51077.3.1 The Project consists of intersection improvements at US 70 (S. Church Street) and SR 1301 (St. Marks Church Road). This Utility Agreement is to place provisions for the contractor to adjust and relocate municipal water and sewer lines. The Municipality shall pay all costs upon completion. The estimated cost is \$39,000.

Division 7, cont.

City of Greensboro Guilford County U-5532E 46297.3.6 46297.3.61 The Project consists of construction of sidewalks on Big Tree Way, Bridford Parkway/Hornaday Road, Hewitt Street, and Shelby Drive. This Supplemental Agreement is to increase funding for the Project. The Department shall reimburse 80% of the cost, up to \$1,949,267 from federal funds. The Municipality shall provide a 20% non-federal match of \$487,317 and all costs that exceed the total available funding of \$2,437,584.

#### Division 9

Village of Clemmons Forsyth County U-4741PE 39745.1.F30 39745.2.30 39745.3.30 The Project consists of constructing sidewalk along Highway 158 from Middlebrook Drive to Harper Road connecting Yadkin River Greenway, Phase I. This Supplemental Agreement is to increase funding, make ROW eligible and to revise the project terminus. The Department shall reimburse the Municipality 80% of the cost up to \$2,110,400 in federal funds. The Municipality shall provide the 20% non-federal match of \$527,600 and all costs that exceed the total available funding of \$2,638,000. This agenda item supersedes the item that was originally approved on September 5, 2019.

#### **Division 10**

Union County Public Works Union County U-6091 47885.3.1 The Project consists of improvements on SR 1344 (Matthews-Weddington Road) at SR 1362 (Chestnut Lane) in Stallings. At the request of the Agency, the Department shall include the relocation and betterments of water lines. The Agency shall reimburse the Department the actual costs for the betterments. The estimated cost is \$178,248.65.

Town of Stallings Union County U-6091 47855.2.1 47855.3.1 The Project consists of the construction of a roundabout on SR 1344 (Matthews-Weddington Road) at SR 1362 (Chestnut Lane). The Municipality will participate in project costs. At this time, the estimated contribution from the Municipality is \$350,000 but is subject to change, depending on actual costs. The Municipality also has the option to provide advance payment to the Department for the entire cost of the project, estimated to be \$1,596,747, in order to accelerate the project and would be reimbursed in FY2022. This Agreement supersedes the Agreement that was originally executed on September 7, 2018.

#### **Division 12**

Town of Stanley Gaston County M-0538L 49066.1.12

Town of Mooresville Iredell County EB-5787 46433.3.1 The Project consists of a Comprehensive Project Acceleration Plan in Stanley. The Department will prepare the plan. The Municipality shall participate in 10% of the costs of the project in the amount of \$3,500. The estimated cost of the project is \$35,000.

This Project consists of construction of a greenway extension from Bellingham Park to Johnson Dairy Road in Mooresville. The Department will participate in 80% of eligible costs up to \$3,555,200. The Municipality shall provide a 20% non-federal match of \$888,800 and all costs that exceed the total available funding of \$4,444,000.

SUMMARY: There are a total of 7 agreements for informational purposes only.

#### Division 3

Sampson County 36249.4114

This Project consists of the fabrication and installation of the Spivey's Corner Welcome to Sign and installation of the slogan plaque on US 421 in the southbound direction approximately 0.6 miles north of US 13. The County shall reimburse the Department 100% for the work. The estimated reimbursement is \$1,300.

Wilmington HO RE, LLC New Hanover County U-4902C 40238.1.3 This Project consists of improvements on US 17 Business (Market Street) from north of US 117 / NC 132 (College Road) to Station road. At the request of the Developer, the Department shall prepare the design for the installation of two turn lanes and drainage work for Hendrick Honda. The Developer shall reimburse the Department 100% of the work. The estimated reimbursement is \$32,100.

#### **Division 5**

Lee Properties Group, LLC Wake County 36249.4024 The Project consists of upgrades to the traffic signal at the intersection of Hopson Road and Keystone Park Drive. The Developer will pay the cost for the Department's review of the plans and inspection of the installation. The estimated cost is \$5.000.

#### **Division 7**

Bojangles Restaurants, INC Alamance County 36249.4108 The Project consists of signal modifications on SR 1981 (Trollingwood-Hawfields Rd) at Gregory Poole Lane/Love's Travel Center entrance. The Developer will pay the cost for the Department's review of the plans and inspection of the installation. The estimated cost is \$5,000.

#### **Division 9**

Town of East Spencer Rowan County 36248.423 This Agreement is for the Department to provide general maintenance of streets within the Municipal limits as needed. The Department shall be responsible for the work and the Municipality shall reimburse 100% of the actual cost associated with said work. All costs shall be charged against the Powell Bill WBS assigned to the Municipality.

#### **Division 10**

Davis Creek, LLC Cabarrus County 36249.4111 This Project consists of upgrading a traffic signal at NC 49 and Saddle Creek Court. The Department will review the traffic signal and inspect the traffic signal installation. The Developer shall reimburse the Department 100% for the work. The estimated reimbursement is \$7,500. This agenda item supersedes the item that was originally approved on January 9, 2020.

#### **Division 12**

City of Mount Holly Gaston County 12RE.103613, 12RE.203613, 12.103611, 12.203611 This Project consist of routine maintenance and/or mowing services within the right of way of certain state-maintained routes in Mount Holly. The Municipality will perform the work. The Department shall reimburse the Municipality up to \$40,000 annually for the maintenance and/or mowing services.

#### Division 7

City of Greensboro Guilford County U-5306A 47026.2.2 47026.3.2 This Project consists of improving intersection approaches, access management and sidewalk construction on Battleground Avenue, Benjamin Parkway and on Cone Blvd. This Supplemental Agreement is to add funding and extend the completion date. The Department agrees to reimburse the Municipality an additional \$348,820 (80%) of NHP funds with an additional state funding match of \$87,205 (20%). The Municipality shall complete the project work by June 30, 2020 in lieu of December 31, 2018. The total available funding from federal and state is \$4,836,025.

### **Municipal Street System Changes for Powell Bill Program**

#### **Deletion from the State Highway System**

Division	County	Municipality	Road	Termini	Length
10	Mecklenburg	Pineville	SR 3644; Miller Road	To delete section from NC 51 south to end of the road	0.20
	File Name:	Mecklenburg_2020_02_M001			
5	Wake	Holly Springs	SR 6107; Main Street	To delete section from SR 1152(Holly Springs Road) to NC 55 Bypass to the South	1.08
	File Name:	Wake_2020_02_M001			

**Total Miles = 1.28** 

<u>No.</u>		<u>Enacted</u> Page No.
1	Preliminary Right of Way Plans	R-1 & R-2
2	Conveyance ROW Residue By Real Estate Agent and or Auctioneer	R-3 – R-7
3	Approval of Conveyance of Highway Right of Way Residues	R-8
4	Approval of Conveyance of Surplus Highway Right of Way	R-9

**Preliminary Right of Way Plans** 

The Preliminary Right of Way Plans for the below projects, including Secondary Roads

and Industrial Access Roads, provide for the construction, design, drainage and control of

access as shown on the respective plans.

Based upon the recommendations of the Manager of the Right of Way Unit, the Board

finds that such rights of way as shown on these preliminary plans and drawings, including

existing public dedicated right of way, are for a public use and are necessary for the

construction of said projects.

The rights of way for the location, construction, relocation, and control of access of

highways embraced in the below projects shall be as shown in detail on the preliminary right of

ways plans and drawings for said projects on file in the Right of Way Branch in the Department

of Transportation in Raleigh.

The Board finds such right of way acquisition to be necessary and hereby authorizes the

Right of Way Branch to acquire right of way on the below projects either by negotiation or by

condemnation through the Attorney General's Office.

(Division 1)

Northampton County; I.D. No. BR-0118; Project No. 48827.2.1:

Bridge No. 93 over Jacks Swamp on SR 1203 (Jacks Swamp Road)

Northampton County; I.D. No. BR-0117; Project No. 48826.2.1:

Bridge No. 53 over Gumberry Swamp on SR 1313 (Hargraves Road)

(Division 3)

Duplin County; I.D. No. B-5639; Project No. 45594.2.1:

Bridge No. 36 over Maxwell Creek on NC 11

(Division 5)

Wake County; I.D. No. W-5705H; Project No. 44851.2.9:

SR 2509 (Mail Plantation Road) at SR 2506 (Major Slade Road) and SR 2233

(Smithfield Road) in Marks Creek

(Division 11)

Wilkes County; I.D. No. B-4977; Project No. 39896.2.1:

Bridge No. 75 over Fish Dam Creek on SR 1313

9572

#### **Preliminary Right of Way Plans (continued)**

#### (Division 11) (continued)

Yadkin County; I.D. No. BR-0127; Project No. 48836.2.1: Bridge No. 189 on SR 1325 over UT of South Deep Creek

Wilkes County; I.D. No. BR-0126; Project No. 48835.2.1: Bridge No. 667 on SR 1749 over Sparks Creek

Wilkes County; I.D. No. BR-0124; Project No. 48833.2.1: Bridge No. 166 over West Prong Roaring River on SR 1745

#### Approval of Conveyance of Highway Right of Way Residues by Real Estate Agent and/ or Auctioneer

It is hereby resolved, based upon the recommendation of the Manager of the Right of

Way Unit, that the following highway right of way conveyances are approved:

#### (Division 1)

### Project 8.1301401, Parcels 031 & 032, NC 48 Northampton County

Conveyance of an approximate 0.440-acre area comprised of two (2) landlocked B-class residues to Jason L. Hobbs and Melissa Hobbs for the highest offer amount of **\$900**; total commission \$900.

## Project 6.14002B, Parcel 003, US 64 Washington County

Conveyance of an approximate 0.010-acre area comprised of one (1) landlocked C-class residue to 3 Barnes LLC for the highest offer amount of **\$100**; total commission \$225.

## Project 6.079003T, Parcel 025, US 158 Hertford County

Conveyance of an approximate 0.090-acre area comprised of one (1) landlocked C-class residue to Daryl Barnes for the highest offer amount of **\$200**; total commission \$225.

## Project 2-657, Parcel A, US 64 Washington County

Conveyance of an approximate 0.150-acre area comprised of one (1) landlocked B-class residue to Plymouth Church of God for the highest offer amount of **\$100**; total commission \$450.

#### (Division 3)

## Project 8.11251201, Parcel 900 & 901, US 74 New Hanover County

Conveyance of an approximate 0.270-acre area comprised of two (2) landlocked B-class residues to Jannetta Robinson for the highest offer amount of **\$4,000**; total commission \$500.

### Project 8.1223304, Parcel D109, I-40 New Hanover County

Conveyance of an approximate 1.337-acre area comprised of five (5) landlocked B-class residues to Sheila Green and Eddie Gaines for the highest offer amount of **\$5,000**: total commission \$1,250.

Approval of Conveyance of Highway Right of Way Residues by Real Estate Agent and/ or Auctioneer (continued)

#### (Division 3) (continued)

## Project 8.22316, Parcels 031 & 033, Holden Beach Road Brunswick County

Conveyance of an approximate 2.740-acre area comprised of two (2) landlocked B-class residues to Gary Gore for the highest offer amount of **\$45,000**; total commission \$4,500.

## Project 9.8031208, Parcel 003, NC 41 Sampson County

Conveyance of an approximate 0.03-acre area comprised of one (1) landlocked C-class residue to Grey Vick for the highest offer amount of **\$150**; total commission \$250.

#### Project U-4007A, Parcel 045, SR 1702 Onslow County

Conveyance of an approximate 0.490-acre area comprised of one (1) landlocked B-class residue to Medical Building of Jacksonville NC for the highest offer amount of **\$20,000**; total commission \$250.

#### (Division 5)

## Project 9.8050833, Parcel 059, Timber Drive Wake County

Conveyance of an approximate 0.010-acre area comprised of one (1) landlocked C-class residue to Nicola Carra and Colleen Assell-Corra for the highest offer amount of **\$300**; total commission \$500.

#### (Division 10)

## Project R-2533CA, Parcel 056, NC 49 Cabarrus County

Conveyance of an approximate 1.310-acre area comprised of one (1) landlocked B-class residue to AMDM Investments, LLC for the highest offer amount of \$1,275; total commission \$2,500.

## Project 8.7669004, Parcel 006, SR 2100 E. Franklin Union County

Conveyance of an approximate 0.040-acre area comprised of one (1) landlocked C-class residue to AMDM Investments, LLC for the highest offer amount of \$50; total commission \$1,250.

Approval of Conveyance of Highway Right of Way Residues by Real Estate Agent and/ or Auctioneer (continued)

#### (Division 10) (continued)

## Project 6.678013T, Parcel 910, I-485 Mecklenburg County

Conveyance of an approximate 0.460-acre area comprised of one (1) landlocked B-class residue to Michael Brian Howie and Tara Tipton Howie for the highest offer amount of **\$4,500**; total commission \$2,500.

#### (Division 12)

## Project 8.1791001, Parcel 004, US 70 Catawba County

Conveyance of an approximate 0.400-acre area comprised of one (1) landlocked B-class residue to Withawd, LLC for the highest offer amount of **\$500**; total commission \$1,000.

## Project 9.871294, Parcel 901, Lenoir Rhyne Blvd. Catawba County

Conveyance of an approximate 0.160-acre area comprised of one (1) landlocked B-class residue to MRichards, LLC for the highest offer amount of **\$5,500**; total commission \$1.000.

## Project 8.1659701, Parcels 066 & 141, North Rhyne St. Gaston County

Conveyance of an approximate 0.310-acre area comprised of two (2) landlocked B-class residue to Airline Management Group for the highest offer amount of **\$1,000**; total commission \$2,000.

## Project 8.1634801, Parcel 900, NC 16 Gaston County

Conveyance of an approximate 0.710-acre area comprised of one (1) landlocked B-class residue to Christopher G. Shackelford and Shelly Shackelford for the highest offer amount of **\$800**; total commission \$1,000.

## Project R-0617A, Parcel 901, NC 150 Gaston County

Conveyance of an approximate 0.310-acre area comprised of one (1) landlocked B-class residue to Morris J. Adams for the highest offer amount of **\$500**; total commission \$1,000.

Approval of Conveyance of Highway Right of Way Residues by Real Estate Agent and/ or Auctioneer (continued)

#### (Division 12) (continued)

## Project 9.8129302, Parcel 050, Hudson Blvd. Ext. Gaston County

Conveyance of an approximate 0.570-acre area comprised of one (1) landlocked B-class residue to Frank Curtis Howe, John R. Howe, Jamie M. Howe and Laura Lee Howe for the highest offer amount of **\$800**; total commission \$1,000.

### Project 8.18112, Parcel 904, Bessemer City Rd. Gaston County

Conveyance of an approximate 0.180-acre area comprised of one (1) landlocked B-class residue to Larry D. Fox for the highest offer amount of **\$500**; total commission \$1,000.

## Project 8.1821403, Parcel 026, US 64 Iredell County

Conveyance of an approximate 1.040-acre area comprised of one (1) landlocked B-class residue to Leroy Babcock for the highest offer amount of **\$600**; total commission \$1,000.

## Project 8.1811303, Parcel 131, US 64 Iredell County

Conveyance of an approximate 0.100-acre area comprised of one (1) landlocked C-class residue to Lori G. Nix for the highest offer amount of **\$100**; total commission \$1,000.

## Project 8.1821403, Parcels 037 & 038, US 64 Iredell County

Conveyance of an approximate 0.280-acre area comprised of two (2) landlocked C-class residue to David Rucker for the highest offer amount of **\$200**; total commission \$2,000.

## Project 8.279170, Parcel 003, Lenoir Rhyne Blvd. Ext. Catawba County

Conveyance of an approximate 0.110-acre area comprised of one (1) landlocked C-class residue to Clinton Tabernacle AME Zion Church for the highest offer amount of **\$500**; total commission \$1,000.

Approval of Conveyance of Highway Right of Way Residues by Real Estate Agent and/ or Auctioneer (continued)

#### (Division 12) (continued)

## Project 8.1821403, Parcels 046B & 046C, US 64 Iredell County

Conveyance of an approximate 0.070-acre area comprised of two (2) landlocked C-class residue to Gwendolyn F. Alexander for the highest offer amount of **\$600**; total commission \$2,000.

#### **Approval of Conveyance of Highway Right of Way Residues**

It is hereby resolved, based upon the recommendation of the Manager of the Right of

Way Unit, that the following highway right of way conveyances are approved:

#### (Division 3)

Project 35801.2.1 U-3810 230 SR 1406 (Piney Green Road) from US 17 (Marine Boulevard) to NC 24 (Freedom Way)

**Onslow County** 

Conveyance of approximately 0.688 acre residual area to Duke Energy Progress, LLC to access their existing utility easement for no consideration

#### (Division 10)

Project 50138.2.30 W-5601 AC 002, Intersections of Waxhaw Highway (NC 75) and South Rocky River Road (SR 1007) and Old Waxhaw Monroe Road (SR 1150) Union County

Conveyance of approximately 0.088 acre area to Robert Bradford Lee D/B/A Lee Farms as part of the settlement of its highway right of way claim with the Department.

#### **Approval of Conveyance of Surplus Highway Right of Way**

It is hereby resolved, based upon the recommendation of the Manager of the Right of Way Unit that the following highway right of way conveyances are approved:

#### (Division 9)

Project 8.1620402 Hanes Mall Boulevard adjacent to I-40 in Winston-Salem Forsyth County

Disposal of approximately 1.31 acre surplus right of way to Mark English for \$147,225.

At the time of preparation of the October 3, 2019 agenda item House Bill 966 was not yet Session Law. Accordingly, it was recommended to move forward with a partial allocation of General Maintenance Reserve, Roadside Environmental, Contract Resurfacing, Pavement Preservation, Bridge Program, and Bridge Preservation funds. Subsequently, House Bill 100 became Session Law, along with a \$103,943,218 credit reserve, \$1,109,140 in previous year's undistributed Contract Resurfacing funds resulting from various rate adjustments, and an additional cash flow need of \$43,739,529 providing a total of \$821,530,225 available for distribution. Staff recommends these funds be allocated in accordance with the following:

SCHEDULE I – GENERAL MAINTENANCE R	RESERVE	ORIGINAL ALLOCATION	SUPPLEMENTAL ALLOCATION	TOTAL ALLOCATION
Road and Bridge Maintenance		147,020,687	183,587,511	330,608,198
Asset Maintenance and Operation		8,215,814	100,007,011	8,215,814
Emergency		82,250,000	(6,000,000)	76,250,000
Research and Development		3,544,206	(0,000,000)	3,544,206
State and Federal Obligation		10,969,293		10,969,293
	Subtotal	\$252,000,000	\$177,587,511	\$429,587,511
Undistributed GMR			44,425,055	44,425,055
Transfer to Roadside Environmental			(17,304,501)	(17,304,501)
Transfer to Contract Resurfacing	_		(27,120,554)	(27,120,554)
	Subtotal	\$0	\$0	\$0
SCHEDULE II - ROADSIDE ENVIRONMENTA	<b>AL</b>			
Division Distribution		40,441,500	55,487,153	95,928,653
Transfer from GMR for Division Distribution		, ,	17,304,501	17,304,501
Transfer from Roadside Environmental Admin			100,000	100,000
Asset Maintenance and Operation		4,500,000	700,000	5,200,000
State and Federal Obligation			200,000	200,000
	Subtotal	\$44,941,500	\$73,791,654	\$118,733,154
SCHEDULE III – CONTRACT RESURFACING	2			
Division Distribution	<u> </u>	225,625,000	327,800,697	553,425,697
Transfer from GMR for Division Distribution		220,020,000	27,120,554	27,120,554
Asset Maintenance and Operation		50,000	4,490,000	4,540,000
·	Subtotal	\$225,675,000	\$359,411,251	585,086,251
SCHEDULE IV - PAVEMENT PRESERVATION	<u>ON</u>	\$35,625,000	\$51,665,026	\$87,290,026
SCHEDULE V – BRIDGE PROGRAM		\$83,125,000	\$118,532,146	\$201,657,146
SCHEDULE VI – BRIDGE PRESERVATION		\$35,625,000	\$40,542,637	\$76,167,637
Gi	rand Total	\$676,991,500	\$821,530,225	\$1,498,521,725

#### SCHEDULE I - GENERAL MAINTENANCE RESERVE

In addition to the original allocations listed on Page 1, \$177,587,511 in additional funding is available for distribution. Staff recommends redistributing \$6,000,000 originally set aside for a pilot project within the Emergency category to Road and Bridge Maintenance resulting in a total of \$183,587,511 for distribution to the Divisions. A direct Division allocation of \$557,000 for a Traffic Signal Maintenance adjustment and \$200,000 for an office lease is recommended for Division 2 along with \$1,000,000 to Division 10 for an I-77 Maintenance Contract.

Of the \$183,587,511 available, it is recommended to distribute \$96,243,000 by formula and the additional \$85,587,511 is to be distributed among the Divisions to assist with FY 2019 overdrafts. Staff also recommends transferring the remaining \$44,425,055 in undistributed GMR funds to alternate programs to assist with covering project overdrafts as detailed below:

- \$17,304,501 Roadside Environmental
- \$27,120,554 Contract Resurfacing

Table 1 – GENERAL MAINTENANCE RESERVE

DIVISION	ORIGINAL ALLOCATION	SUPPLEMENTAL ALLOCATION	TOTAL ALLCOATION
1	7,879,254	12,340,164	20,219,418
2	7,006,549	17,023,575	24,030,124
3	10,752,971	13,839,368	24,592,339
4	10,052,787	7,591,043	17,643,830
5	15,676,418	8,698,769	24,375,187
6	9,706,003	18,348,117	28,054,120
7	13,614,635	18,503,597	32,118,232
8	9,581,260	8,446,458	18,027,718
9	11,011,315	8,789,354	19,800,669
10	14,185,819	11,101,666	25,287,485
11	6,996,855	6,504,435	13,501,290
12	11,723,837	7,571,766	19,295,603
13	9,982,322	11,396,536	21,378,858
14	8,850,662	33,432,663	42,283,325
Subtotal	\$147,020,687	\$183,587,511	\$330,608,198
Asset Maintenance & Operations	8,215,814		8,215,814
Emergencies	82,250,000	(6,000,000)	76,250,000
Research and Development	3,544,206		3,544,206
State and Federal Obligation	10,969,293		10,969,293
Undistributed GMR		44,425,055	44,425,055
Transfer to Roadside		(17,304,501)	(17,304,501)
Transfer to Contract Resurfacing		(27,120,554)	(27,120,554)
Subtotal	\$104,979,313	(\$6,000,000)	\$98,979,313
Grand Total	\$252,000,000	\$177,587,511	\$429,587,511

#### SCHEDULE II - ROADSIDE ENVIRONMENTAL

In addition to the original allocations listed on Page 1, \$56,487,153 in additional funding is available per House Bill 100. Included in the total is \$100,000 for the Ellerbe Rest Area per Section 3.1 which is requested to be transferred from Roadside Admin Fund Code 1069 to Roadside Maintenance Fund Code 7843. Also included is a \$17,304,501 transfer from General Maintenance Reserve, resulting in a total of \$73,791,654 available for distribution. It is recommended to allot \$800,000 to Asset Maintenance and Operations, \$100,000 of which is the above-mentioned transfer from Admin, and \$200,000 to State and Federal Obligations. The remaining funds are recommended to be distributed to the Divisions with \$44,158,500 by formula and the remaining \$28,633,154 to assist with project overdrafts.

Table 2 - ROADSIDE ENVIRONMENTAL

DIVISION	ORIGINAL ALLOCATION	SUPPLEMENTAL ALLOCATION	TOTAL ALLCOATION
1	2,746,226	3,666,944	6,413,170
2	2,408,853	4,168,027	6,576,880
3	2,630,958	5,705,070	8,336,028
4	3,698,516	5,872,370	9,570,886
5	3,685,696	8,761,564	12,447,260
6	3,049,196	6,044,095	9,093,291
7	2,945,978	7,473,008	10,418,986
8	2,458,101	3,605,057	6,063,158
9	2,324,681	2,538,344	4,863,025
10	3,188,390	7,360,747	10,549,137
11	2,353,577	2,569,896	4,923,473
12	2,977,122	4,880,782	7,857,904
13	2,856,895	4,758,525	7,615,420
14	3,117,311	5,387,225	8,504,536
Subtotal	\$40,441,500	\$72,791,654	\$113,233,154
Asset Maintenance & Operations Emergencies Research and Development	4,500,000	800,000	5,300,000
State and Federal Obligation		200,000	200,000
Subtotal	\$4,500,000	\$1,000,000	\$5,500,000
Grand Total	\$44,941,500	\$73,791,654	\$118,733,154

#### SCHEDULE III - CONTRACT RESURFACING

In addition to the original allocations listed on Page 1, per appropriated amounts provided in House Bill 100, along with previous year's undistributed funds, and a \$27,120,554 transfer from General Maintenance Reserve, \$315,671,722 in Contract Resurfacing funds is available for distribution. In addition to this amount, it is recommended to cash flow an additional \$43,739,529 resulting in a total of \$359,411,251 available for distribution. Of the total, it is recommended to distribute \$4,490,000 to Asset Maintenance and Operations, \$244,835,000 by formula, and \$110,086,251 to assist with project overdrafts.

Table 3 - CONTRACT RESURFACING

Division	Original Allocation	Supplemental Allocation	Total Allocation
1	14,474,479	16,154,759	30,629,238
2	15,802,933	50,834,210	66,637,143
3	17,405,941	40,365,525	57,771,466
4	19,018,269	25,915,823	44,934,092
5	24,055,297	32,884,825	56,940,122
6	13,177,241	24,825,725	38,002,966
7	18,014,446	25,446,353	43,460,799
8	19,181,946	24,216,966	43,398,912
9	11,802,332	24,006,327	35,808,659
10	16,335,572	22,226,820	38,562,392
11	12,653,164	16,404,635	29,057,799
12	14,510,420	18,353,386	32,863,806
13	14,814,992	17,683,770	32,498,762
14	14,377,968	15,602,127	29,980,095
Subtotal	\$225,625,000	\$354,921,251	\$580,546,251
Asset Maintenance & Operations Emergencies	50,000	4,490,000	4,540,000
Research and Development			
State and Federal Obligation			
Subtotal	\$50,000	\$4,490,000	\$4,540,000
Grand Total	\$225,675,000	\$359,411,251	\$585,086,251

#### **SCHEDULE IV - PAVEMENT PRESERVATION**

In addition to the original allocations listed on Page 1, \$51,665,026 in additional funding is available for distribution. It is recommended to distribute \$39,375,000 by formula and \$12,290,026 to assist with project overdrafts.

**Table 4 - PAVEMENT PRESERVATION** 

Division	Original Allocation	Supplemental Allocation	Total Allocation
1	2,027,132	2,237,867	4,264,999
2	2,019,550	2,229,481	4,249,031
3	2,377,012	4,499,555	6,876,567
4	3,046,303	3,665,755	6,712,058
5	2,429,807	3,398,404	5,828,211
6	2,699,580	3,816,582	6,516,162
7	2,350,400	2,835,406	5,185,806
8	2,948,580	5,896,436	8,845,016
9	2,585,049	3,922,303	6,507,352
10	2,106,581	2,370,512	4,477,093
11	3,363,046	3,730,142	7,093,188
12	2,633,805	4,960,036	7,593,841
13	2,391,199	2,645,465	5,036,664
14	2,646,956	5,457,082	8,104,038
Total	\$35,625,000	\$51,665,026	\$87,290,026

#### SCHEDULE V - BRIDGE PROGRAM

In addition to the original allocations listed on Page 1, \$118,532,146 in additional funding is available for distribution. It is recommended to distribute \$36,750,000 to the Divisions by formula, \$55,125,000 will be distributed to fund construction costs for FY 2020 bridge projects as well as preliminary engineering cost for future bridge projects on the Primary system, and \$26,657,146 to assist with project overdrafts.

Table 5 - BRIDGE PROGRAM

Division	Original Allocation	Supplemental Allocation	Total Allocation
1	2,058,312	2,313,515	4,371,827
2	2,219,204	2,422,738	4,641,942
3	2,188,345	5,994,271	8,182,616
4	2,145,397	4,101,381	6,246,778
5	2,181,105	4,705,437	6,886,542
6	1,973,107	4,169,170	6,142,277
7	2,758,350	3,122,682	5,881,032
8	2,079,219	11,082,020	13,161,239
9	2,163,093	4,632,153	6,795,246
10	2,106,856	2,276,883	4,383,739
11	3,052,080	3,831,409	6,883,489
12	2,409,583	2,669,897	5,079,480
13	3,237,146	3,767,099	7,004,245
14	2,678,203	8,318,491	10,996,694
Subtotal	\$33,250,000	\$63,407,146	\$96,657,146
Statewide	49,875,000	55,125,000	105,000,000
Grand Total	\$83,125,000	\$118,532,146	\$201,657,146

#### **SCHEDULE VI – BRIDGE PRESERVATION**

In addition to the original allocations listed on Page 1, \$40,542,637 in additional funding is available for distribution. It is recommended to distribute \$19,687,500 to the Divisions by formula, \$19,687,500 for high value bridge preservation projects, and \$1,167,637 to assist with project overdrafts.

Table 6 - BRIDGE PRESERVATION

Division	Original Allocation	Supplemental Allocation	Total Allocation
1	1,297,073	1,422,285	2,719,358
2	1,083,576	1,176,527	2,260,103
3	1,309,813	1,647,669	2,957,482
4	1,260,829	1,413,603	2,674,432
5	1,572,079	1,762,566	3,334,645
6	951,134	1,066,382	2,017,516
7	1,298,159	1,455,455	2,753,614
8	1,101,389	1,334,635	2,436,024
9	1,073,734	1,203,837	2,277,571
10	1,433,398	1,607,081	3,040,479
11	1,205,042	1,936,688	3,141,730
12	1,170,289	1,312,091	2,482,380
13	1,607,108	1,891,882	3,498,990
14	1,448,877	1,624,436	3,073,313
Subtotal	\$17,812,500	20,855,137	\$38,667,637
Statewide	17,812,500	19,687,500	37,500,000
Grand Total	\$35,625,000	\$40,542,637	\$76,167,637

#### January 23, 2020

MEMORANDUM TO: Board of Transportation

FROM: Transportation Planning Division

SUBJECT: Submission of the Graham County Comprehensive Transportation Plan for

Mutual Adoption by the Board of Transportation

The Transportation Planning Division has worked cooperatively with Graham County on amendments to their Comprehensive Transportation Plan (CTP). The plan was adopted by the Graham County on December 3, 2019, the Town of Lake Santeetlah on December 10, 2019, the Town of Fontana Dam on December 18, 2019, and the Town of Robbinsville on January 8, 2020. It was endorsed by the Southwestern RPO on January 27, 2020.

The plan is based on an analysis of existing and projected travel and land use, public involvement and field investigations of recommended improvements. It is located on the web at:

https://connect.ncdot.gov/projects/planning/Pages/CTP-Details.aspx?study id= Graham County

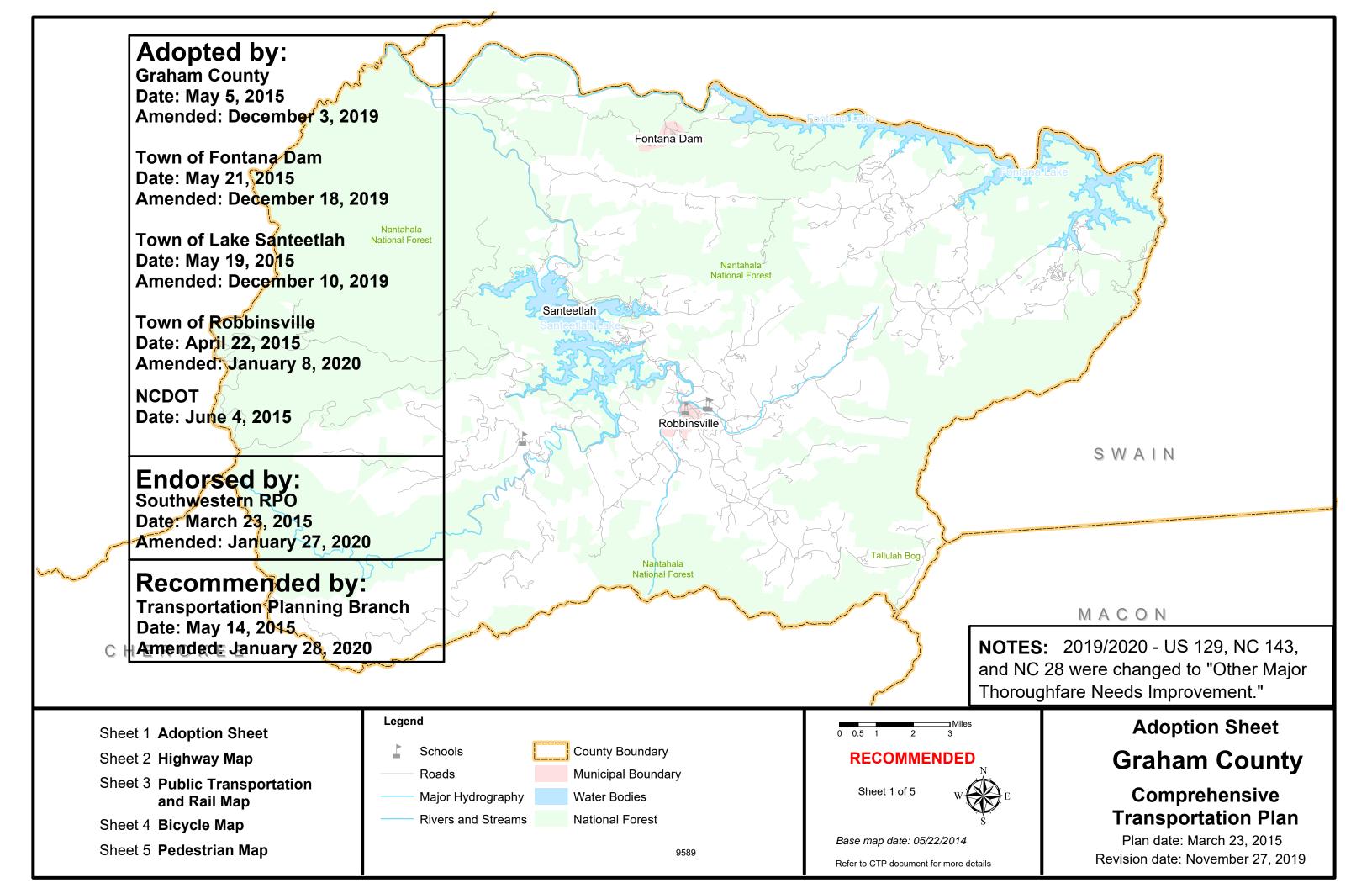
The Transportation Planning Division recommends the mutual adoption of the amended Graham County Comprehensive Transportation Plan as shown on the attached map, with a recommendation date of January 28, 2020.

Sincerely,

Jamal Alavi, P.E.

Director, Transportation Planning Division

Attachment



#### January 23, 2020

MEMORANDUM TO: Board of Transportation

FROM: Transportation Planning Division

SUBJECT: Submission of the Gaston-Cleveland-Lincoln Metropolitan Planning

Organization Comprehensive Transportation Plan for Mutual Adoption by

the Board of Transportation

The Transportation Planning Division has worked cooperatively with the Gaston-Cleveland-Lincoln Metropolitan Planning Organization (GCLMPO) on amendments to their Comprehensive Transportation Plan (CTP). The plan was adopted by the GCLMPO on March 28, 2019.

The plan is based on an analysis of existing and projected travel and land use, public involvement and field investigations of recommended improvements. It is located on the web at:

https://connect.ncdot.gov/projects/planning/Pages/CTP-Details.aspx?study\_id= Gaston-Cleveland-Lincoln

The Transportation Planning Division recommends the mutual adoption of the amended GCLMPO Comprehensive Transportation Plan as shown on the attached map, with a recommendation date of January 13, 2020.

Sincerely,

Jamal Alavi, P.E.

Director, Transportation Planning Division

Attachment

### Adopted by:

Gaston-Cleveland-Lincoln MPO

Date: December 7, 2016

Amended Date: June 28, 2018 Amended Date (2): March 28, 2019

Casar

#### **NCDOT**

Date: March 9, 2017

Amended Date: January 10, 2019

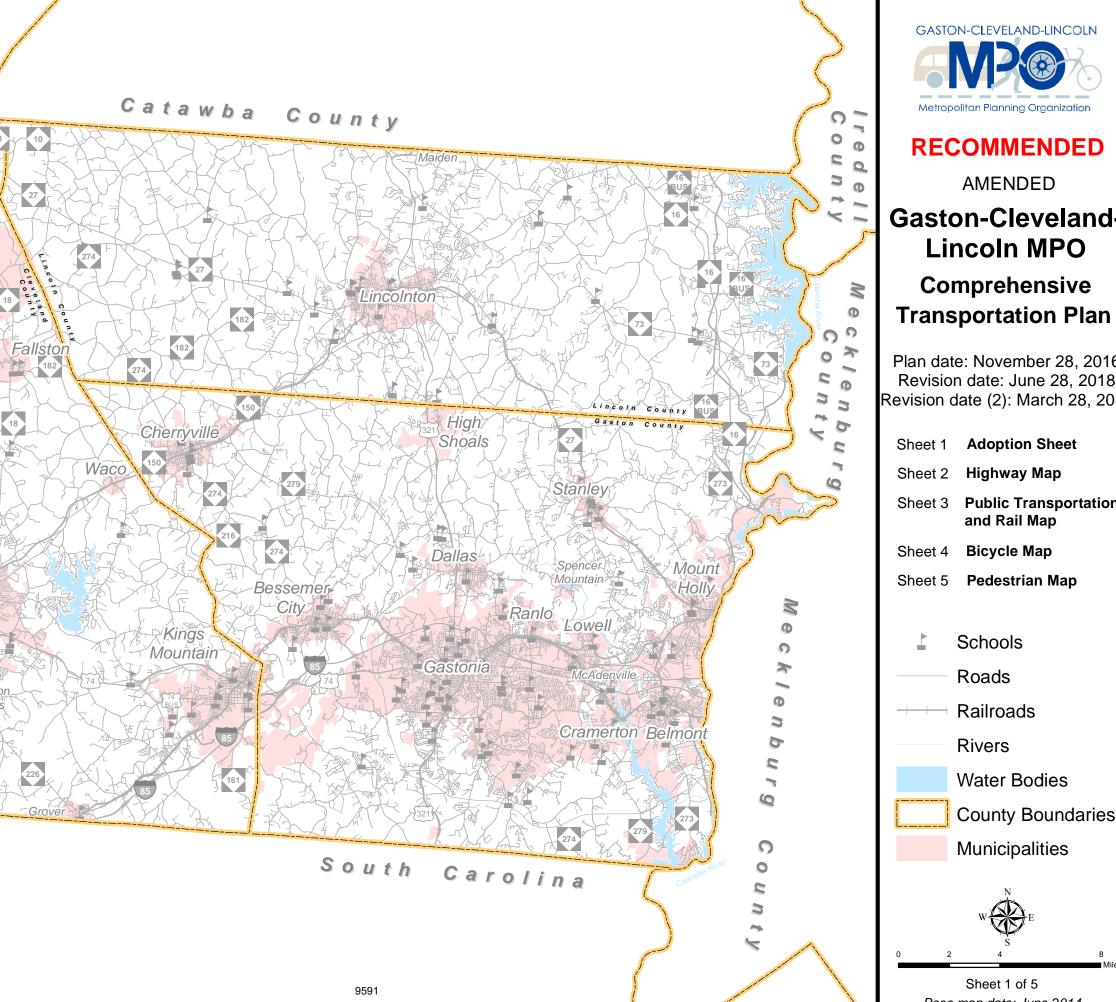
Amended Date (2):

## Recommended by:

Transportation Planning Division 482 Date: February 13, 2017 Amended Date: December 7, 2018 Amended Date (2): January 13, 2020

2018: This CTP has been amended to reflect changes to the highway, bicycle, and pedestrian maps in Refer to the Summary of Amendments dated June 28, 2018 and the CTP Maps for further detail.

2019 This CTP has been amended to reflect changes to the highway, public transportation& rail, bicycle, and pedestrian maps. Refer to the Summary of Amendments dated March 28, 2019 and the CTP Maps for further detail.





#### RECOMMENDED

**AMENDED** 

### **Gaston-Cleveland-**Lincoln MPO Comprehensive

Plan date: November 28, 2016 Revision date: June 28, 2018 Revision date (2): March 28, 2019

**Adoption Sheet** Sheet 1

Highway Map

Sheet 3 **Public Transportation** 

and Rail Map

**Bicycle Map** Sheet 4

Sheet 5 **Pedestrian Map** 

Schools

Roads

Railroads

Rivers

**Water Bodies** 

**County Boundaries** 

Municipalities



Sheet 1 of 5 Base map date: June 2014

#### NORTH CAROLINA BOARD OF TRANSPORTATION

There will be no Item V submitted to the Board for approval at the February 6, 2020, Board meeting.

#### **Committee Reports**

**Highway Committee** – Committee Chairman Tarleton provided a summary of the committee's meeting topics that included a presentation by Kevin Lacy, PE, CPM, State Engineer on the Department's Tourist Oriented Directional Signs (TODS) program. Mr. Joey Hopkins, PE, Division Engineer, Division 5 shared a Project Spotlight on the I-440 project in Wake County.

**Multi-Modal Committee** – Committee Vice Chairman Clarke provided a summary of the committee's meeting topics, which included funding Items for the Public Transportation Division (PTD), Ferry and Aviation. Julie White, Deputy Secretary, provided a Multi-Modal Transportation Update. Leilani Paugh, Mitigation & Modeling Group Leader, provided a presentation on the Project ATLAS.

**FAST Committee** – Committee Chairman Lathrop provided a summary of the committee's meeting topics that included an update from Evan Rodewald, Chief Financial Officer (CFO), on the monthly cash and financial snapshot for the Department. Nastasha Earle-Young, Statewide Initiatives Engineer, and Alpesh Patel from Cambridge Systematics, Inc. provided a presentation on North Carolina (NC) Moves 2050. An Investment Calculator Demo presentation was also given by representatives from SAS.

Advanced Technologies Committee – Committee Vice Chairwoman Jordan provided a summary of the committee's meeting topics that included an overview presentation by John Hardin, Executive Director at the NC Department of Commerce, on the Office of Science, Technology and Innovation. . NC Division of Motor Vehicles (DMV) Commissioner Torre Jessup and Patt Talvanna, Talvanna Consulting, provided a presentation on the DMV Innovation Projects. Vice Chairwoman Jordan reviewed the NC-Transportation Innovation Council (NC-TIC) resolution that will come to the Board for approval at the March 5, 2020 Board meeting.

#### **Other Business**

The Chairman reminded members of the Board that the next Board meeting will be March 4 and 5, 2020 in Raleigh, NC.

#### Adjournment

There being no further business of the Board, Chairman Fox accepted a motion from Board Member Alford, seconded by Board Member Taft to adjourn the meeting at 9:36 am.

Chairman Fox

North Carolina Board of Transportation


muchael 5. fox

Attest:(

Secretary to the Board of Transportation

Dated this day \_

February 2020.





# North Carolina Department of Transportation Transportation Program Management Unit - Value Management Innovative Technologies and Products Awareness Report February 5<sup>th</sup>, 2020




#### PRODUCT HIGHLIGHT − Gratemaster TM



Type A model (standard) – image from ACF Environmental website

The Gratemaster<sup>™</sup> is a permanent inlet protection device designed to protect drainage structures from sediment and debris in post construction applications. It is listed on the Approved Products List as NP17-8000 and is produced by ACF Environmental. The Gratemaster<sup>™</sup> is composed of an adjustable aluminum frame and removable woven geotextile fabric insert. The Gratemaster's frame adjusts in 8" increments and comes in 5 different sizes. The geotextile fabric has a flow rate of 145 gpm/ft², and a maximum removal efficiency of up to 86%.

Additionally, pollution adsorbing "X-TEX" strips can be added for use in areas with contaminated stormwater runoff.



Type C model with X-TEX strips inside for areas with water borne pollutants – image from ACF Environmental Brochure

For more information, including sediment removal efficiency for various soil types and flow rates, please visit <a href="https://acfenvironmental.com/products/inlet-protection/drop-inlets/gratemaster/">https://acfenvironmental.com/products/inlet-protection/drop-inlets/gratemaster/</a>

#### PRODUCT INNOVATION – Tree Diaper®



Partially hydrated large size Tree Diaper®
– image from Tree Diaper® brochure

The Tree Diaper®, Advance Hydration System was developed by Zynnovation LLC, and is manufactured and distributed by ACF Environmental. It is listed on the Approved Products list as NP17-8014. The Tree Diaper® is made from agricultural-grade, super-absorbent polymers wrapped in geo-textile fabric, which are the same types of absorptive polymers used in common disposable diapers. The Tree Diaper®'s main advantages are sustained plant hydration, weed control, extreme temperature protection, erosion protection, and automatic recharging. The Tree Diaper® adsorbs water after precipitation events and slowly releases it over time as the surrounding soils dry out. This protects plants from extreme temperate fluctuations and reduces the costs

of maintaining newly installed plants. A special Version of the Tree Diaper® is made from pre-consumer recycled materials and is available upon request.



New rows of small Tree Diapers waiting to be hydrated – image from Tree Diaper® brochure

For more information, including different sizes and types of tree diapers, please visit: https://www.treediaper.com/products.cfm