

## WEDNESDAY, January 3, 2018

11:00AM -11:30AM

Audit Committee		Room 160
11:30AM – 1:00PM	BREAK	
1:00PM – 2:30PM	WORK SESSION – FULL BOARD ATTEND	ANCE ROOM 150
Six Disruptive Demographics	that will Change the US and NC Forever	Jim Johnson, Ph.D. University of North Carolina
Chief Financial Officer Update		Chairman Fox
Product Evaluation Awareness		Chairman Fox

#### 2:30PM - 2:40PM

## BREAK

## 2:40PM - 3:40PM

Highway Committee	Room 150
Multi-Modal Committee	EIC

#### 3:40PM – 3:50PM

BREAK

## 3:50PM - 5:00PM

Economic Development/Intergovernmental Relations (EDIR) Committee	Room 150
Funding Appropriations and Strategies (FAST) Committee	EIC

#### 5:00PM

## ADJOURN

## NORTH CAROLINA BOARD OF TRANSPORTATION MEETING

Call to	Order	Chairman Fox
Ethics	Statement	Chairman Fox
Approv	al of December 7, 2017 Board Meeting Minutes	Chairman Fox
<ul> <li>Approv</li> </ul>	val of December 6, 2017 Closed Session Meeting Minutes	Chairman Fox
Road a	nd Bridge Naming Honorary Designations	Chairman Fox
<ul> <li>Secreta</li> </ul>	Secretary Trogdon	
INFORMATION	AND DELEGATED AUTHORITY	
(Item C)	Award of Highway Construction Contracts from December 2017 Letting	
(Item D)	Award of Contracts to Private Firms for Engineering Services	
(Item E)	Funds for Secondary Road Improvement Projects – Highway Fund and Highway Trust Fund	

9:00AM

Approval of Funds for Division-wide Small Construction, Statewide Contingency, Public Access, and Economic Development (Item L) Approval of Funds for Specific Spot Safety Improvement Projects

NC Department of Environmental Quality Update

#### ACTION

(Item K)

(Item H)

## **Approval of Projects**

- (Item G) Additions, Abandonments, and Road Name Changes to State Secondary Road System Public Transportation Program (Item I)
  - - **Public Transportation** • (Item I-1A) •
      - (Item I-4) Aviation
    - North Carolina Highway Trust Funds
- Funds for Specific Federal-Aid Projects (Item M)
- Revisions to the 2016-2025 STIP (Item N)
- (Item O) **Municipal and Special Agreements**
- (Item R) Right of Way Resolutions and Ordinances

**Committee Reports** 

Other Business

Adjourn

Secretary Michael S. Regan

Chairman Fox

Location: Room 150

**Committee Chairs** 

Chairman Fox

Chairman Fox

#### PROJECTS LIST NORTH CAROLINA BOARD OF TRANSPORTATION RALEIGH, NORTH CAROLINA

## January 3-4, 2018

Delegated A	uthoritySecretary Trogdon
(Item C)	Award of Highway Construction Contracts from December 2017 Letting
(Item D)	Award of Contracts to Private Firms for Engineering Services
(Item E)	Funds for Secondary Road Improvement Projects – Highway Fund and Highway Trust Fund
(Item H)	Funds for Division-wide Small Construction, Statewide Contingency, Public Access, and Economic Development
(Item L)	Funds for Specific Spot Safety Improvement Projects
Action	Chairman Fox
(Item G)	Additions, Abandonments, and Road Name Changes to State Secondary Road System
(Item I)	Public Transportation Program(Item I-1)Public Transportation (No Item this month)(Item I-1A)Public Transportation(Item I-2)Rail Program (No Item this month)(Item I-3)Bicycle and Pedestrian (No Item this month)(Item I-4)Aviation
(Item J)	Specific State Funds for Construction Projects (Item K now replaces Item J)
(Item K)	North Carolina Highway Trust Funds
(Item M)	Funds for Specific Federal-Aid Projects
(Item N)	Revisions to the 2016-2025 STIP
(Item O)	Municipal and Special Agreements
(Item P)	Municipal Street System Changes (No Item this month)
(Item R)	Right of Way Resolutions and Ordinances
(Item S)	Maintenance Allocations (No Item this month)
(Item T)	Submission of Comprehensive Transportation Plans for Mutual Adoption by the Board of Transportation <b>(No Item this month)</b>
(Item V)	(No Item this month)

# **NCDOT Board of Transportation Agenda**

# **ITEM C**

# December 2017

According to Executive Order No. 2 and G.S. 143B-350(g), the Board is requested to concur with staff recommendations and delegate authority to the Secretary to award the following highway construction projects.

#### HIGHWAY LETTING NORTH CAROLINA DEPARTMENT OF TRANSPORTATION DIVISION OF HIGHWAYS RALEIGH N.C. DECEMBER 19, 2017 DIVISION 00002

C204014 46375.3.1 STATE FUNDED LENOIR R-5703

PROPOSAL LENGTH

5.815

MILES

TYPE OF WORK WIDENING, GRADING, DRAINAGE, PAVING & STRUCTURES. NC-148 (HARVEY PKWY) FROM NC-58 TO NC-11. LOCATION EST CONST PROGRESS .... FY-2018..18% OF BID FY-2019..36% OF BID FY-2020..26% OF BID FY-2021..18% OF BID FY-2022..02% OF BID **RPN 001** MBE GOAL 3.00 % 5 BIDDER(S) WBE GOAL 6.00% ESTIMATE 91,771,611.67 DATE AVAILABLE JAN 29 2018 INTER COMPLETION SEP 01 2021 COMPLETE ALL WORK EXCEPT PLANTING, REFORESTATION, OR PERMANENT VEGETATION ESTABLISHMENT FINAL COMPLETION FEB 28 2022 \$ TOTALS % DIFF BRANCH CIVIL INC ROANOKE, VA 73,528,585.00 -19.9 BARNHILL CONTRACTING COMPANY ROCKY MOUNT, NC 73,766,198.12 -19.6 S T WOOTEN CORPORATION WILSON, NC 78,396,288.11 -14.6 FLATIRON CONSTRUCTORS INC MORRISVILLE, NC 86,499,270.69 -5.7 W C ENGLISH INCORPORATED LYNCHBURG, VA 96,999,580.71 +5.7 C203991 45429.3.3 STPDA-0540(39) WAKE U-5315A, U-5315B

PROPOSAL LENGTH 0.492 MILES

TYPE OF WORK GRADING, DRAINAGE, PAVING, SIGNING, TOLL INFRASTR, & CULVRT.

LOCATION MORRISVILLE PKWY EXT FROM WEST OF HIGHCROFT DR TO EAST OF MILLS PARK DR IN CARY.

EST CONST PROGRESS FY-201835%	OF	BID
FY-201957%	OF	BID
FY-202008%	OF	BID

RPN 002 9 BIDDER(S) DBE GOAL

ESTIMATE 14,844,227.37

DATE AVAILABLE JAN 29 2018 INTER COMPLETION OCT 01 2019

OCT 01 2019 COMPLETE ALL WORK EXCEPT PLANTING, REFORESTATION, OR PERMANENT VEGETATION ESTABLISHMENT

12.00 %

JUN 03 2019 COMPLETE ALL WORK REQUIRED OF ITS/AET INFRASTRUCTURE ONE<br/>HUNDRED TWENTY (120) DAYS PRIOR TO PROJECT'S COMPLETION DATEFINAL COMPLETIONMAR 29 2020

\$ TOT.	ALS % DIFF
BARNHILL CONTRACTING COMPANY ROCKY MOUNT, NC 15,204,114	4.61 +2.4
FSC II LLC DBA FRED SMITH COMPANY RALEIGH, NC 15,717,50	0.00 +5.9
W C ENGLISH INCORPORATED LYNCHBURG, VA 16,961,40	7.55 +14.3
BRANCH CIVIL INC ROANOKE, VA 17,085,000	0.00 +15.1
D H GRIFFIN INFRASTRUCTURE LLC GREENSBORO, NC 17,117,03	0.58 +15.3
SULLIVAN EASTERN INC MORRISVILLE, NC 17,202,54	6.74 +15.9
S T WOOTEN CORPORATION WILSON, NC 17,448,280	6.62 +17.5
TRIANGLE GRADING & PAVING INC BURLINGTON, NC 17,551,01	7.58 +18.2
ZACHRY CONSTRUCTION CORPORATION SAN ANTONIO, TX 19,065,742	2.67 +28.4

### HIGHWAY LETTING NORTH CAROLINA DEPARTMENT OF TRANSPORTATION DIVISION OF HIGHWAYS RALEIGH N.C. DECEMBER 19, 2017 DIVISION 00006

C204093 41665.7A STATE FUNDED CUMBERLAND

PROPOSAL LENGTH 0.469 MILES

TYPE OF WORK GRADING, DRAINAGE, PAVING, AND STRUCTURES.

LOCATION BRIDGES #129, AND 130 ON I-95 BUS LOOP OVER US-301 AND BRIDGE #8 ON US-301 OVER I-95 BUS LOOP SBL.

EST CONST PROGRESS FY-201827%	OF	BID
FY-201965%	OF	BID
FY-202008%	OF	BID

RPN 003	4 BIDDER(S)	MBE GOAL	1.00 %	WBE GOAL 3.00%
			ESTIMATE	6,363,244.63
DATE AVAILABLE	MAR 15 2018			
INTER COMPLETION	OCT 01 2019 COMPLETE A PERMANENT VEGETATION			, REFORESTATION, OR
FINAL COMPLETION	MAR 29 2020			

	\$ TOTALS	% DIFF
S T WOOTEN CORPORATION WILSON, NC	4,895,444.27	-23.1
LEE CONSTRUCTION COMPANY OF THE CAROLINAS INC PINEVILLE, NC	5,248,869.03	-17.5
THE TARA GROUP OF LUMBERTON INC LUMBERTON, NC	5,636,076.27	-11.4
DANE CONSTRUCTION INC MOORESVILLE, NC	5,944,485.28	-6.6

C203989 46048.3.1 STATE FUNDED ROBESON B-5334

PROPOSAL LENGTH 0.123 MILES TYPE OF WORK GRADING, DRAINAGE, PAVING, AND STRUCTURE. LOCATION BRIDGE #78 OVER TENMILE BRANCH ON SR-2220 (LANE ROAD). EST CONST PROGRESS .... FY-2018..96% OF BID FY-2019...04% OF BID **RPN 004** 11 BIDDER(S) MBE GOAL 1.00 % WBE GOAL 3.00% ESTIMATE 623,906.79 DATE AVAILABLE JAN 29 2018 THRU MAR 15 2018 INTER COMPLETION COMPLETE ALL WORK EXCEPT PLANTING, REFORESTATION OR PERMANENT VEGETATION ESTABLISHMENT 165 DAYS AFTER START DATE FINAL COMPLETION 345 DAY(S) AFTER START DATE % DIFF \$ TOTALS THE TARA GROUP OF LUMBERTON INC LUMBERTON, NC 564,029.95 -9.6 SMITH-ROWE, LLC MOUNT AIRY, NC -2.5 608,048.76 S T WOOTEN CORPORATION WILSON, NC 614,338.47 -1.5 DANE CONSTRUCTION INC MOORESVILLE, NC 634,412.15 +1.7SANFORD CONTRACTORS INC LEMON SPRINGS, NC 665,500.00 +6.7PALMETTO INFRASTRUCTURE INC GREENVILLE, SC +7.2669,095.65 SLOAN CONSTRUCTION A DIVISION OF REEVES CONSTRUCTION COMPANY 696,991.95 +11.7 S & C CONSTRUCTION LLC WILMINGTON, NC +17.4732,386.77 EXTREME CONCRETE CUTTING OF GAFFNEY, LLC GAFFNEY, SC 758,436.65 +21.6DELLINGER, INC. MONROE, NC 760.865.21 +22.0LEE CONSTRUCTION COMPANY OF THE CAROLINAS INC PINEVILLE, NC 797,720.80 +27.9

#### HIGHWAY LETTING NORTH CAROLINA DEPARTMENT OF TRANSPORTATION DIVISION OF HIGHWAYS RALEIGH N.C. DECEMBER 19, 2017 DIVISION 00007

C203676 42841.3.2 STATE FUNDED ALAMANCE B-5239

PROPOSAL LENGTH 0.281 MILES

TYPE OF WORK GRADING, DRAINAGE, PAVING, AND STRUCTURES.

LOCATION BRIDGE #126 OVER MILL RACE AND BRIDGE #119 OVER HAW RIVER ON NC-87.

	EST CONST PRC	FY-2	201827% OF 201965% OF 202008% OF	BID
RPN 005	4 BIDDER(S)	MBE GOAL	2.00 %	WBE GOAL 3.00%
			ESTIMA	TE 4,775,809.67
DATE AVAILABLE	MAR 15 2018			
INTER COMPLETION	OCT 01 2019 COMPLETE PERMANENT VEGETATIO			NG, REFORESTATION OR
FINAL COMPLETION	MAR 29 2020			

\$ TOTAL	S % DIFF
DANE CONSTRUCTION INC MOORESVILLE, NC 4,786,122.2	.7 +0.2
SMITH-ROWE, LLC MOUNTAIRY, NC 5,247,495.3	5 +9.9
ENGLISH CONSTRUCTION CO INC LYNCHBURG, VA 5,823,292.4	6 +21.9
CROWDER CONSTRUCTION COMPANY CHARLOTTE, NC 5,999,008.4	-7 +25.6

C203994 44378.3.1 STATE FUNDED CABARRUS U-5806

PROPOSAL LENGTH 0.434 MILES

TYPE OF WORK GRADING, DRAINAGE, PAVING, SIGNALS, AND STRUCTURES.

LOCATION INTERSECTION OF SR-2894 (CONCORD MILLS BOULEVARD) AND ENTRANCE #1 KINGS GRANT PAVILION.

EST CONST PROGRESS FY-201812%	OF	BID
FY-201957%	OF	BID
FY-202031%	OF	BID

RPN 006	5 BIDDER(S)	MBE GOAL	3.00 %	WBE GOAL 3.00%	
			ESTIMAT	E 10,931,140.12	
DATE AVAILABLE	MAY 01 2018				
INTER COMPLETION	JUN 15 2020 COMPLETE PERMANENT VEGETATIO			NG, REFORESTATION OR	
	OCT 31 2019 COMPLETE	ALL WORK RE	QUIRED OF F	PHASE III, STEPS #1 THRU #	<b>#</b> 8
FINAL COMPLETION	DEC 12 2020				
				\$ TOTALS	% DIFF
BLYTHE DEVELOPMENT	CO. CHARLOTTE, NC			10,216,654.70	-6.5
BLYTHE CONSTRUCTION INC CHARLOTTE, NC 12,216,176.76				+11.8	
SEALAND CONTRACTORS CORP CHARLOTTE, NC			12,487,187.17	+14.2	
DANE CONSTRUCTION INC MOORESVILLE, NC			13,071,880.19	+19.6	
SLOAN CONSTRUCTION	NA DIVISION OF REEVES C	CONSTRUCTION	N COMPANY	13,520,225.18	+23.7

C203990 46106.3.1 STATE FUNDED ALEXANDER B-5391

PROPOSAL LENGTH 0.159 MILES

TYPE OF WORK GRADING, DRAINAGE, PAVING, AND STRUCTURE.

LOCATION BRIDGE #139 OVER GLADE CREEK ON SR-1609 (COUNTRY HOME ROAD).

#### EST CONST PROGRESS.... FY-2018..87% OF BID FY-2019..13% OF BID

RPN 007	6 BIDDER(S)	MBE GOAL	2.00 %	WBE GOAL 2.00%	
			ESTIN	MATE 717,139.47	
DATE AVAILABLE	JAN 29 2018 THRU APR 0	1 2018			
INTER COMPLETION	COMPLETE ALL WORK EX VEGETATION ESTABLISH			STATION OR PERMANENT ART DATE	
FINAL COMPLETION	375 DAY(S) AFTER START	DATE			
				\$ TOTALS	% DIFF
R.E. BURNS & SONS CO	., INC. STATESVILLE, NC			622,113.30	-13.3
DANE CONSTRUCTION	INC MOORESVILLE, NC			680,863.53	-5.1
SMITH-ROWE, LLC MOU	JNT AIRY, NC			694,989.34	-3.1
JAMES R VANNOY & SO	NS CONSTRUCTION COMP	ANY INC JEFF	ERSON, NC	725,732.70	+1.2
EXTREME CONCRETE C	UTTING OF GAFFNEY, LLC	GAFFNEY, S	0	791,632.70	+10.4
NHM CONSTRUCTORS,	LLC ASHEVILLE, NC			980,780.99	+36.8

C203986 38376.3.1 STATE FUNDED CHEROKEE B-4462

PROPOSAL LENGTH 0.137 MILES TYPE OF WORK GRADING, DRAINAGE, PAVING, AND STRUCTURE. LOCATION BRIDGE #148 OVER PERSIMMON CREEK ON SR-1127 (BELL HILL RD). EST CONST PROGRESS .... FY-2018..96% OF BID FY-2019...04% OF BID **RPN 008** 7 BIDDER(S) MBE GOAL 2.00 % WBE GOAL 3.00% ESTIMATE 856,503.28 DATE AVAILABLE JAN 29 2018 THRU MAY 01 2018 INTER COMPLETION COMPLETE ALL WORK EXCEPT PLANTING, REFORESTATION, OR PERMANENT VEGETATION ESTABLISHMENT 165 DAYS AFTER START DATE FINAL COMPLETION 345 DAY(S) AFTER START DATE % DIFF \$ TOTALS OWLE CONSTRUCTION LLC WHITTIER, NC 790,093.00 -7.8 BUCKEYE BRIDGE LLC CANTON, NC +0.6 861,389.67 WRIGHT BROTHERS CONSTRUCTION COMPANY INC CHARLESTON, TN 868,992.70 +1.5NHM CONSTRUCTORS, LLC ASHEVILLE, NC 893,178.64 +4.3DANE CONSTRUCTION INC MOORESVILLE, NC 900,540.66 +5.1 SIMPSON CONSTRUCTION CO., INC. CLEVELAND, TN 927,711.20 +8.3EXTREME CONCRETE CUTTING OF GAFFNEY, LLC GAFFNEY, SC 1,000,483.84 +16.8

ESTIMATE TOTAL130,883,583.00LETTING TOTAL110,607,157.10-15.5

#### NCDOT January 2018 Board of Transportation Agenda

According to Executive Order No. 2 and G. S. 143B-350 (g) the Board is requested to concur with staff recommendations and delegate authority to the Secretary to award contracts to private firms for engineering services.

#### **Professional Services Management**

#### **Chief Operating Officer**

#### **Chief Engineer**

## Divisions

#### **Divisions 1-4 and 6**

The following are supplemental contracts to previous contracts approved by the Board with the same engineering firms. These supplemental contracts were necessary due to approved additional work that was unknown at the inception and is required of the firms to complete the project. Our staff has completed the actions in accordance with the policies and procedures adopted by the Board on May 7, 2009. This is for information only.

2015 Eastern Region Highway Divisions (Divisions 1.

#### DIVISIONS 1-4 and 6

Description of Work:

Description of Work.	
	2, 3, 4, and 6) Planning and Design LSC
Firm:	CDM Smith Inc, Atlanta, GA
Original Engineering Fee:	\$3,000,000.00
Previous Supplemental Fee:	\$3,000,000.00
Supplemental Fee:	\$2,000,000.00
SPSF Utilization:	Carolina Land Acquisitions Inc
	1% / \$20,000.00
SPSF Utilization:	Environmental Services Inc
	3% / \$60,000.00
DBE/MBE/SPSF Utilization:	Simpson Engineers & Associates PC
	3% / \$60,000.00
DBE/WBE/SPSF Utilization:	Morton & Morton Design Services PLLC
	1% / \$20,000.00
SPSF Utilization:	Summit Design and Engineering Services, PLLC
	15% / \$300,000.00
DBE/SPSF Utilization:	MI Engineering PLLC
	5% / \$100,000.00

Description of Work:

Firm: Original Engineering Fee: Previous Supplemental Fee: Supplemental Fee: DBE/WBE/SPSF Utilization:

SPSF Utilization:

DBE/WBE/SPSF Utilization:

DBE/MBE/SPSF Utilization:

DBE/WBE/SPSF Utilization:

Description of work:

Firm:

Original Engineering Fee: Previous Supplemental Fee: Supplemental Fee: DBE/MBE/SPSF Utilization:

Description of Work:

Firm: Original Engineering Fee: Previous Supplemental Fee: Supplemental Fee: DBE/WBE/SPSF Utilization:

SPSF Utilization:

DBE/WBE/SPSF Utilization:

DBE/MBE/SPSF Utilization:

DBE/WBE/SPSF Utilization:

**DBE/SPSF** Utilization:

2015 Eastern Region Highway Divisions (Divisions 1, 2, 3, 4, and 6) Planning and Design LSC Rummel Klepper & Kahl LLP, Raleigh, NC \$3,000,000.00 \$6,000,000.00 \$3,000,000.00 Falcon Engineering Inc 4% / \$120,000.00 Ramey Kemp & Associates, Inc. 1% / \$30,000.00 New South Associates Inc. 1% / \$30.000.00 MM/I and Associates LLC 1% / \$30,000.00 CH Engineering PLLC 2% / \$60,000.00

2015 Eastern Region Highway Divisions (Divisions 1, 2, 3, 4, and 6) Planning and Design LSC SEPI Engineering & Construction Inc., Raleigh, NC \$3,000,000.00 \$6,000,000.00 \$2,000,000.00 Neighborhood Solutions LLC 2% / \$40,000.00

2015 Eastern Region Highway Divisions (Divisions 1, 2, 3, 4, and 6) Planning and Design LSC Stantec Consulting Services Inc, Raleigh, NC \$3,000,000.00 \$5,000,000.00 \$4,000,000.00 Falcon Engineering Inc 2% / \$80.000.00 Patriot Transportation Engineering PLLC 1% / \$40.000.00 Anne Morris and Associates, LLC 1% / \$40,000.00 Mekuria Engineering, Inc 1% / \$40,000.00 Wetherill Engineering, Inc. 2% / \$80,000.00 **MI Engineering PLLC** 2% / \$80,000.00

Description of Work:	2015 Eastern Region Highway Divisions (Divisions 1,
	2, 3, 4, and 6) Planning and Design LSC
Firm:	VHB Engineering NC, P.C., Watertown, MA
Original Engineering Fee:	\$3,000,000.00
Previous Supplemental Fee:	\$6,000,000.00
Supplemental Fee:	\$2,000,000.00
SPSF Utilization:	Commonwealth Heritage Group Inc
	1% / \$20,000.00
DBE/WBE/SPSF Utilization:	Falcon Engineering Inc
	3% / \$60,000.00
DBE/SPSF Utilization:	MI Engineering PLLC
	5% / \$100,000.00
SPSF Utilization:	Calyx Engineers and Consultants Inc
	6% / \$120,000.00
SPSF Utilization:	Sungate Design Group PA
	5% / \$100,000.00
SPSF Utilization:	TGS Engineers
	6% / \$120,000.00

#### **Divisions 10-14**

The following are supplemental contracts to previous contracts approved by the Board with the same engineering firms. These supplemental contracts were necessary due to approved additional work that was unknown at the inception and is required of the firms to complete the project. Our staff has completed the actions in accordance with the policies and procedures adopted by the Board on May 7, 2009. This is for information only.

#### **DIVISIONS 10-14**

Description of work:

Firm: Original Engineering Fee: Previous Supplemental Fee: Supplemental Fee: SPSF Utilization:

Description of work:

Firm: Original Engineering Fee: Previous Supplemental Fee: Supplemental Fee: SPSF Utilization:

DBE/WBE/SPSF Utilization:

DBE/WBE/SPSF Utilization:

DBE/WBE/SPSF Utilization:

2015 Western Region Highway Divisions (Divisions 10,11,12,13,14) Planning and Design LSC TGS Engineers, Shelby, NC \$3,000,000.00 \$5,000,000.00 \$2,000,000.00 100%

2015 Western Region Highway Divisions (Divisions 10,11,12,13,14) Planning and Design LSC WSP USA Inc, Raleigh, NC \$3,000,000.00 \$2,000,000.00 Commonwealth Heritage Group Inc 5% / \$100,000.00 Chipley Consulting LLC 5% / \$100,000.00 Falcon Engineering Inc 5% / \$100,000.00 Morton & Morton Design Services PLLC 3% / \$60,000.00

## **Highway Operations**

#### **Transportation Asset Analytics**

The following is a supplemental contract to a previous contract approved by the Board with the same engineering firm. This supplemental contract was necessary due to approved additional work that was unknown at the inception and is required of the firm to complete the project. Our staff has completed the actions in accordance with the policies and procedures adopted by the Board on May 7, 2009. This is for information only.

#### STATEWIDE

Description of work:	GIS/Engineering Technician and GIS Analysis Services in Support of the Attribution of the NCDOT Linear Referencing System with Roadway Characteristics Data, Field Data Collection, Roadway Characteristics Data Validation, and Creation of Mapping Products.
Firm:	Arcadis G&M of North Carolina, Inc., Raleigh, NC
Original Engineering Fee:	\$500,000.00
Supplemental Fee:	\$100,000.00
SPSF Utilization:	0%

## **Technical Services**

#### **Environmental Analysis – Human Environment**

The following are supplemental contracts to previous contracts approved by the Board with the same engineering firms. These supplemental contracts were necessary due to approved additional work that was unknown at the inception and is required of the firms to complete the project. Our staff has completed the actions in accordance with the policies and procedures adopted by the Board on May 7, 2009. This is for information only.

#### STATEWIDE

Description of work:

Firm: Original Engineering Fee: Supplemental Fee: DBE/WBE/SPSF Utilization:

Description of work:

Firm: Original Engineering Fee: Supplemental Fee: SPSF Utilization: 2015 Historic Architectural and Landscape Analyses LSC MdM Historical Consultants Inc, Durham, NC \$300,000.00 \$200,000.00 100%

2015 Historic Architectural and Landscape Analyses LSC Calyx Engineers and Consultants Inc, Raleigh, NC \$300,000.00 \$100,000.00 100%

January 4, 2018

Description of work:2015 Historic Architectural and Landscape Analyses<br/>LSCFirm:Mattson, Alexander and Associates, Inc., Charlotte,<br/>NCOriginal Engineering Fee:\$500,000.00Supplemental Fee:\$100,000.00DBE/WBE/SPSF Utilization:100%

#### **Environmental Analysis – Human Environment**

The following are supplemental contracts to previous contracts approved by the Board with the same engineering firms. These supplemental contracts were necessary due to approved additional work that was unknown at the inception and is required of the firms to complete the project. Our staff has completed the actions in accordance with the policies and procedures adopted by the Board on May 7, 2009. This is for information only.

#### STATEWIDE

Description of Work:

Firm: Original Engineering Fee: Supplemental Fee: SPSF Utilization:

Description of Work:

Firm: Maximum Engineering Fee: Supplemental Fee: SPSF Utilization :

Description of Work:

Firm: Maximum Engineering Fee: Supplemental Fee: SPSF Utilization: 2017 Traffic Noise Analysis and Air Quality Analysis Services Statewide LSC Rummel Klepper & Kahl LLP, Raleigh, NC \$200,000.00 \$200,000.00 0%

2017 Traffic Noise Analysis and Air Quality Analysis Services Statewide LSC Kimley-Horn & Associates, Inc, Raleigh, NC \$200,000.00 \$200,000.00 0%

2017 Traffic Noise Analysis and Air Quality Analysis Services Statewide LSC Atkins North America Inc, Raleigh, NC \$200,000.00 \$200,000.00 0%

#### **Roadway Design**

The following is a supplemental contract to a previous contract approved by the Board with the same engineering firm. This supplemental contract was necessary due to approved additional work that was unknown at the inception and is required of the firm to complete the project. Our staff has completed the actions in accordance with the policies and procedures adopted by the Board on May 7, 2009. This is for information only.

DIVISION 12	
Project:	50133.1.FS1 (I-5716) Catawba County
	I-40 and SR 1007 (Lenoir Rhyne Boulevard)
	Interchange
Scope of Work:	Preparation of Environmental Documents, Natural
	Systems Surveys, Public Involvement, Community
	Impact Assessments, Preliminary Hydraulic Studies
	and Preliminary Roadway Design
Estimated Construction Cost:	\$6,500,000.00
Firm:	A. Morton Thomas & Associates Inc, Raleigh, NC
Original Engineering Fee:	\$200,000.00
Supplemental Fee:	\$450,000.00
Supplemental Work:	Development of R/W and Final Plans
SPSF Utilization:	Sungate Design Group PA
	5% / \$22,500.00
DBE/WBE/SPSF Utilization:	Planning Communities, LLC
	20% / \$90,000.00
SPSF Utilization:	EEE Consulting Inc
	10% / \$45,000.00

## **Turnpike Authority**

The following is a supplemental contract to a previous contract approved by the Board with the same engineering firm. This supplemental contract was necessary due to approved additional work that was unknown at the inception and is required of the firm to complete the project. Our staff has completed the actions in accordance with the policies and procedures adopted by the Board on May 7, 2009. This is for information only.

#### STATEWIDE

Description of Work:	Continued Support on Triangle Expressway and Monroe Expressway, as well as other proposed projects
Firm: Original Engineering Fee:	PFM Financial Advisors LLC, Philadelphia, PA \$1,050,000.00
Previous Supplemental Fee:	\$2,471,400.00
Supplemental Fee: SPSF Utilization:	\$100,000.00 and one (1) year time extension 0%
	070

#### NCDOT January 2018 BOARD OF TRANSPORTATION AGENDA Secondary Road Improvement Projects (Highway and Trust Funds)

According to G.S. 143B-350(g), the Board is requested to concur with staff recommendations and delegate authority to the Secretary to approve funds for Secondary Road Improvement projects

Div / County	SR No. / Road Name	Description	Amount
Div 7 Guilford	Various Routes	Upgrades to Minimum Standards for Addition for Pre-1975 Non- System roads for addition to Secondary Road System Establish Funds WBS 7C.041260	\$100,000.00
Div 7 Guilford	Countywide	Countywide Survey Plans and R/W Signatures for Secondary Roads Increase Funds WBS 7C.041038	\$179,951.20
Div 7 Guilford	SR 1818 (Johnson St) / SR 1850 (Sandy Ridge Rd)	Intersection re-alignment and installation of a traffic signal Increase Funds WBS 47725	\$100,000.00
Div 7 Guilford	SR 1298 Rocky Valley Road	Grade, Drain, Base & Pave Establish Funds WBS 7C.041261	\$90,000.00

#### **Project Closings:**

Div / County	SR No. / Road Name	Description	Amount
Div 7 Rockingham	SR1926 Chilton Road	Grade Drain Base & Pave Project Complete Increase Funds & Close WBS 7C.079224	\$9,965.54

#### NCDOT January 2018 BOARD OF TRANSPORTATION AGENDA Secondary Road Improvement Projects (Highway and Trust Funds)

## **Project Deletions:**

Div / County	SR No. / Road Name	Description	Amount
Div 2	SR 1100	Grade Drain Base & Pave	
Craven	Catfish Lake	Unable to obtain R/W	(\$24,165.76)
	Road	Decrease Funds & Close	(\$24,105.70)
		WBS 2C.025080	
Div 2	SR 1105	Grade Drain Base & Pave	
Jones	Catfish Lake	Unable to obtain R/W	(\$12,000.00)
	Road	Decrease Funds & Close	(\$12,000.00)
		WBS 2C.052043	
Div 7		Grade, Drain, Base & Pave	
Caswell		Driveway	
	VFD Substation	Project Funded by another source	(\$8,703.30)
		Decrease Funds & Close	
		WBS 7C.017085	
Div 7		Realignment of left turn lanes	
Guilford	SR 2630/NC-150	Project Eliminated	(\$279,951.20)
		Decrease Funds & Close	(ψ210,001.20)
		WBS 7C.041238	

## Item E Summary:

2	Projects to Establish Funds	\$190,000.00
2	Projects to Increase Funds	\$279,951.20
1	Projects to Increase and Close	\$9,965.54
4	Projects Deletions	(\$324,820.26)

## NCDOT January 2018 Board of Transportation Agenda

## **Road Additions:**

County	Pet. No.	Length (Miles)	Description	Date of Report
Division 3 New Hanover	51506	0.15	Ashley Park at Georgetown Subdivision Brascote Lane	12/6/17
Onslow	51507	0.25 0.11	<b>Sudden Ridge Subdivision</b> Ridgepath Lane Pineflat Way	11/21/17
Onslow	51508	0.05	Brookstone Lakes Subdivision Brookside Court	11/14/17
Pender	51509	0.06	<b>Greenway Plantation Subdivision</b> Doral Drive, SR 1693 Ext.	11/14/17
Sampson	51510	0.14	Liberty Ridge Subdivision Liberty Lane	12/5/17
<b>Division 5</b> Wake	51511	0.20	<b>The Enclave at Falls Lake Subdivision</b> Blue Haven Court	12/4/17
<b>Division 7</b> Alamance	51512	0.30 0.17 0.07 0.08 0.14	Autumn Trace Subdivision Perrin Drive Northrup Drive, SR 2647 Ext. Collonade Court Cleburne Court Stovall Drive, SR 2649 Ext.	9/18/17
Alamance	51513	0.46	Hopewood Meadow Subdivision Cypress Drive	9/23/17
Guilford	51514	0.25	Bentridge Forest Subdivision Bentridge Forest Drive	7/14/17
Guilford	51515	0.12 0.40	<b>Greenbriar Estates Subdivision</b> Hollow Hill Road Larchwood Drive	10/24/17
Guilford	51516	0.24 0.20	<b>Hidden Farm Subdivision</b> East Hiddenbrooke Drive Hidden Farm Road	3/22/16

#### NCDOT January 2018 Board of Transportation Agenda

#### **Road Additions:**

County	Pet. No.	Length (Miles)	Description	Date of Report
Division 7 Guilford	51517	0.12	Rock Creek Acres Subdivision Beechdale Court	3/22/16
<b>Division 9</b> Davidson	51518	0.17	<b>Meadowlands Subdivision</b> Meadowlands Drive	8/21/17
Rowan	51519	0.31	Ervin Woods Subdivision Ervin Woods Drive	11/14/17
<b>Division 14</b> Macon	51520	0.18	Mountain Breeze Road	7/27/17
Deletions:				
County	Pet. No.	Length (Miles)	Description	Date of Report
Division 5		(		
Wake	51521	0.67	Portion of SR 1115 Avent Ferry Road	10/23/17
Wake <b>Division 7</b> Rockingham	51521 51521	0.67 1.25		10/23/17 9/19/17
Division 7			Avent Ferry Road SR 1905	

#### Summary: Number of Roads Petitioned for Addition – 22 Number of Roads Petitioned for Abandonment – 4

#### **Corrections:**

Division 13 – Burke County Petition 50764 extended SR 1861, Conservation Camp Road for 0.43 miles. The correct mileage should be 0.29 miles.

According to Executive Order No. 2 and G.S. 143B-350(g), the Board is requested to concur with staff recommendation and delegate authority to the Secretary to approve funds for specific Division-wide Small Construction / Statewide Contingency projects.

County	Description	Туре	Amount
Div 3	Construct two right turn lanes and install traffic	- Jhe	
Duplin	signal at the intersection of US 117 and SR	High Impact /	
- • • • • • • •	1911 (Brooks Quinn Rd).	Low Cost	\$367,000.00
			+
	WBS 47781	TOTAL	\$367,000.00
Div 3	Install solar flashers to supplement school zone		
New	signing at Heyward Bellamy Elementary School	Small	
Hanover	off of Sanders Rd.	Construction	\$30,000.00
	WBS 47705	TOTAL	\$30,000.00
Div 3	Signal Improvements at the intersection of NC		
Onslow	210 & SR 1518 (Old Folkstone Rd) in Sneads		
0113101	Ferry.	Small	
	i ony.	Construction	\$30,000.00
			<i><b>Q</b>OOOOOOOOOOOOO</i>
	WBS 47722	TOTAL	\$30,000.00
Div 3	Install approx. 1900' of center turn lane on NC		
Sampson	24 east of Clinton, beginning 200' past the city		
	limits. Widening of NC 24 (Turkey Hwy) @ SR		
	1232 (Railroad St.)	High Impact /	¢ 407 000 00
		Low Cost	\$427,000.00
	WBS 47777	TOTAL	\$427,000.00
			· · _ · ; • • • • • • •
Div 5	Replacement of Bridge #216 on SR 2366 (Old		
Wake	Battle Bridge Rd) over Buffalo Creek		
		Contingency	\$500,000.00
			<b></b>
	17BP.5.R.79	TOTAL	\$500,000.00
Div 6	Construction of a secondary drive into North		
Harnett	Harnett Primary School to address safety and		
	ingress and egress concerns.		
		Contingency	\$400,000.00
			$\varphi$ .00,000.00
	WBS 47750	TOTAL	\$400,000.00

D: 7			
Div 7 Alamance	SR 2158 (Swepsonville-Saxapahaw Rd), two foot widening along each side, resurfacing, and pavement markings from SR 2171/SR 2146 to SR 2116	High Impact / Low Cost	\$240,000.00
	WBS 47752	TOTAL	\$240,000.00
Div 7 Alamance	Widen and improve right turn taper, radius and signal upgrade at the intersection of NC 54 and SR 1945 (Riverbend Rd.)	High Impact / Low Cost	\$250,000.00
	WBS 47771	TOTAL	\$250,000.00
D: -			
Div 7 Alamance	Installation of traffic signal at the intersection of SR 1530 (Burch Ridge Road) and SR 1515 (Flora Ave).	Contingency	\$25,000.00
		Small Construction	\$25,000.00
	WBS 47721	TOTAL	\$50,000.00
<u> </u>			
Div 7 Alamance	Intersection improvements on SR 1007 (Mebane Oaks Rd) at SR 2126/2128 (Old Hillsborough Rd). Includes addition of left and right turn lanes, radii widening, signal installation, resurfacing, and pavement markings.	High Impact / Low Cost	\$300,000.00
	WBS 47786	TOTAL	\$300,000.00
Div 7 Caswell	Installation of traffic signal at the intersection of US 158/NC 62/NC 86 and US 158/NC 86	High Impact / Low Cost	\$110,000.00
	WBS 47724	TOTAL	\$110,000.00
Div 7 Guilford	Installation of traffic signal at the intersection of SR 1001 (Church St) at SR 2516 (Archergate Rd).	Contingency	\$80,000.00
	1.00/.	Small	
		Construction	\$40,000.00

SR 3056 (Rock Creek Dairy Rd) – two foot widening on each side, increase length of existing turn lanes, add signal, signal upgrades, resurfacing, guardrail installation, and pavement markings from SR 3058/SR 3000 to US 70 WBS 47758 Installation of traffic signal at the intersection of SR 2565 (Hicone Rd) and SR 2790 (Eckerson Rd) WBS 47719 Widen roadway to include 2' of paved shoulder along each side of SR 1441 (Davis Bridge Rd) from the Robeson County line to SR 1003 (Camden Rd), as well as traffic signal	High Impact / Low Cost TOTAL Contingency Small Construction TOTAL	\$410,000.00 \$410,000.00 \$35,000.00 \$35,000.00 \$70,000.00
Installation of traffic signal at the intersection of SR 2565 (Hicone Rd) and SR 2790 (Eckerson Rd) WBS 47719 Widen roadway to include 2' of paved shoulder along each side of SR 1441 (Davis Bridge Rd) from the Robeson County line to SR 1003	Contingency Small Construction	\$35,000.00 \$35,000.00
Installation of traffic signal at the intersection of SR 2565 (Hicone Rd) and SR 2790 (Eckerson Rd) WBS 47719 Widen roadway to include 2' of paved shoulder along each side of SR 1441 (Davis Bridge Rd) from the Robeson County line to SR 1003	Contingency Small Construction	\$35,000.00 \$35,000.00
SR 2565 (Hicone Rd) and SR 2790 (Eckerson Rd) WBS 47719 Widen roadway to include 2' of paved shoulder along each side of SR 1441 (Davis Bridge Rd) from the Robeson County line to SR 1003	Small Construction	\$35,000.00
Widen roadway to include 2' of paved shoulder along each side of SR 1441 (Davis Bridge Rd) from the Robeson County line to SR 1003	Construction	
Widen roadway to include 2' of paved shoulder along each side of SR 1441 (Davis Bridge Rd) from the Robeson County line to SR 1003	TOTAL	\$70,000.00
along each side of SR 1441 (Davis Bridge Rd) from the Robeson County line to SR 1003		
installation at the intersection of Arabia Rd.	High Impact / Low Cost	\$236,800.00
WBS 47772	TOTAL	\$236,800.00
Widen roadway to include 2' of paved shoulder along each side of NC 24/NC 27 from I-73 (US 220 Bypass) to the Moore Co. line. WBS 47773	High Impact / Low Cost TOTAL	\$399,600.00
Widen roadway to include 2' to 3' of paved shoulder along each side of NC 73 from the Richmond Co. line to the Moore Co. line. WBS 47774	High Impact / Low Cost TOTAL	\$275,000.00 \$275,000.00
Widen roadway to include 2' of paved shoulder along each side of NC 73 from I-73 (US 220 Bypass) to the Montgomery Co. line. WBS 47775	High Impact / Low Cost	\$590,000.00
	WBS 47772 Widen roadway to include 2' of paved shoulder along each side of NC 24/NC 27 from I-73 (US 220 Bypass) to the Moore Co. line. WBS 47773 Widen roadway to include 2' to 3' of paved shoulder along each side of NC 73 from the Richmond Co. line to the Moore Co. line. WBS 47774 Widen roadway to include 2' of paved shoulder along each side of NC 73 from I-73 (US 220 Bypass) to the Montgomery Co. line.	WBS 47772       Low Cost         Widen roadway to include 2' of paved shoulder along each side of NC 24/NC 27 from I-73 (US 220 Bypass) to the Moore Co. line.       High Impact / Low Cost         WBS 47773       TOTAL         Widen roadway to include 2' to 3' of paved shoulder along each side of NC 73 from the Richmond Co. line to the Moore Co. line.       High Impact / Low Cost         WBS 47774       TOTAL         Widen roadway to include 2' of paved shoulder along each side of NC 73 from the Richmond Co. line to the Moore Co. line.       High Impact / Low Cost         WBS 47774       TOTAL         Widen roadway to include 2' of paved shoulder along each side of NC 73 from I-73 (US 220 Bypass) to the Montgomery Co. line.       High Impact / Low Cost

Div 8	Improve intersection of US 401 at the US 74		
Scotland	Eastbound exit and entrance ramps. Includes installation of traffic signal installation at the intersection of the eastbound ramps.	High Impact /	
		Low Cost	\$210,000.00
	WBS 47776	TOTAL	\$210,000.00
Div 9	Construction of a free-flowing roundabout and		
Davidson	industrial access road at the new Egger Wood Products North American Headquarters and processing facility.	Economic Development	\$400,000.00
		Contingency	\$750,000.00
		Public Access	\$250,000.00
	WBS 47729	TOTAL	\$1,400,000.00
Div 9	Town of Granite Quarry. Upgrade and extend		
Rowan	Veronica Lane to state standards for addition to		
	the system.	Contingency	\$101,040.00
	WBS 47726	TOTAL	\$101,040.00
Div 9	Town of Granite Quarry. Installation of curb		
Rowan	and gutter and drainage improvements along US 52 at Church St	Contingency	\$82,390.00
	WBS 47727	TOTAL	\$82,390.00
Div 11 Alleghany	Curve improvements along NC 18 just east of SR 1140 (Todd Rd).	High Impact / Low Cost	\$300,000.00
	WBS 47780	TOTAL	\$300,000.00
Div 44	Creding and novement widening to improve		
Div 11 Ashe	Grading and pavement widening to improve intersection sight distance on NC 163 at the intersection of SR 1201 (Severt Rd)	High Impact / Low Cost	\$350,000.00
	WBS 47770	TOTAL	\$350,000.00
Div 11	Turning radius improvement on US 50 Bus (N		
Surry	Turning radius improvement on US 52 Bus (N. Renfro St) at the intersection of East Oak St.	High Impact / Low Cost	\$350,000.00
	WBS 47782	TOTAL	\$350,000.00

Div 11 Surry	Construct a mini-roundabout at the intersection of US 21 Bus (N. Bridge St). and Church St.	High Impact / Low Cost	\$500,000.00
	WBS 47779	TOTAL	\$500,000.00
Div 11 Wilkes	SR 2303 (Clingman Rd) curve realignment with intersection improvements at SR 2350 (Ronda Clingman School Rd). WBS 47757	High Impact / Low Cost TOTAL	\$150,000.00
Div 11 Wilkes	Construct a roundabout at the intersection of SR 1002 (Traphill Rd) and SR 1713 (Yellow Banks Rd)	High Impact / Low Cost	\$200,000.00
	WBS 47754	TOTAL	\$200,000.00
Div 12 Iredell	City of Statesville. Construction of a roundabout at US 21 and Free Nancy Avenue. WBS 34192.2.GV4	Contingency 	\$250,000.00 
Div 13 Madison	Widening and resurfacing of NC 208 from US 25/70 to NC 212. *This was a line item appropriation from the General Assembly within Session Law 2017- 57. Funds were included in Division 13 High Impact/Low Cost Fund (4401113). WBS 47805	High Impact / Low Cost	\$3,500,000.00 \$3,500,000.00
Div 14 Jackson	Widen roadway, add bike lanes and sidewalk along Ledbetter Road (SR 1337) from the intersection with Old Cullowhee Rd to the intersection of Monteith Gap Rd. Work being performed in conjunction with replacement of Bridge #159 over Cullowhee Creek	High Impact / Low Cost	\$1,700,000.00
	WBS 44983	TOTAL	\$1,700,000.00

Number of Divisions	10
Number of Projects	31
Small Construction Commitment	\$160,000.00
Public Access Commitment	\$250,000.00
Contingency Commitment	\$2,223,430.00
Economic Development Commitment	\$400,000.00
High Impact/Low Cost Commitment	<u>\$10,865,400.00</u>

TOTAL \$13,898,830.00

## NCDOT January 2017 Board of Transportation Agenda

#### **Division of Public Transportation**

Town/County Division

**Project Description** 

Estimated Cost

There will be no items presented for approval at the January 4, 2018 Board of Transportation meeting.

#### **ITEM I-1 SUMMARY – NO PROJECTS**

#### ADDITIONS to the Transit 2018-2027 STIP

STIP #	Transit Partner	DESCRIPTION	match	FUND	FY18 (000)	FY19 (000)	FY20 (000)	FY21 (000)	FY22 (000)	FY23 (000)	FY24 (000)	FY25 (000)
TP-5151	Orange Public Transportation	Capital Items: Software and Technology equipment (automated passenger counters)	5307	STBGDA	18							
TA-5178	Iredell County Area Transportation	Replacement Buses	5307	STPDA	312							
			Local	L	78							

## ADMINISTRATIVE MODIFICATIONS to the Transit 2016-2025 STIP

STIP #	Transit Partner	DESCRIPTION	match	FUND	FY 16 (000)	FY17 (000)	FY18 (000)	FY19 (000)	FY20 (000)	FY21 (000)	FY22 (000)	FY23 (000)	FY24 (000)	FY25 (000)
TO-5134	Piedmont Authority for Regional Transportation	Operating Assistance	5307	FUZ			250	250	250	250	250	250	250	250
			Local	L			250	250	250	250	250	250	250	250

Item I-1A, 3 Projects, Total Federal/State funds \$ 2,330,000

#### NCDOT January 2018 Board of Transportation Agenda Rail Program

Town/County Division

## **Project Description**

Estimated Cost

There will be no items presented for approval at the January 4, 2018 Board of Transportation meeting.

## **ITEM I-2 SUMMARY – NO PROJECTS**

## NCDOT January 2017 Board of Transportation Agenda

#### **Division of Bicycle and Pedestrian Transportation**

Town/County Division

**Project Description** 

Estimated Cost

There will be no items presented for approval at the January 4, 2018 Board of Transportation meeting.

#### **ITEM I-3 SUMMARY – NO PROJECTS**

#### NCDOT January 2018 Board of Transportation Agenda

#### **Aviation Program**

Town/County Division	Project Description
Division 03 Curtis L. Brown Field, Elizabethtown, Bladen County	<b>ELIZABETHTOWN AIRPORT INDUSTRIAL ACCESS</b> Additional funding for Airport Industrial Park Taxiway Phase 1 due to bids coming in higher than expected. WBS 36244.4.5.1 [2897]
Division 03	<b>PERIMETER FENCING PROJECT</b>
Odell Williamson	Funding request for a state paid local match to federal NPE funds as part of
Municipal Airport,	the Aviation Funding Safety Enhancement Program for Green Airports. The
Ocean Isle Beach,	proposed project is to complete Phase 1 of the design, bidding and
Brunswick County	construction of the airports Perimeter Fencing. WBS 36237.60.12.1 [2296]
Division 07	<b>SEWER EXPANSION TO EAST SIDE OF AIRFIELD</b>
Burlington	Aviation Division Economic Development Funds will support the installation
Alamance County	of City Sewer to accommodate the development of additional bangars to the

Alamance County of City Sewer to accommodate the development of additional hangars to the east side of the airfield. [3655]

ITEM I-4 SUMMARY - 3 PROJECTS - (TOTAL STATE COST) \$466,000 \*\*Project selection and approval for award. Cost is estimated. Only eligible cost within the project scope of work will be reimbursed.

Town/County

Airport

## NCDOT January 2018 Board of Transportation Agenda Approval of Strategic Transportation Investments Funds

Town/ County Division PROJ. CATEGORY	Project Description	Estimated Cost
Camden/ Pasquotank Cos. Div. 1 R-5856 DIVISION	WBS 47544.1.1 US 17 (Future I-87) from US 17/US 158 north of Elizabeth City to Virginia State Line. \$10,000.00 has previously been approved for preliminary engineering. Additional funds are requested for design work.	\$1,000,000.00
Craven/ Jones Cos. Div. 2 I-6002 STATEWIDE	WBS 47746.1.1 Future I-42, from Dover in Jones County to Neuse River Bridge in New Bern. Replace bridge 152 over Neuse River Overflow. Initial funds are requested for preliminary engineering.	\$10,000.00
Pitt Co. Div. 2 R-2250 STATEWIDE	WBS 34411.1.2 NC 11 - 903 (Greenville Southwest Bypass) from NC 11 to US 264 (Greenville Bypass). \$8,596,805.00 has previously been approved for preliminary engineering. Additional funds are requested for remaining design work. This is a Strategic Transportation Investments Transition project. This project has previously been identified as a Trust Fund Urban Loop project.	\$300,000.00
Pitt Co. Div. 2 U-5730 REGIONAL	WBS 54021.2.1 US 13 (Memorial Drive) at NC 43 (5th Street). Initial funds are requested for full right of way and utilities.	\$50,000.00
Pitt Co. Div. 2 U-5952 REGIONAL	WBS 44996.1.1 Greenville signal system. \$10,000.00 has previously been approved for preliminary engineering. Additional funds are requested.	\$1,700,000.00

K-1

NCDOT January 2018 Board of Transportation Agenda Approval of Strategic Transportation Investments Funds

Town/ County Division PROJ. CATEGORY	Project Description	Estimated Cost
Brunswick/ New Hanover Cos. Div. 3 R-2633B STATEWIDE	WBS 34491.2.3 US 17 (Wilmington Bypass) from US 74-76 east of Malmo in Brunswick County to US 421 north of Wilmington in New Hanover County. \$31,300,000.00 has previously been approved for right of way and utilities. Additional funds are requested for settlements. This is a Strategic Transportation Investments Transition project. This project has previously been identified as a Trust Fund Urban Loop project.	\$750,000.00
Duplin Co. Div. 3 B-5981 STATEWIDE	WBS 47747.1.1 US 117 northbound lane, replace bridge 16 over CSX railroad. Initial funds are requested for preliminary engineering.	\$10,000.00
Onslow Co. Div. 3 B-5650 STATEWIDE	WBS 45605.1.2 Replace Bridge #7 over Northeast Creek on NC 24. Initial funds are requested for preliminary engineering. Project is converting from Federal funding to State funding.	\$130,000.00
Pender/ New Hanover Cos. Div. 3 R-3300B REGIONAL	WBS 40237.2.5 US 17 from NC 210 to US 17 north of Hampstead. Initial funds are requested for full right of way and utilities.	\$10,000,000.00
Sampson Co. Div. 3 R-2303C STATEWIDE	WBS 34416.3.S1 NC 24 from SR 1404 (Dowdy Road) to SR 1303 (Mitchell Loop Road). \$46,700,000.00 has previously been approved for construction. Additional funds are requested due to a change in the scope of work. This is a Strategic Transportation Investments Transition project.	\$7,000,000.00

K-2

K-3

## NCDOT January 2018 Board of Transportation Agenda Approval of Strategic Transportation Investments Funds

Town/ County Division PROJ. CATEGORY	Project Description	Estimated Cost
Edgecombe/ Nash Cos. Div. 4 P-5711C STATEWIDE	WBS 44908.2.4 CSX A Line highway improvements. Initial funds are requested for full right of way and utilities.	\$100,000.00
Halifax Co. Div. 4 U-5725 DIVISION	WBS 50162.2.1 NC 125 from I-95 to Old Farm Road. Initial funds are requested for full right of way.	\$3,000,000.00
Johnston Co. Div. 4 R-5769 DIVISION	WBS 46448.3.1 SR 1913 (Gordon Road) from US 70 Business to proposed NOVO Nordisk facility. Various roadway improvements including a new access road. \$6,900,000.00 has previously been approved for construction. Additional funds are needed to cover expenditures that have or will exceed the previously authorized budget.	\$210,000.00
Smithfield/ Johnston Co. Div. 4 U-3334B DIVISION	WBS 34929.3.3 SR 1923 (Booker Dairy Road Extension) from SR 1003 (Buffalo Road) to US 301 (Brightleaf Boulevard). Initial funds are requested for construction based on the estimate from the 12-month Tentative Letting List published November 30, 2017.	\$12,700,000.00
Johnston Co. Div. 4 U-5943 REGIONAL	WBS 45862.1.1 Clayton Signal System. \$10,000.00 has previously been approved for preliminary engineering. Additional funds are requested.	\$318,000.00

Town/ County Division PROJ. CATEGORY	Project Description	Estimated Cost
Wake/ Johnston Cos. Divs. 4/5 R-2829 STATEWIDE	WBS 35517.2.1 Eastern Wake Freeway from I-40 to south of Garner to US 64/264 Knightdale Bypass. \$220,000.00 has previously been approved for appraisal and advanced acquisition of specific parcels. Additional funds are requested for advanced acquisition of Specific Parcel 901 (Property of Nancy West) for \$260,000.00	\$260,000.00
Wake Co. Div. 5 P-5707 REGIONAL	WBS 44643.1.1 CSX S Line. Grade separation at Rogers Road Extension Crossing (633 905Y) in Wake Forest. \$500,000.00 has previously been approved for preliminary engineering. Additional funds are requested.	\$900,000.00
Bladen Co. Div. 6 R-5866 REGIONAL	WBS 47745.1.1 NC 87, Smithfield Foods Processing Center. Initial funds are requested for preliminary engineering. <b>This is an Economic</b> <b>Development project.</b>	\$10,000.00
Cumberland/ Robeson Cos. Div. 6 I-5987 REGIONAL	WBS 47533.1.1 I-95 from US 301 (Exit 22) to I-95 Business/US 301 (Exit 40). \$10,000.00 has previously been approved for preliminary engineering. Additional funds are requested.	\$1,000,000.00
Cumberland Co. Div. 6 U-2519AB STATEWIDE/ REGIONAL	WBS 34817.1.S6 Fayetteville Outer Loop from south of SR 1118 (Parkton Road) to south of SR 1003 (Camden Road). \$500,000.00 has previously been approved for preliminary engineering using Statewide Tier funding. Additional funds are needed to cover expenditures that have or will exceed the previously authorized budget using Regional Tier funding.	\$280,000.00

Town/ County Division PROJ. CATEGORY	Project Description	Estimated Cost
Robeson Co. Div. 6 B-5985 REGIONAL	WBS 47749.1.1 NC 41 / NC 72 / SR 1600, replace bridges 125 and 175 over Lumber River. Initial funds are requested for preliminary engineering.	\$10,000.00
Cumberland/ Robeson Cos. Div. 6 U-2519AA STATEWIDE/ REGIONAL	WBS 34817.1.S5 Fayetteville Outer Loop from I-95 to south of SR 1118 (Parkton Road) in Robeson County. \$500,000.00 has previously been approved for preliminary engineering using Statewide Tier funding. Additional funds are needed to cover expenditures that have or will exceed the previously authorized budget using Regional Tier funding.	\$195,000.00
Alamance Co. Div. 7 U-5844 DIVISION	WBS 50234.1.1 NC 62 from SR 1430 (Ramada Road) to US 70 (Church Street) in Burlington. \$500,000.00 has previously been approved for preliminary engineering. Additional funds are requested for final design plans.	\$1,000,000.00
Rockingham Co. Div. 7 R-2413CA STATEWIDE	WBS 34429.3.S9 US 220 / Future I-73 at NC 68. Convert at-grade intersection to interchange. \$13,620,000.00 has previously been approved for construction. Additional funds are requested to cover supplemental agreements. This is a Strategic Transportation Investments Transition project.	\$2,000,000.00
Forsyth Co. Div. 9 R-2247 STATEWIDE	WBS 34409.1.1 Winston Salem Northern Beltway from US 158 to US 52. \$15,540,674.00 has previously been approved for preliminary engineering. Additional funds are requested for additional design work. This project has previously been identified as a Trust Fund Urban Loop project.	\$1,000,000.00

Town/ County Division PROJ. CATEGORY	Project Description	Estimated Cost
Rowan Co. Div. 9 U-5738 DIVISION	WBS 50163.2.1 SR 2528 (Julian Road) from US 601 (Jake Alexander Boulevard) to SR 2667 (Summit Park Drive) in Salisbury. Initial funds are requested for full right of way and utilities.	\$1,200,000.00
Mecklenburg Co. Div. 10 I-5826 STATEWIDE	WBS 50469.1.1 I-85 from Milemarker 42.1 to Milemarker 46.3. \$10,000.00 has previously been approved for preliminary engineering. Additional funds are requested.	\$500,000.00
Mecklenburg Co. Div. 10 I-5828 STATEWIDE	WBS 50471.1.1 I-485 from I-77 to 1.1 miles north of I-77 / US 21. \$10,000.00 has previously been approved for preliminary engineering. Additional funds are requested.	\$300,000.00
Mecklenburg Co. Div. 10 I-5837 STATEWIDE	WBS 53043.1.1 I-85 from Gaston County Line to 0.7 miles north of Gaston County Line. \$10,000.00 has previously been approved for preliminary engineering. Additional funds are requested.	\$50,000.00
Mecklenburg Co. Div. 10 I-5860 STATEWIDE	WBS 53063.1.1 I-85 from SR 2472 W. Mallard Creek Church Road) to 0.8 mile north of SR 2467 (Mallard Creek Road). \$10,000.00 has previously been approved for preliminary engineering. Additional funds are requested.	\$550,000.00

NCDOT January 2018 Board of Transportation Agenda Approval of Strategic Transportation Investments Funds

Town/ County Division PROJ. CATEGORY	Project Description	Estimated Cost
Mecklenburg Co. Div. 10 I-5861 STATEWIDE	WBS 53064.1.1 I-485 from 0.3 mile east of SR 2042 (Oakdale Road) to 0.2 mile east of NC 115. \$10,000.00 has previously been approved for preliminary engineering. Additional funds are requested.	\$700,000.00
Mecklenburg Co. Div. 10 R-5721B REGIONAL	WBS 50215.1.3 NC 73 from Vance Road Extension/Beatties Ford Road to SR 5544 (West Catawba Avenue). Initial funds are requested for preliminary engineering.	\$500,000.00
Mecklenburg Co. Div. 10 U-5765 REGIONAL	WBS 50178.1.1 NC 73 (Sam Furr Road) from SR 5544 (West Catawba Avenue) to SR 2316 (Northcross Avenue). \$10,000.00 has previously been approved for preliminary engineering. Additional funds are requested.	\$500,000.00
Mecklenburg Co. Div. 10 U-5766 REGIONAL	WBS 50179.1.1 NC 160 from South Carolina line to I-485. \$600,000.00 has previously been approved for preliminary engineering. Additional funds are requested.	\$2,400,000.00
Cleveland Co. Div. 12 R-2707F STATEWIDE	WBS 34497.3.9 US 74 Shelby Bypass from east of SR 1318 (Kimbrell Road) to east of NC 226. Initial funds are requested for construction based on the 12-month Tentative Letting List published November 27, 2017. This is a Strategic Transportation Investments Transition project.	\$18,600,000.00

K-7

Town/ County Division PROJ. CATEGORY	Project Description	Estimated Cost
Iredell Co. Div. 12 U-5817 DIVISION	WBS 44389.1.1 SR 1246 (Fairview Road) extension over I-77 connect with SR 1206 (Alcove Road). \$400,000.00 has previously been approved for preliminary engineering. Additional funds are needed to cover expenditures that have or will exceed the previously authorized budget.	\$200,000.00
Lincoln Co. Div. 12 R-5721A REGIONAL	WBS 50215.1.2 NC 73 from NC 16 to Vance Road Extension/Beatties Ford Road. Initial funds are requested for preliminary engineering.	\$500,000.00
Buncombe Co. Div. 13 I-2513B STATEWIDE	WBS 34165.1.9 New route from north of SR 3548 (Haywood Road) to existing US 19 - 23 - 70. Initial funds are requested for preliminary engineering.	\$25,000.00
Jackson Co. Div. 14 R-5841B DIVISION	WBS 47084.1.3 NC 107 from 1000 feet North of the Lake Tuckaseegee Dam to approximately 1 mile North of SR 1157 (Pine Creek Road). Initial funds are requested for preliminary engineering.	\$500,000.00
Macon Co. Div. 14 R-5734B REGIONAL	WBS 50192.1.2 US 23 / US 441 from SR 1652 (Wide Horizon Drive)/SR 1152 (Belden Circle) to SR 1649 (Prentiss Bridge Road). \$250,000.00 has previously been approved for preliminary engineering. Additional funds are needed to cover expenditures that have or will exceed the previously authorized budget.	\$175,000.00

Town/ County Division PROJ. CATEGORY	Project Descriptio	n	Estimated Cost
Polk Co. Div. 14 I-4729 REG/DIV	WBS 34243.1.3 I-26/ US 74/ NC 108 interchange. \$2 been approved for preliminary engine needed to cover expenditures that previously authorized budget.	eering. Additional funds are	\$160,000.00
STATEWIDE S	TRATEGIC TRANSPORTATION	17 PROJECTS	\$32,285,000.00
REGIONAL STI INVESTMENTS	RATEGIC TRANSPORTATION	13 PROJECTS	\$18,063,000.00
DIVISION STRA	ATEGIC TRANSPORTATION	8 PROJECTS	\$19,810,000.00
	VISION STRATEGIC TION INVESTMENTS	1 PROJECT	\$160,000.00
	REGIONAL STRATEGIC TION INVESTMENTS	2 PROJECTS	\$475,000.00

STRATEGIC TRANSPORTATION INVESTMENTS 41 PROJECT	S \$70,793,000.00
---	-------------------

#### NCDOT January 2018 Board of Transportation Agenda Approval of Funds for Specific Spot Safety Improvement Projects

According to Executive Order No. 2 and G.S. 143B-350(g) the Board is requested to concur with staff recommendations and delegate authority to the Secretary to approve Funds for Specific Spot Safety Improvement Projects

Town/ County Division PROJ. CATEGORY	Project Description	Estimated Cost
Montgomery/ Richmond Cos. Div. 8 SS-4908BD	WBS 44890.3.1 I-73/74 in Richmond County. I-73/74, NC 24/27, US 220 Bus., NC 109, and NC 134 in Montgomery County. \$153,000.00 in construction funds has previously been approved for guardrail end unit upgrades. Additional funds are needed due to an increase in construction costs. File 08-16-0825-1	\$254,500.00

ITEM L SUMMARY

**1 PROJECT** 

\$254.500.00

#### **Division 3**

#### Safety

Town/ County/PROJ CATEGORY	Project Description	Estimated Cost
Brunswick Co. W-5203Y DIVISION	45333.3.25, HSIP-1115(020) SR 1115 (Stone Chimney Road / Old Ferry Connection Road) from NC 211 to dead end. \$1,900,000.00 has previously been approved for construction. Additional funds are needed for construction based on the estimate from the 12-Month Tentative Letting List published November 17, 2017.	\$950,000.00 Cost \$855,000.00 Fed. \$95,000.00 State

### **Division 4**

#### Interstate

Town/ County/PROJ CATEGORY	Project Description	Estimated Cost
Johnston Co. I-5786 STATEWIDE	53026.3.1, NHPIM-0095(031) I-95 from south of SR 1001 (Lizzie Mill Road) to 0.2 mile north of NC 222. \$60,984,144.00 has previously been approved for construction. Additional funds are requested for pavement rehabilitation.	\$7,000,000.00 Cost \$5,600,000.00 Fed. \$1,400,000.00 State
	Urban	
Nash Co. U-3331(L) DIVISION	34927.3.3, STP-1616(011) SR 1616 (Country Club Road) from US 64 Business (Buck Leonard Boulevard) to SR 1541 (Jeffreys Road). Construction funds are needed for landscaping. <b>This is a Strategic</b> <b>Transportation Investments Transition project.</b>	\$35,000.00 Cost \$28,000.00 Fed. \$7,000.00 State
	Safety	
Johnston Co. W-5601BV REGIONAL	50138.3.75, HSIP-0039(010) NC 39 at NC 42. Construction funds are needed for safety improvements.	\$1,320,000.00 Cost \$1,188,000.00 Fed. \$132,000.00 State
Nash Co. W-5601HN	50138.3.223, HSIP-0095(039) I-95 at SR 1544 (Halifax Road) Overpass, Bridge #219.	\$138,000.00 Cost \$124,200.00 Fed.

W-5601HN	I-95 at SR 1544 (Halifax Road) Overpass, Bridge #219.	\$124,200.00 Fed.
STATEWIDE	Construction funds are needed for safety improvements.	\$13,800.00 State

### **Division 4 (Continued)**

### **Rail Program**

Town/ County/PROJ CATEGORY	Project Description	Estimated Cost
Halifax Co. Z-5700DB DIVISION	44803.3.12, RR-1641(005) Railway-Highway Grade Crossing Safety Project at SR 1641 (Country Club Road) at CSX Crossing #629 653T near Weldon. Funds are needed for construction for flashers and gates.	\$370,000.00 Cost \$333,000.00 Fed. \$37,000.00 State

#### **Division 5**

#### Enhancement

Town/ County/PROJ CATEGORY	Project Description	Estimated Cost
Wake Co. EL-5100AD DIVISION	41821.3.39, STPDA-0527(015) SR 1931 (West Oak Avenue) and NC 98 Business (Wait Avenue). Funds are needed for construction for pedestrian corridors.	\$1,242,559.00 Cost \$994,047.00 Fed. \$248,512.00 Local
	Urban	
Franklin Co. R-2814B(L) REGIONAL	34506.3.11, STP-0401(262) US 401 (Rolesville Bypass) from SR 2225 (Louisburg Road) to NC 96 (Zebulon Road). Construction funds are needed for landscaping.	\$130,000.00 Cost \$104,000.00 Fed. \$26,000.00 State
	Bridge	
Durham Co. B-4943 DIVISION	40110.3.1, BRZ-1616(10) Replace Bridge #20 over Dial Creek on SR 1616. Funds are needed for construction based on the estimate from the 12-Month Tentative Letting List published November 17, 2017.	\$1,450,000.00 Cost \$1,160,000.00 Fed. \$290,000.00 State
Safety		
Franklin Co. W-5705D REGIONAL	44851.3.4, HSIP-0401(282) US 401 at SR 1270 (Wade Avenue) / Shannon Village Shopping Center. Construction funds are needed for safety improvements.	\$85,000.00 Cost \$76,500.00 Fed. \$8,500.00 State

### **Division 5 (Continued)**

### Safety

Town/ County/PROJ CATEGORY	Project Description	Estimated Cost
Wake Co. W-5522 DIVISION	50143.3.1, HSIP-1656(005) SR 1656 (Trinity Road) at SR 1658 (Youth Center Drive) intersection in Raleigh. Funds are needed for construction based on the estimate from the 12-Month Tentative Letting List published November 17, 2017.	\$6,300,000.00 Cost \$5,670,000.00 Fed. \$630,000.00 State
Wake Co. W-5705I DIVISION	44851.3.10, HSIP-3109(003) SR 3109 (Brier Creek Parkway) at SR 1644 (Globe Road). Construction funds are needed for safety improvements.	\$125,000.00 Cost \$112,500.00 Fed. \$12,500.00 State

### Municipal Bridge

Raleigh/	50148.2.1, BRSTP-0520(053)	\$103,950.00 Cost
Wake Co.	Replace Bridge #490 on Lake Dam Road over Walnut Creek.	\$83,160.00 Fed.
B-5556	Funds are needed for full right of way and utilities.	\$20,790.00 Local
DIVISION		

#### Rural

Durham Co.	44915.1.1, TAP-0505(092)	\$150,000.00 Cost
R-5785	Division 5 - Transportation Alternatives Program. Funds are	\$120,000.00 Fed.
DIVISION	needed for preliminary engineering.	\$30,000.00 State

#### **Division 6**

#### Urban

Town/ County/PROJ CATEGORY	Project Description	Estimated Cost
Cumberland Co. U-3424 DIVISION	34943.1.3, STPBG-1411(012) SR 1410 (Old Bunce Road) / SR 1411 (Bunce Road) from US 401 (Raeford Road) to SR 1400 (Cliffdale Road). Funds are needed for preliminary engineering.	\$2,000,000.00 Cost \$1,600,000.00 Fed. \$400,000.00 State

### **Rail Program**

Robeson Co.	44803.1.17, RR-1339(005)	\$72,000.00 Cost
Z-5700FF	Railway-Highway Grade Crossing Safety Project at SR 1339	\$64,800.00 Fed.
DIVISION	(Deep Branch Road) at CSX Crossing #630 985J near	\$7,200.00 State
	Pembroke. Funds are needed for preliminary engineering.	

### **Division 7**

#### Interstate

Town/ County/PROJ CATEGORY	Project Description	Estimated Cost
Guilford Co. I-5854A STATEWIDE	53058.3.2, NHPIM-0085(039) I-85 from 0.3 mile north of Business 85 to SR 3300 (South Elm-Eugene Street) in Greensboro. Funds are needed for construction for bridge rehabilitation.	\$2,500,000.00 Cost \$2,000,000.00 Fed. \$500,000.00 State
	Congestion Mitigation	
Orange Co. C-5179 EXEMPT	46240.1.F1, CMS-0703(025) North Estes Drive. \$176,000.00 has previously been approved for preliminary engineering. Additional funds are needed for additional work.	\$67,725.00 Cost \$54,180.00 Fed. \$13,545.00 Local
	Safety	
Alamance Co. W-5707D REGIONAL	44853.2.4, HSIP-0049(036) NC 49 located between Buckingham Mountain Road and SR 2363 (Beale Road) in Snow Camp. Funds are needed for full right of way and utilities.	\$200,000.00 Cost \$180,000.00 Fed. \$20,000.00 State
Bicycle and Pedestrian		
Greensboro/ Guilford Co. EL-5101DJ DIVISION	41823.3.13, STPDA-0708(031) Downtown Greenway (Phase 2) along Murrow Boulevard from Lee Street to Fisher Avenue and along Fisher Avenue from Murrow Boulevard to Eugene Street. Construction funds are needed for Greenway.	\$4,000,000.00 Cost \$3,200,000.00 Fed. \$800,000.00 Local

#### **Division 8**

### Safety

Town/ County/PROJ CATEGORY	Project Description	Estimated Cost	
Scotland Co. W-5208MA REGIONAL	45338.3.14, HSIP-0015(049) Roundabout at the intersection of US 15 / 501 and NC 144. \$2,075,000.00 has previously been approved for construction. Additional funds are requested.	\$425,000.00 \$382,500.00 \$42,500.00	Fed.

#### **Division 9**

#### Interstate

Town/ County/PROJ CATEGORY	Project Description	Estimated Cost
Davidson Co. I-5793 STATEWIDE	53032.3.1, NHPP-0085(017) I-85 from east of US 64 to NC 109 in Thomasville. Funds are needed for construction based on the estimate from the 12-Month Tentative Letting List published November 17, 2017.	\$15,000,000.00 Cost \$12,000,000.00 Fed. \$3,000,000.00 State

#### Safety

Rowan Co.	50138.3.127, HSIP-0150(039)	\$535,000.00 Cost
W-5601DY	NC 150 at SR 1547 (Graham / Caldwell Road). Funds are	\$481,500.00 Fed.
REGIONAL	needed for construction for safety improvements.	\$53,500.00 State

#### Rail Program

Walnut Cove/<br/>Stokes Co.44803.3.9, RR-0917(002)\$350,000.00CostStokes Co.Railway-Highway Grade Crossing Safety Project at Plant Street<br/>to Norfolk Southern Corporation Crossing #470 181C in Walnut<br/>DIVISION\$350,000.00Fed.DIVISIONCove. Construction funds are needed to install flashers and<br/>gates.\$350,000.00State

#### **Division 10**

#### Interstate

Town/ County/PROJ CATEGORY	Project Description	Estimated Cost
Cabarrus Co. I-3802AA STATEWIDE	36780.1.4, NHIMF-085-2(080)55 ITS (Intelligent Transportation Systems) for I-3802A. Funds are needed for preliminary engineering. <b>This is a Strategic</b> <b>Transportation Investments Transition project.</b>	\$190,000.00 Cost \$152,000.00 Fed. \$38,000.00 State
	Rail Program	
Union Co. Z-5700JB DIVISION	44803.1.16, RR-1015(015) Railway-Highway Grade Crossing Safety Project at Secrest Avenue at CSX Crossing #631 578J in Monroe. Funds are needed for preliminary engineering.	\$30,000.00 Cost \$27,000.00 Fed. \$3,000.00 State
	Municipal Bridge	
Charlotte/ Mecklenburg Co. B-5378 DIVISION	46093.3.1, BRSTP-1003(097) Replace Bridge # 210 over Briar Creek on Michael Baker Road. Construction funds are needed for municipal bridge replacement.	\$1,685,000.00 Cost \$1,348,000.00 Fed. \$337,000.00 Local
	High Priority	
Mecklenburg	42369.3.1, HPP-1001(077)	\$482,000.00 Cost

COSI
Fed.
Local

#### **Division 12**

### **Congestion Mitigation**

Town/ County/PROJ CATEGORY	Project Description	Estimated Cost
Gaston Co. C-5622 EXEMPT	46399.3.1, CMS-0321(040) Highland Branch Greenway, Phase II. \$336,000.00 has previously been approved for construction. Additional funds are requested.	\$105,000.00 Cost \$84,000.00 Fed. \$21,000.00 Local
	Safety	
Cleveland Co. W-5712H STATEWIDE	44858.1.8, HSIP-0074(211) US 74 at SR 1158 (Beaverdam Church Road) / SR 1315 (Plato Lee Road). Funds are needed for preliminary engineering.	\$5,000.00 Cost \$4,500.00 Fed. \$500.00 State
Cleveland Co. W-5712I REGIONAL	44858.1.9, HSIP-0180(009) NC 180 at SR 1926 (Airport Road). Funds are needed for preliminary engineering.	\$3,000.00 Cost \$2,700.00 Fed. \$300.00 State

#### **Division 13**

#### Interstate

Town/ County/PROJ CATEGORY	Project Description	Estimated Cost
Buncombe Co. I-5888A STATEWIDE	46408.3.2, NHPIM-0040(070) I-40 from mile marker 37 (Haywood/Buncombe Line) to mile marker 44 on I-40. Funds are needed for construction based on the estimate from the 12-Month Tentative Letting List published November 17, 2017.	\$11,000,000.00 Cost \$8,800,000.00 Fed. \$2,200,000.00 State
Buncombe Co. I-5889A STATEWIDE	46409.3.2, NHPIM-0040(069) I-40 from mile marker 46 to mile marker 50 on I-40. Funds are needed for construction based on the estimate from the 12- Month Tentative Letting List published November 17, 2017.	\$7,000,000.00 Cost \$5,600,000.00 Fed. \$1,400,000.00 State
Burke Co. I-5891A STATEWIDE	46411.3.2, NHPIM-0040(068) I-40 from west of Burke County Line at Bridge #163 and #165 to mile marker 119. Funds are needed for construction based on the estimate from the 12-Month Tentative Letting List published November 17, 2017.	\$38,000,000.00 Cost \$30,400,000.00 Fed. \$7,600,000.00 State
	Appalachian	
Buncombe Co. U-6053 EXEMPT	46961.3.1, APD-0040(056) New route, construct access road to Avadim Technologies Facility near the intersection of I-40 and SR 2500 (North Blue Ridge Road). Construction funds are needed to construct a new route.	\$949,824.00 Cost \$949,824.00 Fed.

#### **Division 14**

### Safety

Town/ County/PROJ CATEGORY	Project Description	Estimated Cost
Cherokee Co. W-5714F REGIONAL	44862.1.6, HSIP-0141(009) NC 141 from SR 1527 (North Intersection) to 0.35 mile south of SR 1527 (South Intersection) near Marble. Funds are needed for preliminary engineering.	\$30,000.00 Cost \$27,000.00 Fed. \$3,000.00 State
	Rail Program	
Swain Co. 7-5700NA	44803.1.18, RR-1180(003) Highway-Railway Grade Crossing Safety Project at SR 1180	\$40,000.00 Cost \$36,000.00 Fed

Z-5700NA	Highway-Railway Grade Crossing Safety Project at SR 1180	\$36,000.00 Fed.
DIVISION	(NOC Way) at CXS Crossing #720 164D near Almond. Funds	\$4,000.00 State
Dividion	are needed for preliminary engineering.	\$1,000.00 Clato

#### Statewide

#### Rural

Town/ County/PROJ CATEGORY	Project Description	Estimated Cost
Statewide R-9999X STATEWIDE	34634.1.6, STP-000S(906) Gray Bat Endangered Species Research. Funds are needed for preliminary engineering.	\$861,099.00 Cost \$688,879.00 Fed. \$172,220.00 State
	Bicycle and Pedestrian	
Statewide EB-5542B DIVISION	55062.1.6, STBGEB-000S(905) Measuring progress of projects identified in Bicycle and Pedestrian Plans. Funds are needed for preliminary engineering.	\$36,000.00 Cost \$28,800.00 Fed. \$7,200.00 State
Statewide EB-5542C DIVISION	55062.1.7, STBGEB-000S(908) Crash based evaluation of Watch For Me (WFM) NC Project (October 1, 2017 - June 30, 2018). Funds are needed for preliminary engineering.	\$60,000.00 Cost \$48,000.00 Fed. \$12,000.00 State

#### ITEM M SUMMARY - 40 PROJECT(S) - (TOTAL FEDERAL AND STATE) \$105,026,157.00

## HIGHWAY PROGRAM STIP ADDITIONS

### **DIVISION 2**

* B-5619	SR 1389, REPLACE BRIDGE 530152 OVER NEUSE	RIGHT-OF-WAY	FY 2021 -	+	(STBGOFF)
LENOIR	RIVER OVERFLOW.	CONSTRUCTION	FY 2022		(STBGOFF)
PROJ.CATEGORY DIVISION	<u>PROJECT ADDED WITH RIGHT OF WAY IN FY 21 AND</u> CONSTRUCTION IN FY 22.			\$3,135,000	

I-6002	FUTURE I-42, DOVER IN JONES COUNTY TO NEUSE	CONSTRUCTION	FY 2018 - <u>\$29,880,000</u> (T)
CRAVEN	RIVER BRIDGE IN CRAVEN COUNTY. PAVEMENT		\$29,880,000
JONES	REHABILITATION.		
PROJ.CATEGORY	ADD NEW PROJECT WITH CONSTRUCTION IN FY 18		
STATEWIDE	NOT PREVIOUSLY PROGRAMMED.		

#### **DIVISION 3**

* B-5981	US 117 NBL, REPLACE BRIDGE 300016 OVER CSX	RIGHT-OF-WAY	FY 2020 -	\$443,000	(STBG)
DUPLIN	RAILROAD.	CONSTRUCTION	FY 2022 -	\$4,425,000	(STBG)
PROJ.CATEGORY	PROJECT ADDED WITH RIGHT OF WAY IN FY 20 AND			\$4,868,000	
STATEWIDE	CONSTRUCTION IN FY 22				

### **DIVISION 5**

* U-6093	SR 2542 (ROCK QUARRY ROAD), OLDE BIRCH ROAD TO	ENGINEERING	FY 2018 -	\$1,100,000	(L)
WAKE	SR 2544 (SUNNYBROOK ROAD) IN RALEIGH. WIDEN TO	RIGHT-OF-WAY	FY 2018 -	\$1,100,000	(L)
PROJ.CATEGORY	4-LANE DIVIDED FACILITY.	CONSTRUCTION	FY 2018 -	\$8,000,000	(L)
DIVISION	PROJECT ADDED AT REQUEST OF MPO AND CITY.			\$10,200,000	

#### **DIVISION 6**

B-5985	NC 41/NC 72/SR 1600, REPLACE BRIDGE 770125 AND	RIGHT-OF-WAY	FY 2021 -	\$1,668,000	(T)
ROBESON	770175 OVER LUMBER RIVER.	CONSTRUCTION	FY 2022 -	\$16,675,000	(T)
PROJ.CATEGORY	PROJECT ADDED WITH RIGHT OF WAY IN FY 21 AND			\$18,343,000	
REGIONAL	CONSTRUCTION IN FY 22.				

# HIGHWAY PROGRAM

### STIP ADDITIONS

### STATEWIDE

Z-9999	VARIOUS, HIGHWAY-RAIL GRADE CROSSING SAFETY	RIGHT-OF-WAY	FY 2023 -	\$500,000	(RR)
STATEWIDE	IMPROVEMENTS - UNPROGRAMMED BALANCE.		FY 2024 -	\$500,000	(RR)
PROJ.CATEGORY			FY 2025 -	\$500,000	(RR)
DIVISION			FY 2026 -	\$500,000	(RR)
			FY 2027 -	\$500,000	(RR)
			FY 2028 -	\$500,000	(RR)
			FY 2029 -	\$500,000	(RR)
		CONSTRUCTION	FY 2023 -	\$3,000,000	(RR)
			FY 2024 -	\$3,000,000	(RR)
			FY 2025 -	\$3,000,000	(RR)
			FY 2026 -	\$3,000,000	(RR)
			FY 2027 -	\$3,000,000	(RR)
			FY 2028 -	\$3,000,000	(RR)
			FY 2029 -	\$3,000,000	(RR)
				\$24,500,000	

#### **STIP MODIFICATIONS**

#### **DIVISION 1**

* R-5781 BERTIE CAMDEN	VARIOUS, DIVISION 1 PROGRAM TO UPGRADE INTERSECTIONS TO COMPLY WITH THE AMERICANS WITH DISABILITIES ACT (ADA) USING	CONSTRUCTION	FY 2018 - FY 2018	\$800,000 \$200,000 \$1,000,000	(TAP) (O)
CHOWAN	TRANSPORTATION ALTERNATIVES (TA) FUNDS.				
CURRITUCK	ADD CONSTRUCTION IN FY 18 NOT PREVIOUSLY				
DARE GATES	<u>PROGRAMMED.</u>				
HERTFORD					
HYDE					
MARTIN					
NORTHAMPTON					
PASQUOTANK					
PERQUIMANS					
TYRRELL					
WASHINGTON					
PROJ.CATEGORY					
DIVISION					

### **HIGHWAY PROGRAM**

### **STIP MODIFICATIONS**

DIVISION 2 * AV-5743 BEAUFORT PROJ.CATEGORY DIVISION	WARREN FIELD (OCW), ACQUIRE LAND FOR AND CONSTRUCT RUNWAY 5-23 EXTENSION AND TAXIWAY. <u>ADD RIGHT-OF-WAY IN FY 19 NOT PREVIOUSLY</u> <u>PROGRAMMED AND DELAY CONSTRUCTION FROM FY</u> <u>18 TO FY 20.</u>	RIGHT-OF-WAY CONSTRUCTION	FY 2019 - FY 2020	\$300,000 <u>\$3,276,000</u> \$3,576,000	(T) (T)
* R-5782 BEAUFORT CARTERET CRAVEN GREENE JONES LENOIR PAMLICO PITT <b>PROJ.CATEGORY</b> DIVISION	VARIOUS, DIVISION 2 PROGRAM TO UPGRADE INTERSECTIONS TO COMPLY WITH THE AMERICANS WITH DISABILITIES ACT (ADA) USING TRANSPORTATION ALTERNATIVES (TA) FUNDS. <u>ADD CONSTRUCTION IN FY 18 NOT PREVIOUSLY</u> <u>PROGRAMMED.</u>	CONSTRUCTION	FY 2018 - FY 2018	\$800,000 <u>\$200,000</u> \$1,000,000	(TAP) (O)

R-5813	US 70, SR 1227 (JIM SUTTON ROAD)/SR 1252 (WILLIE	RIGHT-OF-WAY	FY 2022 -	\$3,300,000	(T)
LENOIR	MEASLEY ROAD). CONSTRUCT AT GRADE		FY 2022 -	\$500,000	(T)
PROJ.CATEGORY	INTERSECTION TO INTERCHANGE	CONSTRUCTION	FY 2024 -	\$4,067,000	(T)
REGIONAL	ACCELERATE RIGHT-OF-WAY FROM FY 23 TO FY 22		FY 2025 -	\$4,067,000	(T)
	AND CONSTRUCTION FROM FY 25 TO FY 24.		FY 2026 -	\$4,066,000	(T)
				\$16,000,000	

#### **DIVISION 3**

AV-5842	DUPLIN COUNTY AIRPORT (DPL), WIDEN RUNWAY AND CONSTRUCTION	FY 2018 -	\$3,950,000 (T)
DUPLIN	STRENGTHEN PAVEMENT TO ACCOMMODATE		\$3,950,000
PROJ.CATEGORY	LARGER AIRCRAFT.		
DIVISION	ACCELERATE CONSTRUCTION FROM FY 25 TO FY 18.		

* I-5780	I-40, EAST OF JOHNSTON COUNTY LINE (MILEMARKER	CONSTRUCTION	FY 2019 -	\$5,813,000	(NHFP)
SAMPSON	340) TO WEST OF DUPLIN COUNTY LINE (MILEMARKER		FY 2020 -	\$5,812,000	(NHFP)
PROJ.CATEGORY	360). PAVEMENT REHABILITATION.			\$11,625,000	
STATEWIDE	DESCRIPTION REVISED AS FOLLOWS: 1-40, EAST OF				
	JOHNSTON COUNTY LINE (MILEMARKER 340) TO				
	WEST OF DUPLIN COUNTY LINE (MILEMARKER 360).				

\* INDICATES FEDERAL AMENDMENT

Thursday, January 04, 2018

#### **HIGHWAY PROGRAM**

#### **STIP MODIFICATIONS**

#### **DIVISION 3**

* I-5940 DUPLIN PENDER <b>PROJ.CATEGORY</b> STATEWIDE	I-40, EAST OF SAMPSON COUNTY (MILEMARKER 360) TO EAST OF SR 1318 (CAMP KIRKWOOD ROAD) (MILEMARKER 393) IN PENDER COUNTY. PAVEMENT REHABILITATION. DESCRIPTION REVISED AS FOLLOWS: I-40, EAST OF SAMPSON COUNTY (MILEMARKER 360) TO EAST OF SR 1318 (CAMP KIRKWOOD ROAD) (MILEMARKER 393) IN PENDER COUNTY.	CONSTRUCTION		\$9,735,000 <u>\$9,735,000</u> \$19,470,000	(NHPIM) (NHPIM)
R-2561CA COLUMBUS <b>PROJ.CATEGORY</b> REGIONAL	NC 87 AT NC 11. CONSTRUCT INTERCHANGE. <u>SEGMENT EXISTING STIP PROJECT R-2561C TO</u> <u>ACCELERATE CONSTRUCTION OF INTERCHANGE AT</u> <u>NC 11. ACCELERATE RIGHT OF WAY FROM FY 25 TO</u> <u>FY 22 AND CONSTRUCTION FROM FY 27 TO FY 24.</u>	RIGHT-OF-WAY UTILITIES CONSTRUCTION	FY 2022 - FY 2022 - FY 2024	\$1,100,000 \$300,000 \$7,100,000 \$8,500,000	(T) (T) (T)
* R-5783 BRUNSWICK DUPLIN NEW HANOVER ONSLOW PENDER SAMPSON <b>PROJ.CATEGORY</b> DIVISION	VARIOUS, DIVISION 3 PROGRAM TO UPGRADE INTERSECTIONS TO COMPLY WITH THE AMERICANS WITH DISABILITIES ACT (ADA) USING TRANSPORTATION ALTERNATIVES (TA) FUNDS. ADD CONSTRUCTION IN FY 18 NOT PREVIOUSLY PROGRAMMED.	CONSTRUCTION	FY 2018 - FY 2018	\$800,000 <u>\$200,000</u> \$1,000,000	(TAP) (O)
R-5857 BRUNSWICK <b>PROJ.CATEGORY</b> STATEWIDE	US 17, US 17 BUSINESS SOUTH OF SHALLOTTE AND US 17 BUSINESS NORTH OF SHALLOTTE. CONVERT INTERSECTIONS TO SUPERSTREETS. <u>DESCRIPTION REVISED AS FOLLOWS: US 17, US 17</u> <u>BUSINESS SOUTH OF SHALLOTTE AND US 17</u> <u>BUSINESS NORTH OF SHALLOTTE. CONVERT</u> INTERSECTIONS TO SUPERSTREETS.	RIGHT-OF-WAY	FY 2024 - FY 2024 - FY 2026	\$840,000 \$200,000 \$4,368,000 \$5,408,000	(T) (T) (T)
U-5319 ONSLOW PROJ.CATEGORY	SR 1308 (GUM BRANCH ROAD), SR 1470 (WESTERN BOULEVARD) IN JACKSONVILLE. IMPROVE INTERSECTION.	CONSTRUCTION	FY 2018	\$2,950,000 \$2,950,000	(STBG)

TRANSITION ACCELERATE CONSTRUCTION FROM FY 20 TO FY 18.

### HIGHWAY PROGRAM

### STIP MODIFICATIONS

DIVISION 3	3
------------	---

* U-5910 BRUNSWICK PROJ.CATEGORY DIVISION	VARIOUS, GRAND STRAND AREA TRANSPORTATION STUDY METROPOLITAN PLANNING ORGANIZATION PLANNING ALLOCATION AND UNIFIED WORK PROGRAM. <u>DELAY PRELIMINARY ENGINEERING FROM FY 17 TO</u> FY 18 TO COORDINATE WITH MPO PLANNING NEEDS.	PLANNING	FY 2018 - <u>\$30,000</u> \$30,000	(STBGDA)
DIVISION 4 * C-5546 NASH PROJ.CATEGORY EXEMPT	ROCKY MOUNT, BENVENUE ROAD (NC 43/NC 48) AT JEFFREYS ROAD. INTERSECTION IMPROVEMENTS. <u>TO ALLOW ADDITIONAL TIME FOR PLANNING AND</u> <u>DESIGN, DELAY CONSTRUCTION FROM FY 17 TO FY 18</u>	CONSTRUCTION	FY 2018 - <u>\$130,000</u> \$130,000	
* C-5549 NASH <b>PROJ.CATEGORY</b> EXEMPT	ROCKY MOUNT, WINSTEAD AVENUE. CONSTRUCT SIDEWALKS. <u>TO ALLOW ADDITIONAL TIME FOR PLANNING AN</u> <u>DESIGN, DELAY CONSTRUCTION FROM FY 17 TO FY 19</u>	CONSTRUCTION	FY 2019 - <u>\$924,000</u> \$924,000	- 、 /
I-4739 JOHNSTON <b>PROJ.CATEGORY</b> STATEWIDE	I-40, ACCESS IMPROVEMENTS IN THE VICINITY OF EXISTING I-40/NC 42 INTERCHANGE (EXIT 312). <u>ACCELERATE RIGHT-OF-WAY FROM FY 19 TO FY 18</u> <u>AND CONSTRUCTION FROM FY 19 TO FY 18 TO</u> <u>COORDINATE SCHEDULE WITH I-5111.</u>	RIGHT-OF-WAY CONSTRUCTION	FY 2018 - \$26,950,000 FY 2018 - \$3,150,000 FY 2018 - \$1,956,000 FY 2019 - \$9,286,000 FY 2020 - \$9,286,000 FY 2021 - \$9,286,000 FY 2022 - <u>\$9,286,000</u> FY 2022 - <u>\$9,286,000</u> \$69,200,000	(NHP) (NHP) (NHP) (NHP) (NHP) (NHP)
* I-5786A JOHNSTON <b>PROJ.CATEGORY</b> STATEWIDE	REPLACE BRIDGE NUMBER 117 ON SR 2399 (TRUCK STOP ROAD) OVER I-95 AND ADJUST SERVICE ROADS AND APPROACHES. DESCRIPTION REVISED AS FOLLOWS: REPLACE BRIDGE NUMBER 117 ON SR 2399 (TRUCK STOP ROAD) OVER I-95 AND ADJUST SERVICE ROADS AND APPROACHES. DELAY RIGHT OF WAY FROM FY 17 TO FY 18.	RIGHT-OF-WAY CONSTRUCTION	FY 2018 - \$500,000 FY 2018 - <u>\$7,000,000</u> \$7,500,000	(NHPIM)

## HIGHWAY PROGRAM STIP MODIFICATIONS

### **DIVISION 4**

* I-5818 WILSON <b>PROJ.CATEGORY</b> STATEWIDE	I-795, US 264 TO I-95. PAVEMENT REHABILITATION. MODIFY PROJECT LIMITS AND COSTS.	CONSTRUCTION	FY 2019 - <u>\$3,000,000</u> (NHPIM) \$3,000,000
I-5937 WILSON <b>PROJ.CATEGORY</b> STATEWIDE	I-795, WAYNE COUNTY TO US 264. PAVEMENT REHABILITATION. <u>ACCELERATE CONSTRUCTION FROM FY 24 TO FY 18</u> <u>AND MODIFY LIMITS OF PROJECT.</u>	CONSTRUCTION	FY 2018 - <u>\$5,800,000</u> (NHPIM) \$5,800,000
* R-3410A JOHNSTON <b>PROJ.CATEGORY</b> REGIONAL	NC 42, US 70 BYPASS TO US 70 BUSINESS, WIDEN TO MULTI-LANES. <u>CONVERT TO DESIGN BUILD, ACCELERATE</u> <u>CONSTRUCTION FROM FY 22 TO FY 21.</u>	RIGHT-OF-WAY	FY 2021 - \$9,134,000 (STBG) FY 2021 - \$1,096,000 (STBG) FY 2021 - \$860,000 (STBG) FY 2022 - \$5,447,000 (STBG) FY 2023 - \$5,447,000 (STBG) FY 2024 - \$5,447,000 (STBG) FY 2024 - \$5,447,000 (STBG) \$27,431,000
* R-3410B JOHNSTON <b>PROJ.CATEGORY</b> REGIONAL	NC 42, NC 50 TO US 70 BYPASS, WIDEN TO MULTI- LANES. <u>CONVERT TO DESIGN BUILD, ACCELERATE</u> <u>CONSTRUCTION FROM FY 22 TO FY 21.</u>	RIGHT-OF-WAY	FY 2021 - \$5,562,000 (STBG) FY 2021 - \$667,000 (STBG) FY 2021 - \$1,575,000 (STBG) FY 2022 - \$9,975,000 (STBG) FY 2023 - \$9,975,000 (STBG) FY 2024 - <u>\$9,975,000</u> (STBG) \$37,729,000
R-5722 Johnston <b>Proj.category</b> Division	SR 1913 (WILSON'S MILLS ROAD), SR 1501 (SWIFT CREEK ROAD) TO EAST OF SR 1908 (FIRE DEPARTMENT ROAD). INTERSECTION IMPROVEMENTS AT WILSON'S MILLS ELEMENTARY SCHOOL. <u>TO MINIMIZE IMPACTS TO ADJACENT SCHOOL,</u> <u>DELAY CONSTRUCTION FROM FY 17 TO FY 18.</u>	CONSTRUCTION	FY 2018 - <u>\$1,000,000</u> (T) \$1,000,000

### **HIGHWAY PROGRAM**

### **STIP MODIFICATIONS**

### **DIVISION 4**

* R-5784 EDGECOMBE	VARIOUS, DIVISION 4 PROGRAM TO UPGRADE INTERSECTIONS TO COMPLY WITH THE AMERICANS	CONSTRUCTION	FY 2018 - FY 2018 -	\$800,000 \$200,000	(TAP) (O)
HALIFAX JOHNSTON	WITH DISABILITIES ACT (ADA) USING TRANSPORTATION ALTERNATIVES (TA) FUNDS.		_	\$1,000,000	. ,
NASH	ADD CONSTRUCTION IN FY 18 NOT PREVIOUSLY				
WAYNE WILSON	PROGRAMMED.				
PROJ.CATEGORY DIVISION					
BINICION					

* U-5996	SR 1603 (OLD CARRIAGE ROAD), GREEN HILLS ROAD	<b>RIGHT-OF-WAY</b>	FY 2019 -	\$3,609,000	(T)
NASH	TO SR 1770 (EASTERN AVENUE). ADD CENTER TURN		FY 2019 -	\$1,000,000	(T)
PROJ.CATEGORY	LANE AND WIDEN US 64 BRIDGE OVER SR 1603.	CONSTRUCTION	FY 2020 -	\$7,980,000	(T)
DIVISION	TO COORDINATE WITH SCHEDULE FOR R-5720, DELAY		FY 2021 -	\$7,980,000	(T)
	RIGHT-OF-WAY FROM FY 18 TO FY 19.		FY 2022 -	\$7,980,000	(T)
				\$28,549,000	

#### **DIVISION 5**

* R-5785	VARIOUS, DIVISION 5 PROGRAM TO UPGRADE	CONSTRUCTION	FY 2018 -	\$800,000 (TAP)	
DURHAM	INTERSECTIONS TO COMPLY WITH THE AMERICANS		FY 2018 -	\$200,000 (S(E))	
FRANKLIN	WITH DISABILITIES ACT (ADA) USING			\$1,000,000	
GRANVILLE	TRANSPORTATION ALTERNATIVES (TA) FUNDS.				
PERSON	ADD CONSTRUCTION IN FY 18 NOT PREVIOUSLY				
VANCE	PROGRAMMED.				
WAKE					
WARREN					
PROJ.CATEGORY					

DIVISION

#### **HIGHWAY PROGRAM**

#### **STIP MODIFICATIONS**

### **DIVISION 5**

* U-4727	VARIOUS, DURHAM-CHAPEL HILL-CARRBORO	PLANNING	FY 2018 -	\$1,738,000	(STBGDA)
CHATHAM	METROPOLITAN PLANNING ORGANIZATION		FY 2018 -	\$435,000	(L)
DURHAM	(DCHCMPO) PLANNING ALLOCATION AND UNIFIED			\$2,173,000	
ORANGE	WORK PROGRAM.				
PROJ.CATEGORY	ADD STBGDA FUNDS IN FY 18 NOT PREVIOUSLY				
DIVISION	PROGRAMMED, AT REQUEST OF MPO TO				
	SUPPLEMENT PLANNING ACTIVITIES.				

#### **DIVISION 6**

* R-5786	VARIOUS, DIVISION 6 PROGRAM TO UPGRADE	CONSTRUCTION	FY 2018 -	\$800,000	(TAP)
BLADEN	INTERSECTIONS TO COMPLY WITH THE AMERICANS		FY 2018 -	\$200,000	(O)
COLUMBUS	WITH DISABILITIES ACT (ADA) USING			\$1,000,000	
CUMBERLAND	TRANSPORTATION ALTERNATIVES (TA) FUNDS.				
HARNETT	ADD CONSTRUCTION IN FY 18 NOT PREVIOUSLY				
ROBESON	PROGRAMMED.				
PROJ.CATEGORY					
DIVISION					

#### **DIVISION 7**

* R-5787	VARIOUS, DIVISION 7 PROGRAM TO UPGRADE	CONSTRUCTION	FY 2018 -	\$800,000	(TAP)
ALAMANCE	INTERSECTIONS TO COMPLY WITH THE AMERICANS		FY 2018 -	\$200,000	(S(E))
CASWELL	WITH DISABILITIES ACT (ADA) USING			\$1,000,000	
GUILFORD	TRANSPORTATION ALTERNATIVES (TA) FUNDS.				
ORANGE	ADD CONSTRUCTION IN FY 18 NOT PREVIOUSLY				
ROCKINGHAM	PROGRAMMED.				
PROJ.CATEGORY					

PROJ.CATEG

### **HIGHWAY PROGRAM**

#### **STIP MODIFICATIONS**

#### **DIVISION 8**

* R-5788VARIOUS, DIVISION 8 PROGRAM TO UPGRADECONSTRUCTCHATHAMINTERSECTIONS TO COMPLY WITH THE AMERICANSINTERSECTIONS TO COMPLY WITH THE AMERICANSHOKEWITH DISABILITIES ACT (ADA) USINGLEETRANSPORTATION ALTERNATIVES (TA) FUNDS.MONTGOMERYADD CONSTRUCTION IN FY 18 NOT PREVIOUSLYMOOREPROGRAMMED.RANDOLPHRICHMONDSCOTLANDPROJ.CATEGORYDIVISION	CTION FY 2018 - FY 2018	\$800,000 <u>\$200,000</u> \$1,000,000	(TAP) (S(E))
--	----------------------------	--	-----------------

#### **DIVISION 9**

* R-5789	VARIOUS, DIVISION 9 PROGRAM TO UPGRADE	CONSTRUCTION	FY 2018 -	\$800,000	(TAP)
DAVIDSON	INTERSECTIONS TO COMPLY WITH THE AMERICANS		FY 2018 -	\$200,000	(S(E))
DAVIE	WITH DISABILITIES ACT (ADA) USING			\$1,000,000	
FORSYTH	TRANSPORTATION ALTERNATIVES (TA) FUNDS.				
ROWAN	ADD CONSTRUCTION IN FY 18 NOT PREVIOUSLY				
STOKES	PROGRAMMED.				
PROJ.CATEGORY					
DIVISION					

#### **DIVISION 10**

U-5804B	SR 3448 (SOUTH TRADE STREET), FOUR MILE CREEK	CONSTRUCTION	FY 2018 -	\$4,925,000 (T	Γ)
MECKLENBURG	TO WEDDINGTON ROAD. WIDEN TO FOUR-LANES.			\$4,925,000	
PROJ.CATEGORY	COST INCREASE EXCEEDING \$2 MILLION AND 25%				
DIVISION	THRESHOLDS				

# HIGHWAY PROGRAM STIP DELETIONS

### **DIVISION 2**

U-5953	NC 102, AYDEN ELEMENTARY SCHOOL. CONSTRUCT	RIGHT-OF-WAY	FY 2019 -	\$100,000 (T	Γ)
PITT	RIGHT TURN LANE.		FY 2019 -	\$100,000 (T	Γ)
PROJ.CATEGORY	DELETE, WORK TO BE ACCOMPLISHED UNDER STATE	CONSTRUCTION	FY 2020 -	<u>\$300,000</u> (T	Γ)
REGIONAL	HIGHWAY FUNDED PROJECT.			\$500,000	

### ITEM N SUMMARY

\$90,926,00	PROJECTS	6	ADDITION S
	PROJECTS	30	MODIFICATION S
\$500,00	PROJECTS	1	<b>DELETION S</b>
\$90,426,00	PROJECTS	37	

SUMMARY: There are a total of 35 agreements for approval by the Board of Transportation.

Statewide

North Carolina Department of Information Technology (NCDIT)	This Interagency Agreement is for NCDIT to provide funding in the amount of \$850,000 to the Department to procure three (3) SAP CRM resources to support the SAP CRM Grants Solution utilized by multiple state agencies. The Department will provide employee space, telephone, parking, and computer resources in accordance with the necessary and essential job duties and responsibilities associated with such duties.
Division 2	
City of Greenville Pitt County U-5875 44677.1.1 44677.2.1 44677.3.1	This Project consists of Roadway Improvements on SR 1203 (Allen Road) from SR 1467 (Stantonsburg Road) to US 13 (Dickinson Avenue Extension) to widen to multi- lanes. The Department shall prepare the environmental and/or planning document, Project plans and specifications, construct the Project, and acquire any needed right of way. The Municipality shall relocate and adjust any municipally- owned utilities. At the request of the Municipality, the Department shall include in its contract the construction of sidewalk along portions of Allen Road. The Municipality shall reimburse the Department 40% of the actual cost of the work. The estimated reimbursement from the Municipality is \$120,040.
Divisions 2 and 4	
Carolina Coastal Railway, Inc. (CLNA) Norfolk Southern Railway (NSR) Beaufort, Nash, and Pitt Counties 80000.1.4.49	This Rail Agreement consists of the approval of Freight Rail & Rail Crossing Safety Improvement (FRRCSI) funds for rail improvements on CLNA and NSR track. Improvements include the upgrading of bridge decks at mileposts NS 126.1, BH 3.5, BH 4.5, BH 7.8 in Beaufort County; and mileposts NS 143.7, NS 143.9, and NS 146.5 in Pitt County. In addition, the project will replace rail and crossties between mileposts ABA 130 – MP ABA 132 in Nash County. CLNA will be responsible for performing all of the work. The Department will participate in the total cost of the project up to \$375,475. The estimated cost of this project is \$750,950. As a condition of the award of funds, NSR and the Department will enter into a Contingent Interest Agreement and Instrument of Indebtedness to secure lien on the project assets for five (5) years.

Division 3

Town of Carolina Beach New Hanover County U-5534E 44096.1.F6 44096.2.6 44096.3.6	This Project consists of the design and construction of a multi- use path that begins at Mike Chappell Park extends along the existing cleared fire path and terminates at Greenville Avenue, and the Harper Avenue bike lanes will consist of a bicycle boulevard on existing pavement on each side of Harper Avenue from Dow Road to Lake Park Boulevard. This Supplemental Agreement is to increase funding for the Project. The Department's original participation was \$140,843. The Department agrees to reimburse the Municipality an additional \$110,589 (80%) for a total of \$251,432 in STBGA-DA funds. The Municipality's original participation was \$35,211. The Municipality will provide an additional \$27,647 (20%) for a total of \$62,858 as their local match, and all costs that exceed the total available funding.
Wilmington Terminal Railway (WTRY) North Carolina State Port Authority (NCSPA) New Hanover County 80000.1.4.53	This Rail Agreement consists of the approval of Freight Rail & Rail Crossing Safety Improvement (FRRCSI) funds for the modernization of 1,230 ft. of existing track on Track 1, and 3,020 ft. of track on Track 18 on the NCSPA right-of-way. The WTRY has a leasehold agreement on the property where work is to be completed. The NCSPA will be responsible for performing the work. The Department will participate in the total cost of the project up to \$625,273. The estimated cost of the project is \$1,250,545.
Town of Carolina Beach New Hanover County U-5534L 44096.1.F13 44096.2.13 44096.3.13	This Project consists of the construction of a 10 ft. wide multi- use path from Greenville Avenue to Alabama Avenue. This Supplemental Agreement is to increase funding for the Project. The Department's original participation was \$665,483. The Department agrees to reimburse the Municipality an additional \$56,756 (80%) for a total of \$722,239 in STBGA-DA funds. The Municipality's original participation was \$166,371. The Municipality will provide an additional \$14,189 (20%) for a total of \$180,560 as their local match, and all costs that exceed the total available funding.
City of Wilmington New Hanover County SR-5001CL 40924.3.88	This Project consists of construction for sidewalk and intersection crossing improvements on South 13th Street in New Hanover County. The Municipality is responsible for all phases of the Project. The Department's original participation was \$390,000 (100%) in Safe Routes to School Funds. The Department agrees to reimburse the Municipality an additional \$399,719 (80%) in TAP funds. The Municipality will provide \$99,930 (20%) as their local match, and all costs that exceed the total available funding. The Project completion date is also extends to December 13, 2019, in lieu of March 31, 2018.

Division 3, cont.

Town of Burgaw Pender County 44493	This Project consists of the installation of concrete sidewalk along West Satchwell Street to US 117 Business (Walker Street) & along US 117 Business (Walker Street) from West Satchwell Street to the Pender Senior Center. This Supplemental Agreement is to increase funding for the Project. The Department's original participation was \$306,000. The Department agrees to reimburse the Municipality an additional \$294,000 for a total of \$600,000 in Contingency funds. Costs that exceed this amount shall be borne by the Municipality.
Division 4	
Town of Smithfield Johnston County U-5999 47117.1.1 47117.2.1 47117.3.1	This Project consists of roadway improvements on Kellie Drive from north of SR 1923 (Booker Dairy Road) to SR 1003 (Buffalo Road). The Department shall prepare the environmental and/or planning document, Project plans and specifications, construct the Project, and acquire any needed right of way. The Municipality shall relocate and adjust any municipally-owned utilities. At the request of the Municipality, the Department shall include in its contract the construction of sidewalk along both sides of Kellie Drive. The Municipality shall reimburse the Department 30% of the actual cost of the work. The estimated reimbursement from the Municipality is \$47,866.
Division 5	
City of Durham Durham County C-5605H 43725.1.7 43725.3.9	This Project consists of the design and installation of pedestrian and vehicle way-finding signage including kiosks, vehicular guidance signs, and dynamic variable message signs to facilitate navigation to points of interest and parking in Durham. The Municipality is responsible for all phases of the Project. The Department shall reimburse 80% (\$556,600) of eligible expenses from CMAQ funds. The Municipality shall provide the 20% (\$139,150) local match and all costs that exceed the total available funding.
City of Durham and U.S Department of Transportation Durham County	This Agreement was entered under the Consolidated Appropriations Act, 2014 for the National Infrastructure Investments, referred to as TIGER Discretionary Grant Program. This Supplemental Agreement is to provide the changes to the project's schedule. The period of performance end date is December 31, 2018 in lieu of February 1, 2018.

Division 5, cont.

City of Durham Durham County U-4727 37705.1.3	This Project consists of a planning study for the Duke Belt Line Trail. This Supplemental Agreement is to extend the completion date of the Project to December 31, 2018 in lieu of February 1, 2018.
City of Raleigh Wake County P-5500 44092	On July 17, 2014, the Department and the City of Raleigh entered into a Rail Municipal Agreement for the construction of the Raleigh Union Station, which was supplemented on December 5, 2014, April 25, 2016, and June 8, 2017. This Rail Supplemental Agreement No. 4 to the Municipal Agreement will increase the Department's participation in the project, using State funds, from \$9,000,000 to an amount up to and not to exceed \$11,900,000. The additional funds are needed to cover the installation of a new electric style track switch heater in multiple locations within the RUS track network along with the installation of a supplemental underground storm water collection and distribution system.
CSX Transportation, Inc. (CSXT) Wake County P-5707 44643	This Rail Agreement consists of the permanent closure of the at-grade railroad crossing of Rogers Road (SR 2052, Crossing # 633 905Y, milepost S 142.53). CSXT will perform all work within the railroad right-of-way. The Department will perform all work outside of the railroad right-of-way. The at-grade railroad crossing will be closed upon the completion of a roadway bridge grade separation, which will be executed under a separate agreement between CSXT and the Department. The total estimated cost of the project is \$9,000,000.
CSX Transportation (CSXT) Wake County P-5707 44643	This Rail Agreement consists of the construction of a new grade separation on Rogers Road (SR 2052) in Wake Forest involving approximately a 0.50 mile section of existing Rogers Road (SR 2052), and a roadway bridge structure of approximately 200 ft. in length over the CSXT S-Line track. The Department will construct an overhead crossing at separated grades. The construction will include all specified work including grading, drainage, and surfacing in connection therewith. The work will include the superstructure and substructure, handrails, highway wearing surface, approaches, appurtenant, and other related facilities across CSXT's tracks and property. The estimated cost of the project is \$12,290,000.

### Division 6

City of Fayetteville Cumberland County U-4405 39049.1.1 39049.2.1 39049.3.1	This Project consists of Roadway Improvement on US-401 (Raeford Road) from West of Hampton Oaks Drive to east of Fairway Drive. The Department shall prepare the environmental and/or planning document, Project plans and specifications, construct the Project, and acquire any needed right of way. The Municipality shall relocate and adjust any municipally-owned utilities. At the request of the Municipality, the Department shall include in its contract the construction of sidewalk along both sides of Raeford Road, Bus Stop Pads and Drainage Improvements. The Municipality shall reimburse the Department 50% of the actual cost for sidewalk Betterment. The Municipality shall reimburse the Department 100% of the actual cost for all other Betterments. The estimated reimbursement from the Municipality is \$528,869.
RJ Corman Carolina Lines (RJCS) Columbus County 80000.1.4.44	This Rail Agreement consists of the approval of Freight Rail & Rail Crossing Safety Improvement (FRRCSI) funds for rail improvements on RJCS track. The improvements include the hardening of the railroad through rail joint elimination from milepost 310.65 to milepost 301.25 in the Conway Subdivision, milepost 311.5 to milepost 299 in the Mullins Subdivision, the upgrading of the signal system at milepost 310.37 and milepost 310.26 in the Conway Subdivision, and bridge modernization at milepost 300.3. RJCS will be responsible for performing all of the work. The Department will participate in the total cost of the project up to \$411,400. The estimated cost of this project is \$822,800.
Division 7	
City of Greensboro Guilford County U-2525C 34821.3.7	This Project consists of construction of the Greensboro Eastern Loop from US 29 to SR 2303 (Lawndale Drive). The Department is responsible for all phases of the Project. At the request of the Municipality, the Department shall include in its contract the construction of sidewalk on Yanceyville Street and Elm Street. The Municipality shall reimburse the Department 50% of the actual cost for sidewalk Betterment. The estimated reimbursement is \$63,755. This item supersedes the item approved on the 12/7/2017 Board agenda.

Division 8

Town of Siler City Chatham County EB-5734 51057.1.1 51057.3.1	This Project consists of sidewalk construction along south side of SR 2103 (East Raleigh Street) from South 6th Avenue to South 10th Avenue and construction of a multi- use side-path along the south side of SR 2103 (East Raleigh Street) from South 10th Avenue to US 64 (East 11th Street) in Siler City. The Municipality is responsible for all phases of the Project. The Department shall reimburse 80% (\$696,000) of eligible expenses from TAP funds. The Municipality shall provide the 20% (\$174,000) local match and all costs that exceed the total available funding.
Atlantic & Western Railway (ATW) Lee County 80000.1.4.55	This Rail Agreement consists of the approval of Freight Rail & Rail Crossing Safety Improvement (FRRCSI) funds for the replacement of four (4) turnouts at the Sanford Yard on the ATW. The ATW will be responsible for performing all of the work. The Department will participate in the total cost of the project up to \$191,500. The estimated cost of this project is \$383,000.
Aberdeen and Rockfish Railroad Company (AR) Hoke County 80000.1.4.50	This Rail Agreement consists of the approval of Freight Rail & Rail Crossing Safety Improvement (FRRCSI) funds for rail improvements on AR track. The improvements include upgrading of worn track from milepost ML 28.15 to milepost ML 28.95 to 136 lb. rail. The AR will be responsible for performing all of the work. The Department will participate in the total cost of the project up to \$160,904. The estimated cost of this project is \$321,808.
Town of Aberdeen Moore County EB-5741 51064.1.1 51064.3.1	This Project consists of the construction of a mid-block crosswalk, median refuge island, and installation of a pedestrian signal on US 1/US 15/US 501 in Aberdeen. The Municipality is responsible for all phases of the Project. The Department shall reimburse 80% (\$80,000) of eligible expenses from TAP funds. The Municipality shall provide the 20% (\$20,000) local match and all costs that exceed the total available funding.

Divisions 8 and 10

Aberdeen, Carolina & Western Railroad (ACWR) Norfolk Southern Railway (NSR) Cabarrus, Moore, Montgomery, and Stanly Counties 80000.1.4.46	This Rail Agreement consists of the approval of Freight Rail & Rail Crossing Safety Improvement (FRRCSI) funds for rail improvements on ACWR track. The improvements consist of the upgrading of 4 bridges at milepost 366.9 in Cabarrus County, and mileposts 348.8, 353.5 and 353.8 in Stanly County. The project will also upgrade a switch from 85 lb. to 100 lb. rail at milepost 55.1, and upgrade a storage track switch from 100 lb. to 132 lb. rail at milepost 33.6 in Moore County. Additionally, the #8 switch at milepost 367.8 in Cabarrus County will be upgraded and the shop at milepost 33 in Montgomery County will receive maintenance. The ACWR will be responsible for performing all of the work. The Department will participate in the total cost of the project up to \$452,160. The estimated cost of this project is \$904,321. As a condition of the award of funds, NSR and the Department will enter into a Contingent Interest Agreement and Instrument of Indebtedness to secure a lien on the project assets for five (5) years.
Division 9	
Town of Landis Rowan County EB-5813 44665.1.1 44665.3.1	This Project consists of the construction of a greenway beginning at Ryder Avenue and ending at Lake Corriher Wilderness Park. The Municipality is responsible for all phases of the Project. The Department shall reimburse 80% (\$1,401,862) of eligible expenses from TAP funds. The Municipality shall provide the 20% (\$350,465) local match and all costs that exceed the total available funding.
Divisions 9 and 11	
Yadkin Valley Railroad Company (YVRR) Norfolk Southern Railway (NSR) Forsyth, Stokes, Surry, and Wilkes Counties 80000.1.4.51	This Rail Agreement consists of the approval of Freight Rail & Rail Crossing Safety Improvement (FRRCSI) funds for rail improvements on YVRR track. The improvements consist of replacing existing worn rail in a curve from milepost K 73.2 to milepost K 73.9 using 136 lb. rail, and the replacement of approximately 12,000 cross ties from milepost K 37 to milepost K 100, and from milepost CF 0 to milepost CF 31. In addition, there will be approximately 29,040 ft. of surfacing completed from milepost K 74.5 to milepost K 80. The YVRR will be responsible for performing all of the work. The Department will participate in the total cost of the project up to \$605,237. The estimated cost of this project is \$1,210,473. As a condition of the award of funds, NSR and the Department will enter into a Contingent Interest Agreement and Instrument of Indebtedness to

Division 10

City of Kannapolis Cabarrus County Y-4810K 47269.3.1	This Project consists of the Norfolk Southern Mainline grade crossing separation at Rogers Lake Road, Crossing #724 408Y, in Kannapolis. At the request of the Municipality, the Department shall include provisions in the construction contract for the contractor to adjust and/or relocate municipally-owned water lines. The Municipality shall reimburse the Department the entire cost of said utility work. The estimated reimbursement from the Municipality is \$500,000.
Town of Huntersville Mecklenburg County U-5114 42376.3.1	This Project consists of intersection improvements on US 21 (Statesville Road) and SR 2136 (Gilead Road). The Department shall acquire any needed right of way and construct the Project. The Municipality shall relocate and adjust any municipally-owned utilities. At the request of the Municipality, the Department shall include in its construction contract the construction of new sidewalk and Betterments. The estimated cost to the Municipality is \$114,525.
Town of Locust Stanly County EB-4717 43685.1.1 43685.3.1	This Project consists of construction of sidewalk along Market Street. The Municipality is responsible for all phases of the project. The Department shall reimburse 100% of the approved eligible costs from SRTS funding, not to exceed \$250,000. The Municipality will be responsible for all costs that exceed the total available funding.
Town of Matthews Mecklenburg County EB-5783 46429.1.1 46429.3.1	This Project consists of the construction of a multi-use path along Sam Newell Road from Rice Road to Crown Point Elementary School. The Department shall reimburse 80% of approved eligible costs from STBG-DA funds, not to exceed \$960,000. The Municipality will provide the 20% (\$240,000) local match and all costs that exceed the total available funding.
City of Charlotte Mecklenburg County C-5613A 43735.3.3	This Project consists of the purchase and installation of bike-sharing stations around the City of Charlotte. The Municipality shall be responsible for all phases of the Project. The Department shall contribute 78% (\$1,000,000) of approved eligible costs from the CMAQ funds allocation. The Municipality shall provide the 22% (\$282,051) local match and all costs that exceed the total estimated cost of \$1,282,051.

Division 12

This Rail Agreement consists of the approval of Freight Rail & Rail Crossing Safety Improvement (FRRCSI) funds for rail improvements on ARC track. The improvements include the upgrading of approximately 4,500 ft. of existing rail to 136 lb. rail, and the upgrading of 9 switches to 136 lb. rail. The Project also includes the rebuilding of track for the Meacham Road at-grade crossing, installation of insulated joints, removal of an unused switch on the NS/ARC interchange passing track, and approximately 6,300 ft. of surfacing. The ARC will be responsible for performing all of the work. The Department will participate in the total cost of the project up to \$465,000. The estimated cost of this project is \$930,339.
This Rail Agreement consists of the clearing the P&N rail corridor of heavy vegetation to open line of sight distances at all grade crossings and the repair, replacement, and/or adjustment of drainage issues at numerous locations. The PNRW will perform all the work. The Department will reimburse actual costs for all work performed by the PNRW in an amount not to exceed \$62,618.
This Rail Agreement consists of the approval of Freight Rail & Rail Crossing Safety Improvement (FRRCSI) funds to the PNRW for the construction of approximately 4,000 ft. of storage track at milepost 21.9, and the installation of eight (8) switches. The PNRW will perform the work. The Department will participate in the cost of the work up to \$920,000. The total estimated cost of the project is \$4,740,000.
This Rail Agreement consists of the approval of Freight Rail & Rail Crossing Safety Improvement (FRRCSI) funds to the GSMR for upgrading worn rail and the replacement of approximately 7,500 cross ties. The upgrades will be made to in-service track between mileposts T 47 and T 87, while also restoring service from mileposts T 88.01 to T 89.01. The GSMR will perform the work. The Department will participate in the cost of the work up to \$627,905. The total estimated cost of the project is \$1,255,809.

Division 14, cont.

Blue Ridge Southern Railroad (BLU) Haywood and Jackson Counties 80000.1.4.47 This Rail Agreement consists of the approval of Freight Rail & Rail Crossing Safety Improvement (FRRCSI) funds for rail improvements on BLU track. The improvements include the modernization of bridges to maintain existing 286K capacity. The project will modernize bridges at mileposts T 15.7, T 38.0, T 40.3, and T 44. The BLU will be responsible for performing all of the work. The Department will participate in the total cost of the project up to \$904,800. The estimated cost of the project is \$1,809,600.

SUMMARY: There are a total of 17 agreements for informational purposes only.

Division 3

LidI US, LLC New Hanover County 36249.3655	This Project consists of review and inspection of a traffic signal installation at the intersection at US 74 (Eastwood Road) & Cavalier Drive related to the Village at Cambridge Development. The Developer shall reimburse the Department 100% of the cost of the Department's review and inspection of the signals. The estimated reimbursement is \$10,000.
City of Wilmington New Hanover County 36249.3861	This Project consists of the installation of new pavement markings on 5th Avenue (city street) from US 17 (Market Street) to Willard Street (non-system). The Department shall be responsible for all phases of the Project. The Municipality shall reimburse the Department 100% of the cost of the work performed by the Department. The estimated reimbursement from the Municipality is \$5,000.
Division 5	
Town of Louisburg Franklin County C-5527 51041.1.1 51041.2.F1 51041.3.1	This Project consists of the construction of a pedestrian sidewalk from the current terminus at the midpoint of S. Main Street extending to the intersection of South Main Street and Highway 56 West in Louisburg. This Supplemental Agreement is to extend the completion date of the Project to 4/19/2020 in lieu of 4/19/2018.
Town of Louisburg Franklin County C-5568 50105.1.F1 50105.3.1	This Project consists of the construction of pedestian sidewalks on Johnson Street, Wade Avenue, and Bidkett Boulevard in Louisburg. The Municipality is responsible for all phases of the project. This Supplemental Agreement is to extend the completion date of the Project to 4/19/2020 in lieu of 7/31/2017.
InvenTrust Property Management, Inc. Wake County 36249.3856	This Project consists of the upgrade of the traffic signal at NC 55 and Green Level West Road/High House Road. The Department will review the traffic signal plans and inspect the traffic signal installation. The Developer shall reimburse the Department 100% of the cost of the work performed by the Department. The estimated reimbursement is \$5,000.

Division 5, con't.

IKEA Property, INC. Wake County 36249.3855	This Project consists of upgrading of the signals at 1) Cary Towne Boulevard at Convention Drive and 2) Walnut Street at Cary Towne Mall; and installing signals at 1) I-40 Westbound Ramps at Cary Towne Boulevard and 2) I-40 Eastbound Ramps at Cary Towne Boulevard. The Developer shall reimburse the Department 100% of the cost of the work performed by the Department. The estimated reimbursement is \$15,000.
Division 6	
Hawkeye Enterprises, LLC Cumberland County W-5206AA 45336.3.FR27	This Project consists of the roadway improvements including turn lanes, signals, drainage and striping at NC (Main Street/Hope Mills Road) from SR 1112 (Rockfish Road) to SR 1003 (Camden Road). The Department shall be responsible for all phases of the Project. The Municipality shall reimburse the Department 100% of the cost of the work performed by the Department. The estimated reimbursement from the Municipality is \$200,000.
Division 8	
Town of Aberdeen Moore County R-4073 34613.3.14	This Project consists of groundwater remediation near Highway 211 off Lockly Drive in Aberdeen. This Supplemental Agreement is to extend the completion date of the Project to 1/17/2019 in lieu of 1/17/2018.
Chatham Park Investors, LLC Chatham County 36249.3815	This Project consists of the widening of existing roadways and constructing future transportation facilities in the Chatham Park development. All preliminary and construction engineering, inspection, administration, and labor shall be the responsibility of the Developer. The Department is responsible for providing technical oversight and review. The Developer shall reimburse the Department 100% of the cost of the work performed by the Department. The estimated reimbursement is \$25,000.
Division 9	
Town of Mocksville Davie County 36249.3808	This Project consists of upgrading the traffic signal at US 158/Depot Street to a mast arm installation and relocating the traffic signal cabinet. This Supplemental Agreement is to incorporate design changes for street luminaries added to the work. The Municipality will pay for the additional design changes in the amount of \$13,200.

Division 10

Rodden Square, LP Mecklenburg County U-2507A 34811.3.FD5	This Project consists of roadway and pedestrian improvements on SR 2467 (Mallard Creek Road) at Rodden Square Apartments in conjunction with Project U-2507A. The Developer shall reimburse the Department a fixed amount of \$155,746 for the additional work incorporated into the project as requested by the Developer.
Village of Marvin Union County 2018CPT.10.02.20901.1	This Project consists of resurfacing state roads in the Weddington Chase, Oakbrook and Canterfield Creek Subdivisions. The Department is responsible for all phases of the project. The Municipality shall participate in the costs of the project in the amount of \$193,412.55. The estimated cost of the project is \$694,592.91.
Oakhurst Properties Two, LLC Mecklenburg County 36249.3858	This Project consists of the modification of an existing traffic signal located at the intersection of Statesville Road (US 21) and Bailey Road (SR 2415). The Department will review the traffic signal plans and inspect the traffic signal installation. The Developer shall reimburse the Department 100% of the cost of the work performed by the Department. The estimated reimbursement is \$5,000.
Sparrow Partners Mecklenburg County 36249.3859	This Project consists of the installation of a traffic signal at the intersection of SR 2459 (Eastfield Road) and Highland Creek Parkway. The Department will review the traffic signal plans and inspect the traffic signal installation. The Developer shall reimburse the Department 100% of the cost of the work performed by the Department. The estimated reimbursement is \$5,000.
MC Multifamily Owner, LLC Mecklenburg County 36249.3860	This Project consists of the installation of a traffic signal at the intersection of SR 2467 (Mallard Creek Road) and SR 6031 (Odell School Road). The Department will review the traffic signal plans and inspect the traffic signal installation. The Developer shall reimburse the Department 100% of the Department's work. The estimated reimbursement is \$5,000.
City of Charlotte Mecklenburg County U-6084 47618.1.1 47618.2.1 47618.3.1	This Project consists of construction of sidewalk of a multi- use path along SR 2004 (Mt. Holly-Huntersville Road) in Charlotte. The Department is responsible for all phases of the project. The Municipality shall reimburse the Department 100% of all work performed by the Department. The estimated reimbursement is \$25,015.

Division 13

U.S. Forest Service Buncombe County 13-CO-11081116-002 This is a request for the Department to modify the existing agreement by extending the performance period to July 7, 2018.

Approval of Municipal Street System Changes

There will be no municipal street system changes presented for approval at the January 2018 Board meeting.

<u>No.</u>		Enacted Page No.
1	Preliminary Right of Way Plans	R-1
2	Final Right of Way Plans	R-2 & R-3
3	Revisions of Final Right of Way Plans	R-4
4	Approval of Conveyance of Highway Right of Way Residues	R-5
5	Approval of Conveyance of Surplus Highway Right of Way	R-6
6	Approval of Conveyance of Permanent Utility Easement	R-7

#### **Preliminary Right of Way Plans**

The Preliminary Right of Way Plans for the below projects, including Secondary Roads and Industrial Access Roads, provide for the construction, design, drainage and control of access as shown on the respective plans.

Based upon the recommendations of the Manager of the Right of Way Unit, the Board finds that such rights of way as shown on these preliminary plans and drawings, including existing public dedicated right of way, are for a public use and are necessary for the construction of said projects.

The rights of way for the location, construction, relocation, and control of access of highways embraced in the below projects shall be as shown in detail on the preliminary right of ways plans and drawings for said projects on file in the Right of Way Branch in the Department of Transportation in Raleigh.

The Board finds such right of way acquisition to be necessary and hereby authorizes the Right of Way Branch to acquire right of way on the below projects either by negotiation or by condemnation through the Attorney General's Office.

#### (Division 1)

Perquimans County; I.D. No. B-5606; Project No. 45561.2.1: Bridge No. 11 over Castleton Creek on SR 1338

#### (Division 2)

Pitt County; I.D. No. B-4789; Project No. 38559.2.1: Bridges No. 164 over Grindle Creek on SR 1424

#### (Division 7)

**Guilford County; I.D. No. B-5356; Project No. 46070.2.1:** Bridge No. 299 over South Buffalo Creek on I-40/I-85

3 PROJECT(S)

#### Final Right of Way Plans

Right of way acquisition in accordance with the preliminary right of way plans on file in

the Right of Way Unit has been determined to be necessary for public use and was authorized

by the Board. Certain changes in the right of way have necessitated alteration of the

preliminary right of way plans. Final plans have been prepared and provide for the construction,

design, drainage and control of access for these projects. The Board finds that such rights of

way and control of access as shown on the final plans are for a public use and are necessary

for construction. The sections of roads which were shown on the preliminary plans as sections

of roads to be abandoned are hereby abandoned and removed from the State Highway System

for Maintenance upon the completion and acceptance of the project.

The rights of way for the location, design and construction of highways embraced in the

following projects shall be as shown in detail on the final plans for said projects as follows:

#### (Division 3)

#### Project No. 33808.2.1; Sampson County; I.D. No. B-4637:

Grading, paving, drainage and structures on Bridges No. 325 & 326 over Little Coharie Creek overflow and Bridge No. 327 over Little Coharie Creek on SR 1409 (Old Salemburg Road) with the right of way indicated upon the final plans for said project.

#### (Division 4)

#### Project No. 34929.2.5; Johnston County; I.D. No. U-3334B:

Grading, drainage, paving, culvert and signals in Smithfield = SR 1923 (Booker Dairy Road) from SR 1003 (Buffalo Road) to US 301 with the right of way indicated upon the final plans for said project.

#### Project No. 44366.2.1; Johnston County; I.D. No. U-5795:

Drainage, paving, grading and signals on SR 2302 (Ricks Road) from US 70 to US 301. Widen to three lanes with the right of way indicated upon the final plans for said project.

#### (Division 5)

#### Project No. 50143.2.1; Wake County; I.D. No. W-5522:

Grading, paving, drainage, and culvert on SR1656 (Trinity Road) at SR 1658 (Youth Center Drive) intersection in Raleigh. Construct pedestrian tunnel with the right of way indicated upon the final plans for said project.

#### Project No. 40110.2.1; Durham County; I.D. No. B-4943:

Grading, drainage, paving and structure on Bridge No. 20 over Dial Creek on SR 1616 with the right of way indicated upon the final plans for said project.

#### Final Right of Way Plans (continued)

#### (Division 10)

#### Project No. 50081.2.1; Mecklenburg County; I.D. No. U-5526A:

Grading, drainage, milling, paving and ITS on US 74 (Independence Boulevard) from I-277 to Wallace Lane convert bus lanes to reversible managed lanes with the right of way indicated upon the final plans for said project.

#### Project No. 32638.2.2; Anson County; I.D. No. B-2506:

Structure, grading, paving and drainage on Bridge No. 8 over Brown Creek on SR 1627 with the right of way indicated upon the file plans for said project.

#### (Division 13)

#### Project No. 38618.2.1; Yancey County; I.D. No. B-4848:

Grading, paving, drainage and culvert on Bridge No. 3 over Possum Trot Creek on SR 1128 (Possum Trot Road) with the right of way indicated upon the final plans for said project.

#### Project No. 48058.2.2; Yancey County; I.D. No. B-5864:

Drainage, paving, grading and structure on Bridge No. 49 over Browns Creek on NC 80 with the right of way indicated upon the file plans for said project.

#### **Revisions of the Final Right of Way Plans**

Right of way acquisition in accordance with the final right of way plans for the following projects has been determined to be necessary and authorized by the Board. Plans are on file at the Office of the Secretary to the Board of Transportation as an addendum to the minutes of the meetings hereinafter indicated.

Certain changes in right of way, construction and drainage easements, and control of

access have been necessitated by alterations in the construction plans of these projects.

Amended plan sheets for these projects have been prepared which provide for changes of

certain right of way areas, construction and drainage easements and control of access.

The Board finds that the revised areas of right of way, construction and drainage

easements and control of access, as shown on the amended plan sheets hereinafter set out,

are for a public purpose and are necessary for the construction of projects.

The right of way, construction and drainage easements and control of access are hereby

revised as shown on the plan sheets incorporated herein as an addendum, said projects, date

of original final approval, and revised right of way, easements and access being as follows:

#### (Division 5)

#### Project No. 34745.2.8; I.D. No. U-0071; Durham County:

Final Right of Way plans approved on the minutes of the November 6, 2014 Board of Transportation Meeting. Revised additional right of way, easements or control of access shown on plan sheet(s) 8 & 9 as presented at the January 4, 2018 Board of Transportation Meeting.

#### (Division 11)

#### Project No. 34518.2.FR1; I.D. No. R-2915A; Watauga/Ashe Counties:

Final Right of Way plans approved on the minutes of the September 3, 2015 Board of Transportation Meeting. Revised additional right of way, easements or control of access shown on plan sheet(s) 18 as presented at the January 4, 2018 Board of Transportation Meeting.

#### Approval of conveyance of Highway Right of Way Residues

It is hereby resolved, based upon the recommendation of the Manager of the Right of

Way Unit, that the following highway right of way conveyances are approved:

#### (Division 7)

# Project 34820.2.12, Parcel U-2524B 551B, Western Loop from I-40 to North of Bryan Blvd

#### **Guilford County**

Conveyance of an approximate 0.394-acre residue area to Mohamed A. Khalid for the high bid amount of \$4,500.00.

#### (Division 11)

Project 6.759001T, Parcel R-0529A 056, US 21 from N 194 in Boone to South Fork New River

#### Watauga County

Conveyance of an approximate 0.380-acre residue area to FS Holdings, Ltd., the only interested adjacent owner, for the appraised value of \$18,400.00.

#### (Division 12)

#### Project 8.2811601, Parcel U-2712 074, SR 2200 (Cox Road) from South of Duke Street to Armstrong Park Drive

#### **Gaston County**

Conveyance of an approximate 0.254-acre residue area to Richard T. Mathis and wife, Dorothy B. Mathis, the only interested adjacent owners, for the appraised value of \$1,925.00.

#### Approval of conveyance of Surplus Highway Right of Way

It is hereby resolved, based upon the recommendation of the Manager of the Right of

Way Unit that the following highway right of way conveyances are approved:

#### (Division 10)

#### Project 8.1647904, NC 51 near SR 3128 (Lawyers Road) in Mint Hill Mecklenburg County

Abandonment of an approximate 0.060-acre permanent drainage easement area to Brighton Square, LLC, an Alabama limited liability company for no monetary consideration.

#### Approval of conveyance of Permanent Utility Easement

It is hereby resolved, based upon the recommendation of the Manager of the Right of

Way Unit that the following highway right of way conveyances are approved:

#### (Division 14)

#### Project 41903.2.2, Parcel U-5105 018, SR 1770 (Shepard Street) Henderson County

The Department acquired an approximate 0.144-acre residue area from Phyllis E. Cone for construction near SR 1770 (Shepard Street). Bellsouth Telecomm, LLC dba AT&T NC has requested an approximate 0.0092-acre permanent utility easement for the relocation, installation, and maintenance of a VRAD telecommunication switch. The Department has determined that this conveyance would do minimal damage to the property. Bellsouth Telecomm, LLC dba AT&T NC has agreed to the conveyance for no monetary consideration.

#### CONVEYANCE OF PERMANENT UTILITY EASEMENT 1 PROJECT(S) \$ 0.00

19 PROJECT(S)

TOTAL: \$ 24,825.00

#### NORTH CAROLINA BOARD OF TRANSPORTATION RECOMMENDED ALLOCATION OF HIGHWAY MAINTENANCE APPROPRIATIONS FISCAL YEAR 2017 - 2018

There will be no Maintenance Allocation submitted to the Board for approval at the January 2018 Board meeting.

#### NORTH CAROLINA BOARD OF TRANSPORTATION

There will be no Item T submitted to the Board for approval at the January 2018 Board meeting.

#### NORTH CAROLINA BOARD OF TRANSPORTATION

There will be no Item V submitted to the Board for approval at the January 2018 Board meeting.

# ORTAT S ш PARTM $\triangleleft$ Ζ

# RESOLUTION FOR CONLEY CALL

**WHEREAS**, Conley Call was a native of Wilkes County and lived in North Wilkesboro for 86 years, passing away on December 9, 2017; and

**WHEREAS**, Conley was married to Jean Lackey for 49 years until her death and they had six children; then married Gracie Call and together they had eight children, twenty grandchildren and seven great-grandchildren; and

**WHEREAS**, for 53 years Conley was employed at American Drew in North Wilkesboro as senior vice president of Distribution and Purchasing; and

WHEREAS, in 1993 Conley was elected mayor of the Town of North Wilkesboro and served two, fouryear terms; and

WHEREAS, Conley was a retired colonel in the Army Reserve. He became a fireman in 1956 and served in the North Wilkesboro Fire Department as lieutenant, captain, assistant fire chief and then as chief until his retirement in 1993. He was a past commander of the North Wilkesboro Guard and a member of the National Army Reserve Officer's Association; and

WHEREAS, Conley served the community as a member of the Urban Renewal Commission and North Wilkesboro Housing Authority, vice-chairman of Wilkes Regional Medical Review Board (trustee); Wilkes County Board of Election, Wilkes Chamber of Commerce, president of Wilkes County United Way, Advisory Board and past chairman of Wilkes Community College and Wilkes Fireman's Association; and

WHEREAS, Conley was a 63-year member of the Union Odd Fellow Lodge, past Grand Master in N.C. and past Sovereign Grand Master of the Independent Order of Odd Fellows worldwide; past Grand Patriarch of N.C., past Master of North Wilkesboro Masonic Lodge, past member of Yorkrite-Scotchrite-Shrine, North Wilkesboro Lion's Club, Life Member of the N.C. Fire Chief's Association, Life Member of the Wilkes County Firemen's Association, and past member of the Virginia Carolinas Purchasing Association; and

**WHEREAS**, Conley served as a teacher at the John T. Wayland Sunday School Class, Deacon; past president of the Baptist Men's Brotherhood, past director of the Training Union and chairman of Brushy Mountain Baptist Association. He was also a member and served as a trustee for the Flint Hill Baptist Church of North Wilkesboro; and

**WHEREAS**, in 1950, Conley received an award for outstanding soldier of the year in Fort Jackson, S.C. In 1964, he received the Wilkes County Young Man of the Year Award. In 1995, he received the Arthritis Foundation Humanitarian Award; and

WHEREAS, the mayor and the board of commissioners of the Town of North Wilkesboro requested to honor and acknowledge Conley Call for his many services to the county, state and country by dedicating a portion of N.C. 268 in North Wilkesboro as the "Conley Call Highway."

#### NOW, THEREFORE, BE IT RESOLVED:

That the North Carolina Board of Transportation names a portion of N.C. 268 beginning at the intersection of N.C. 18 and ending at the North Wilkesboro city limits as the *Conley Call Highway*.

That appropriate signs will be erected at a suitable time.

Adopted this the 4th day of January 2018 by the North Carolina Board of Transportation.

Muchael S. Fo

Chairman

cretary of Transportation

# SPORTAT RAN Ľ EPARTMEN INA

# **RESOLUTION FOR FIRST LIEUTENANT GUY J. WINSTEAD**

**WHEREAS**, the Person County Board of Commissioners acknowledged and supported a request to dedicate a section of N.C. Highway 57 in Person County to commemorate First Lieutenant Guy J. Winstead, a World War I veteran; and

**WHEREAS**, First Lieutenant Winstead was born on August 29, 1896, in the Olive Hill community. He joined the United States Army and served with Company C, the 38th Infantry Regiment, 3rd Division, American Expeditionary Forces, near Chateau-Thierry, France during June and July 1918; and

**WHEREAS**, First Lieutenant Winstead led four patrols across the Marne River while exposed to heavy enemy machine-gun fire. On the second of these patrols, the boat was sunk and it was necessary to swim the river. While within the enemy lines, he and five others raided a German outpost, killing five of the enemy, and, in spite of heavy enemy fire, returned with a prisoner; and

WHEREAS, on July 15, 1918, First Lieutenant Winstead was killed in action by enemy fire shortly after leading his platoon under gas and shell fire to a position on a hill; and

**WHEREAS**, First Lieutenant Winstead was awarded posthumously by the President of the United States and authorized by the Act of Congress, the Distinguished Service Cross, the second highest award for heroism presented to a combat Army veteran; and

**WHEREAS**, the Person County Board of Commissioners requested the N.C. Board of Transportation's consideration to approve and designate a section of N.C. Highway 57 between Thomas Road (S.R. 1200) and the intersection of Concord Church Road (S.R. 1300) and Concord Ceffo Road (S.R. 1340) in honor of First Lieutenant Guy J. Winstead.

#### NOW, THEREFORE, BE IT RESOLVED:

That the North Carolina Board of Transportation names a section of N.C. Highway 57 between Thomas Road (S.R. 1200) and the intersection of Concord Church Road (S.R. 1300) and Concord Ceffo Road (S.R. 1340) as the *First Lieutenant Guy J. Winstead Highway*.

That appropriate signs will be erected at a suitable time.

Adopted this the 4th day of January 2018 by the North Carolina Board of Transportation.

muchant S. 1

Chairman

ecretary of Transportation



# **NORTH CAROLINA** Department of Transportation



Financial Update As of November 2017

David Tyeryar, Chief Financial Officer

January 3, 2018

# Financial Update SFYTD 2018 as compared SFYTD 2017

	Month over Month					Year to	e			
Dollars in Millions	Nover	nber '17	Nove	mber '16	Nove	ember '17	Nov	ember '16	\$ C	hange
Collections Expenditures	\$	464 464	\$	404 391	\$	2,225 2,356	\$	2,299 2,228	\$	(74) 128
Net Change	\$	-	\$	13	\$	(131)	\$	71	\$	(202)
G . I . I .					Nove	ember '17	Nov	ember '16		
Cash Balances:					¢	1 700	ሰ	1 400		
Trust Fund Highway Fund*					\$	1,720 225	\$	1,489 233		
Highway Fund*					<u>ф</u>		<u>ф</u>			
Totals					\$	1,945	\$	1,722		

\*Excludes bond proceeds held by Trustee & GARVEE Debt Service Reserve

2 Unaudited Financial Report

# Revenue Summary November 2017 (\$ in Millions)

								Year Ov	er Ye	ar		SFY Bu	dget
		vember 2017		vember 2016		)17-2018 Actual		16-2017 Actual		\$	%	Annual Budget	%
State & Federal Collections:													
Highway Fund *	\$	195.6	\$	165.5	\$	918.7	\$	892.8	\$	25.9	3%	2,191.0	42%
Highway Trust Fund *		131.4		120.4		644.8		620.4		24.4	4%	1,547.1	42%
Total State Funds		327.0		285.9		1,563.5		1,513.2		50.3	3%	\$ 3,738.1	42%
Federal Funds/Participation **		121.8		102.2		534.1		563.5		(29.4)	-5%	1,044.9	51%
GARVEE Reimbusement/NCTA		15.5		15.8		127.1		222.6		(95.5)	-	N/A	N/A
Total	\$	464.4	\$	403.8	\$	2,224.7	\$	2,299.2	\$	(74.5)	-3%	\$ 4,783.0	47%
								Year Ov	er Ye	ar		SFY Bu	dget
	No	vember	No	vember	20	017-2018	20	16-2017				 Annual	
* Memo		2017		2016		Actual		Actual		\$	%	Budget	%
Highway Fund & Trust Fund Details													
Motor Fuel Taxes	\$	198.5	\$	161.4	\$	873.7	\$	818.6	\$	55.1	7%	\$ 1,961.8	45%
Highway Use Tax		60.9		61.1	1	325.7		320.3		5.4	2%	820.8	40%
DMV/Other Revenue		64.3		61.2		354.2		367.7		(13.5)	-4%	939.8	38%
Investment Income		3.3		2.2		10.0		6.6		3.4		15.6	N/A
Total	\$	327.0	\$	285.9	\$	1,563.5	\$	1,513.2	\$	50.3	3%	\$ 3,738.1	42%

\*\*Estimated Federal Revenue including the FAST ACT is \$1,160 million

3 Unaudited Financial Report

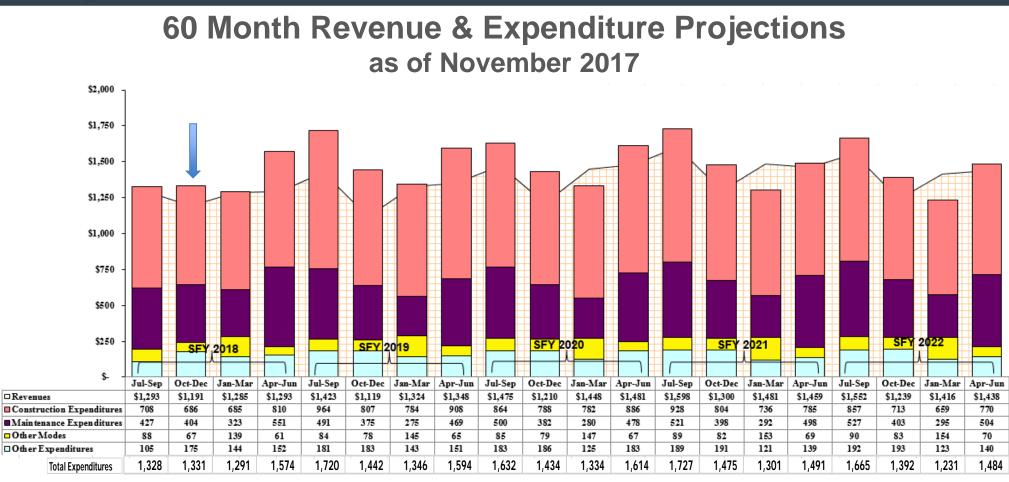
# Expenditure Summary November 2017 (\$ in millions)

						Year Ove	er Yea	ar		SFY Annual	Budget
					2017-2018	2016-2017			~	2017-2018	
	Nove	mber-17	NOV	ember-16	Actual	Actual	_	Ş	%	Budget	%
State & Federal Funded Programs:											
Construction	\$	242.7	\$	197.1	\$ 1,164.9	\$1,094.5	\$	70.4	6%	\$ 2,319.7	50%
Maintenance		136.6		109.5	689.6	600.3		89.3	15%	1,353.5	51%
Public Transportation		13.7		9.1	51.4	41.8		9.6	23%	131.8	39%
Other Modal/Other Programs		15.5		17.4	65.5	73.9		(8.4)	-11%	246.2	27%
Administration		20.6		21.5	37.9	46.6		(8.7)	NA	322.7	12%
Municipal Aid		-		-	73.7	73.6		0.1	0%	147.5	50%
Transfers to Other Agencies		0.5		3.8	28.0	18.7		9.3	NA	61.0	46%
Total Expenditures	\$	429.7	\$	358.4	\$ 2,111.0	\$1,949.4	\$	161.6	8%	\$ 4,582.4	46%
	, A		Á	22.5	6		Á	(24.2)		200.0	
GARVEE/NCTA/Special Iniatives	\$	34.2	\$	32.5	\$ 244.5	\$ 278.8	\$	(34.3)		200.6	
Total	\$	463.9	\$	390.8	\$ 2,355.5	\$2,228.2	\$	127.3		4,783.0	
									L	Inaudited Financia	4 al Report

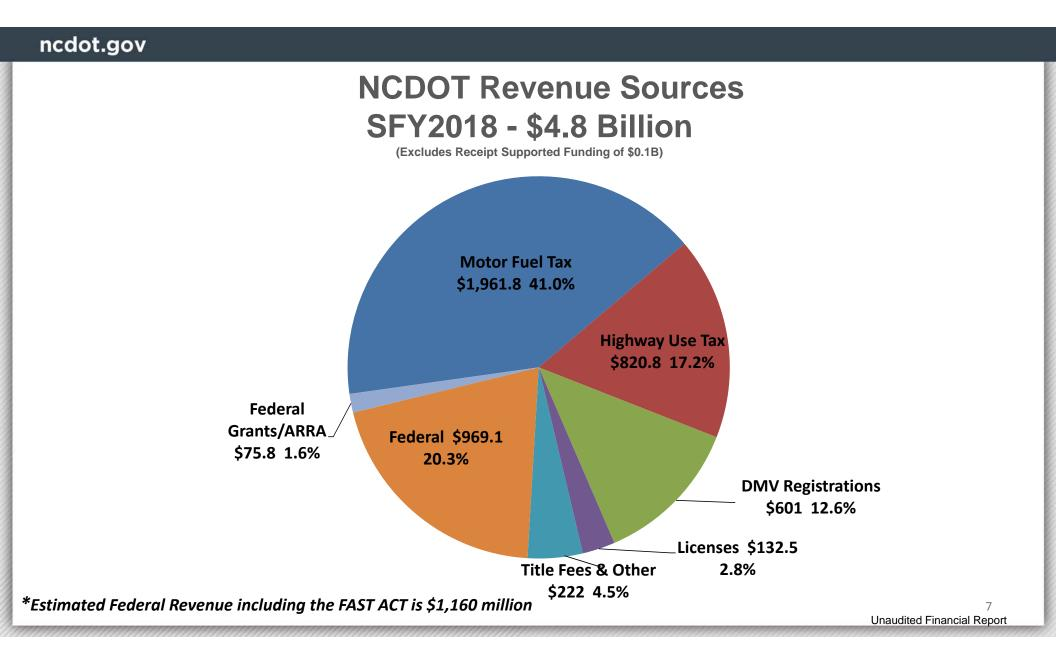
# Revenue and Expenditure Variances as of November 2017

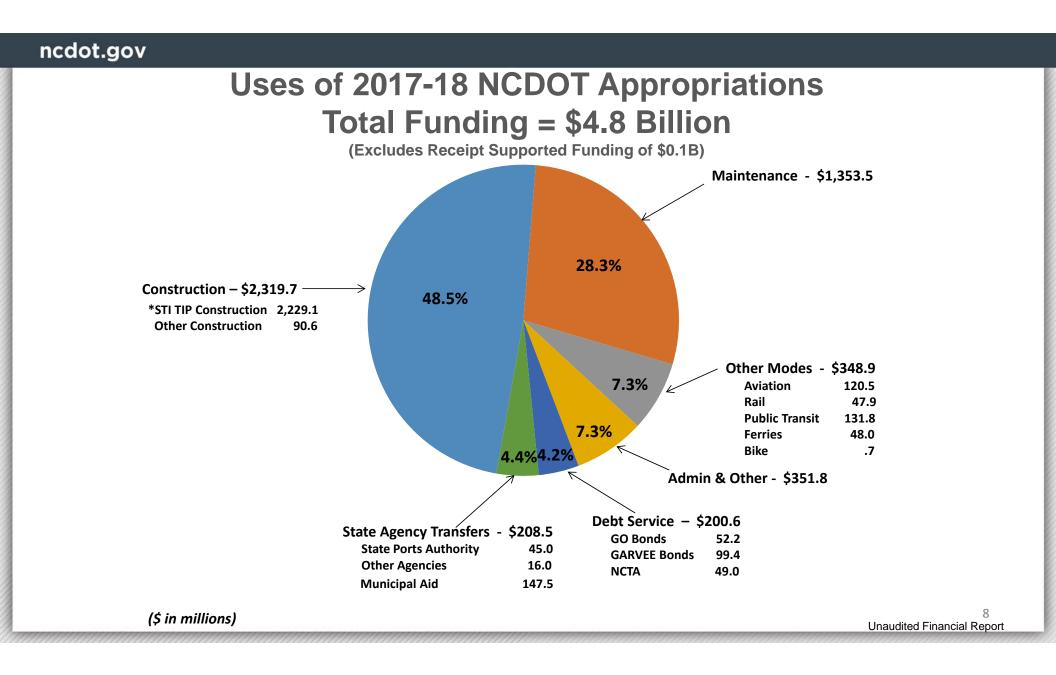
Programs:	Variance >5%	Reason for Variance
Construction	8%	Construction expenditures are more that budget due to project acceleration efforts
Maintenance	9%	Maintenance expenditures are more than budget due to increased contracts
Other Modal/Other Programs	<15%>	Aviation expenditures are down due to the non disbursement of new funding provided for capital improvements to commercial airports.
Administration	<30%>	Admin is down due to the IT carryforward. FY17 IT carryforward was \$67.8M.

Unaudited Financial Report

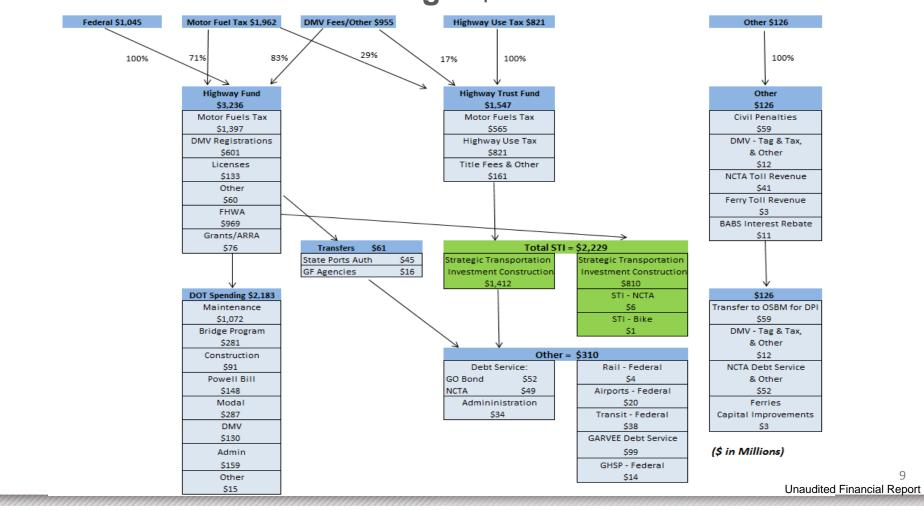


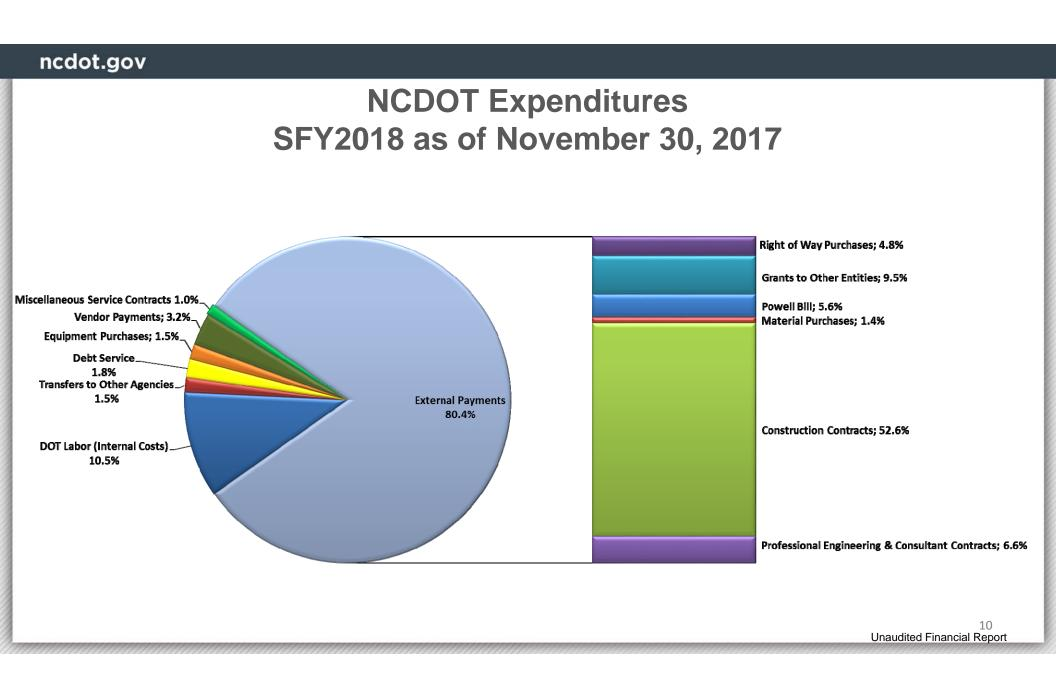
6 Unaudited Financial Report





# SFY2018 NCDOT Sources and Uses Total Funding = \$4.9 Billion







North Carolina Department of Transportation Transportation Program Management Unit - Value Management Innovative Technologies and Products Awareness Report January 4, 2018



#### **TECHNOLOGY HIGHLIGHT – LIDAR**



The Department's Photogrammetry Unit provides digital spatial data to various planning and design groups in the Department and its private engineering firm partners. The data is generated by using overlapping aerial photography that provides a 3-D model to map terrain and planimetric features. Photogrammetry augments this data with elevation data from a technology called Light Detection and Ranging (LiDAR). LiDAR works by sending light energy to the ground through a pulse. This pulse hits the ground and returns to the sensor yielding elevations at specific coordinates. Photogrammetry is partnering with NC Emergency Management (NCEM) to collect a current statewide elevation dataset. NCEM manages the program and the data is collected and processed by private sector firms. The Photogrammetry Unit provides technical oversight and quality review.

Example of LiDAR data. From Harris website.

Photogrammetry downloads the LiDAR elevation dataset into ARCGIS. After a quality review of the data, it is stored in ArcGIS (geographical information system) and used to generate Digital Elevation Models (DEM) and Digital Terrain Models (DTM) for planning and design activities. In 2016, the statewide program began using an updated LiDAR system that collects four times as many points than the previous model. This allows for improved accuracy and quality of data which enhances the preliminary information used for planning and design and can improve project designs.



Example of Final Base Plan Sheet provided to design units.

The Photogrammetry Unit and NCEM have been on the forefront of LiDAR technology since 2001 when NC became the first Technical Cooperating State which partnered with Federal Emergency Management Agency (FEMA) to assume responsibility for the Flood Insurance Rate Maps (FIRM). NCEM and the Photogrammetry Unit again partnered in 2014 to collect highly accurate, denser LiDAR to update the FIRMs to meet FEMA's map maintenance requirement. The current statewide LiDAR dataset is expected to be completed in 2018. For more information on the updated LiDAR system the program began using in 2016, please visit <a href="https://www.harris.com/solution/geiger-mode-lidar.">https://www.harris.com/solution/geiger-mode-lidar.</a>

#### PRODUCT HIGHLIGHT – QPR UltiMax

QPR UltiMax is a water activated, fast setting asphalt repair material made by Quality Pavement Repair (QPR), headquartered in Tennessee. The product is used for quick repair of potholes in addition to depressions, aprons, edging, berms and water control. The product has a full cure time of 24 hours but may be driven over immediately and is comparable to the pothole repair product currently being used by NCDOT Maintenance. The product is innovative because of its unique formula. It's environmentally friendly and does not contaminate groundwater supplies, aquifers, or storm water runoff which allows for quick installation, without environmental protections needed. QPR UltiMax is installed by cleaning the area to be patched or filled, adding the product material, water, and compacting. The product can be installed in cold and damp conditions which assists the Maintenance Department in meeting their 48 hour pothole repair requirement, per NC Law.



Example of QPR being compacted. From QPR

The product is currently under review by the Product Evaluation Program. Additional information may be found at <a href="http://gprusa.com/">http://gprusa.com/</a>

These items are for informational purposes only and subject to future NC Board of Transportation approval. It is anticipated that these items will be considered for NC Board of Transportation approval in 30 days.

#### ADDITIONS to the Transit 2018-2027 STIP

STIP #	Transit Partner	DESCRIPTION	match	FUND	FY18 (000)	FY19 (000)	FY20 (000)	FY21 (000)	FY22 (000)	FY23 (000)	FY24 (000)	FY25 (000)
TO- 6150	Piedmont Authority for Regional Transportation	Operating Assistance	5307	FUZ	347	347	347	347	347	347	347	347
			Local	L	347	347	347	347	347	347	347	347
TG- 6783	Piedmont Authority for Regional Transportation	Routine Capital, passenger shelters, passenger amenities, shop equipment, spare parts, Capital Cost of Contracting	FUZ	5307	68	68	68	68	68	68	68	68
			Local	L	17	17	17	17	17	17	17	17
TO- 6153	Piedmont Authority for Regional Transportation	Operating Assistance	5307	CMAQ	292							
			Local	L	73							
TA- 5152	Gastonia Transit	Design an Addition at Bradley Station	FED	FUZ	16							
			Local	L	4							
TD- 5301	Gastonia Transit	Construct an Addition at Bradley Station	Fed	FUZ		64						
			Local	L		16						

#### Modifications to the 2018-2027 STIP

STIP #	Transit Partner	DESCRIPTION	match	FUND	FY18 (000)	FY19 (000)	FY20 (000)	FY21 (000)	FY22 (000)	FY23 (000)	FY24 (000)	FY25 (000)
TG- 6189	Chatham County	Bus Shelters	5307	STBDGA	35							
			Local	L	9							

Item I-1B, 18 Projects, Total Federal/State funds \$3,727,000

#### REVISIONS TO THE 2016-2025 AND 2018-2027 STIPS

#### HIGHWAY PROGRAM

#### **STIP ADDITIONS**

DIVISION 4 R-5868 EDGECOMBE PROJ.CATEGORY DIVISION	NEW ROUTE, SR 1252 (DUNBAR ROAD) TO SR 1225 (KINGSBORO ROAD). CONSTRUCT TWO LANE ROAD ON NEW LOCATION AND IMPROVEMENTS TO SR 1225 TO SERVE KINGSBORO MEGASITE. <u>ECONOMIC DEVELOPMENT PROJECT. CONTINGENT</u> <u>UPON LEGISLATIVE ACTION.</u>	RIGHT-OF-WAY UTILITIES CONSTRUCTION	FY 2018 - \$100,000 FY 2018 - \$100,000 FY 2018 - <u>\$8,000,000</u> \$8,200,000	(T) (T)
DIVISION 5 * B-5161 WAKE PROJ.CATEGORY DIVISION	SR 1162 (APEX BARBECUE ROAD), REPLACE BRIDGE 910362 OVER BEAVER CREEK IN APEX. <u>PROJECT RE-ADDED TO STIP AT REQUEST OF</u> <u>STRUCTURES MANAGEMENT UNIT.</u>	CONSTRUCTION	FY 2018 - <u>\$2,350,000</u> \$2,350,000	- • •
* B-5237 Wake <b>Proj.category</b> Division	SR 2703 (NEW BETHEL CHURCH ROAD), REPLACE BRIDGE 910248 OVER MAHLER'S CREEK IN GARNER. <u>PROJECT RE-ADDED TO STIP AT REQUEST OF</u> <u>STRUCTURES MANAGEMENT UNIT.</u>	CONSTRUCTION	FY 2018 - <u>\$2,100,000</u> \$2,100,000	_ ( /
* B-5986 WAKE <b>PROJ.CATEGORY</b> REGIONAL	NC 231, REPLACE BRIDGE 910034 OVER NORFOLK SOUTHERN RAILROAD IN WENDELL. <u>ADD PROJECT AT REQUEST OF STRUCTURES</u> <u>MANAGEMENT UNIT.</u>	RIGHT-OF-WAY UTILITIES CONSTRUCTION	FY 2020 - \$164,000 FY 2020 - \$163,000 FY 2022 - <u>\$2,948,000</u> \$3,275,000	(T) (T)
* B-5987 WAKE <b>PROJ.CATEGORY</b> REGIONAL	US 401, REPLACE BRIDGES 910115 AND 910117 OVER NORFOLK SOUTHERN RAILROAD AND AN UNNAMED CREEK. <u>ADD PROJECT AT REQUEST OF STRUCTURES</u> <u>MANAGEMENT UNIT.</u>	RIGHT-OF-WAY UTILITIES CONSTRUCTION	FY 2020 - \$640,000 FY 2020 - \$640,000 FY 2022 - <u>\$11,520,000</u> \$12,800,000	(NHPB) (NHPB)
DIVISION 7 * B-5721 ROCKINGHAM PROJ.CATEGORY DIVISION	SR 2177 (DAN VALLEY ROAD), REPLACE BRIDGE 780124 OVER MAYO RIVER IN MADISON. <u>PROJECT RE-ADDED TO STIP AT REQUEST OF</u> <u>STRUCTURES MANAGEMENT UNIT.</u>	RIGHT-OF-WAY UTILITIES CONSTRUCTION	FY 2021 - \$188,000 FY 2021 - \$187,000 FY 2022 - <u>\$3,375,000</u> \$3,750,000	(STBG) (STBG)

<u>These items are for informational purposes only and subject to future NC Board of Transportation approval.</u> <u>It is anticipated that these items will be considered for NC Board of Transportation approval in 30 days.</u>

\* INDICATES FEDERAL AMENDMENT

Thursday, January 04, 2018

ITEM N (HANDOUT)

### REVISIONS TO THE 2016-2025 AND 2018-2027 STIPS

### HIGHWAY PROGRAM

### **STIP ADDITIONS**

DIVISION 7 * U-6085 GUILFORD PROJ.CATEGORY DIVISION	VARIOUS, SUPPLEMENTAL FUNDING FOR GREENSBORO URBAN AREA MPO UNIFIED PLANNING WORK PROGRAM. <u>ADD STBGDA SUPPLEMENT IN FY 19 THROUGH FY 27</u> <u>AT REQUEST OF MPO. IDENTIFIED AS M-0433 IN MPO TIP.</u>	PLANNING	FY 2019 - FY 2020 - FY 2020 - FY 2021 - FY 2021 - FY 2022 - FY 2022 - FY 2023 - FY 2023 - FY 2023 - FY 2023 - FY 2024 - FY 2025 - FY 2025 - FY 2025 - FY 2026 - FY 2026 - FY 2027 - FY 2027 -	\$100,000 \$25,000 \$100,000 \$25,000 \$100,000 \$25,000 \$100,000 \$25,000 \$100,000 \$25,000 \$100,000 \$25,000 \$100,000 \$25,000 \$100,000 \$25,000 \$100,000 \$25,000 \$1,125,000	(STBGDA) (L) (STBGDA) (L) (STBGDA) (L) (STBGDA) (L) (STBGDA) (L) (STBGDA) (L) (STBGDA) (L) (STBGDA) (L)
<b>DIVISION 10</b> * B-5983 MECKLENBURG <b>PROJ.CATEGORY</b> REGIONAL	NC 160, REPLACE BRIDGE 590054 OVER SOUTHERN RAILROAD. <u>ADD RIGHT-OF-WAY IN FY 20 AND CONSTRUCTION IN</u> <u>FY 22 NOT PREVIOUSLY PROGRAMMED.</u>	RIGHT-OF-WAY UTILITIES CONSTRUCTION	FY 2020 - FY 2020 - FY 2022	\$336,000 \$336,000 \$6,053,000 \$6,725,000	(NHP) (NHP) (NHP)
* B-5984 MECKLENBURG <b>PROJ.CATEGORY</b> REGIONAL	NC 49, REPLACE BRIDGE 590088 OVER SOUTHERN RAILROAD. <u>ADD RIGHT-OF-WAY IN FY 20 AND CONSTRUCTION IN</u> <u>FY 22 NOT PREVIOUSLY PROGRAMMED.</u>	RIGHT-OF-WAY UTILITIES CONSTRUCTION	FY 2020 - FY 2020 - FY 2022	\$354,000 \$354,000 \$6,367,000 \$7,075,000	(NHP) (NHP) (NHP)
* B-5990 MECKLENBURG <b>PROJ.CATEGORY</b> DIVISION	SR 1138 WESTBOUND, REPLACE BRIDGE 590001 OVER SUGAR CREEK. <u>ADD RIGHT-OF-WAY IN FY 21 AND CONSTRUCTION IN</u> <u>FY 22 NOT PREVIOUSLY PROGRAMMED.</u>	RIGHT-OF-WAY UTILITIES CONSTRUCTION	FY 2021 - FY 2021 - FY 2022	\$174,000 \$174,000 <u>\$3,127,000</u> \$3,475,000	(T) (T) (T)

<u>These items are for informational purposes only and subject to future NC Board of Transportation approval.</u> <u>It is anticipated that these items will be considered for NC Board of Transportation approval in 30 days.</u>

\* INDICATES FEDERAL AMENDMENT

### **STIP ADDITIONS**

### **DIVISION 10**

* B-5991 UNION PROJ.CATEGORY DIVISION	SR 1681, REPLACE BRIDGE 890021 OVER STEWART'S CREEK. <u>ADD RIGHT-OF-WAY IN FY 21 AND CONSTRUCTION IN</u> <u>FY 22 NOT PREVIOUSLY PROGRAMMED.</u>	RIGHT-OF-WAY UTILITIES CONSTRUCTION	FY 2021 - \$116,000 FY 2021 - \$116,000 FY 2022 - <u>\$2,093,000</u> \$2,325,000	(STBGOFF)
DIVISION 13 * B-5989 MADISON PROJ.CATEGORY DIVISION	SR 1395, REPLACE BRIDGE 560071 OVER BIG LAUREL CREEK. <u>ADD RIGHT-OF-WAY IN FY 21 AND CONSTRUCTION IN</u> <u>FY 22 NOT PREVIOUSLY PROGRAMMED.</u>	RIGHT-OF-WAY UTILITIES CONSTRUCTION	FY 2021 - \$130,000 FY 2021 - \$130,000 FY 2022 - <u>\$2,340,000</u> \$2,600,000	· · · · ·
* B-5992 BUNCOMBE <b>PROJ.CATEGORY</b> DIVISION	SR 1620, REPLACE BRIDGE 100007 OVER FRENCH BROAD RIVER AND SOUTHERN RAILROAD. <u>ADD RIGHT-OF-WAY IN FY 20 AND CONSTRUCTION IN</u> <u>FY 22 NOT PREVIOUSLY PROGRAMMED.</u>	RIGHT-OF-WAY UTILITIES CONSTRUCTION	FY 2020 - \$543,000 FY 2020 - \$543,000 FY 2022 - <u>\$9,764,000</u> \$10,850,000	(STBGOFF) (STBGOFF) (STBGOFF)
DIVISION 14 * B-5982 HAYWOOD PROJ.CATEGORY STATEWIDE	US 74, REPLACE BRIDGE 430095 OVER SOUTHERN RAILROAD. <u>ADD RIGHT-OF-WAY IN FY 20 AND CONSTRUCTION IN</u> <u>FY 22 NOT PREVIOUSLY PROGRAMMED.</u>	RIGHT-OF-WAY UTILITIES CONSTRUCTION	FY 2020 - \$300,000 FY 2020 - \$300,000 FY 2022 - <u>\$5,400,000</u> \$6,000,000	(NHP)
* R-5867 Polk <b>Proj.category</b> Division	US 74, CONSTRUCT TWO BRIDGES OVER US 74 FROM THE NORTHWEST QUADRANT OF EXIT 270 TO JOHN SHEHAN ROAD. <u>ECONOMIC DEVELOPMENT PROJECT.</u>	CONSTRUCTION	FY 2018 - \$1,167,000 FY 2019 - \$1,166,000 FY 2020 - <u>\$1,167,000</u> \$3,500,000	(T)

<u>These items are for informational purposes only and subject to future NC Board of Transportation approval.</u> <u>It is anticipated that these items will be considered for NC Board of Transportation approval in 30 days.</u>

\* INDICATES FEDERAL AMENDMENT

### HIGHWAY PROGRAM

### **STIP MODIFICATIONS**

DIVISION 1 R-2582A NORTHAMPTON PROJ.CATEGORY DIVISION	US 158/NC 46, I-95/NC 46 IN ROANOKE RAPIDS TO SR 1312 (ST. JOHN CHURCH ROAD) IN NORTHAMPTON COUNTY. ACCELERATE CONSTRUCTION FROM FY 20 TO FY 19.	CONSTRUCTION	FY 2020 - \$16,350,000 ( FY 2021 - \$16,350,000 (	(T) (T) (T) (T)
DIVISION 2 R-5777B CRAVEN PROJ.CATEGORY REGIONAL	US 70, WEST THURMAN ROAD/EAST THURMAN ROAD. CONVERT AT-GRADE INTERSECTION TO INTERCHANGE. <u>ACCELERATE RIGHT-OF-WAY FROM FY 25 TO FY 19</u> <u>AND CONSTRUCTION FROM FY 27 TO FY 19 TO</u> <u>COORDINATE WITH R-5777A SCHEDULE.</u>	RIGHT-OF-WAY UTILITIES CONSTRUCTION	FY 2020 -       \$11,700,000 (         FY 2019 -       \$300,000 (         FY 2019 -       \$1,210,000 (         FY 2020 -       \$7,663,000 (         FY 2021 -       \$7,663,000 (	(T) (T) (T) (T) (T) (T)
DIVISION 3 AV-5733 ONSLOW PROJ.CATEGORY REGIONAL	ALBERT J. ELLIS AIRPORT (OAJ), DESIGN AND CONSTRUCT RUNWAY 23 HOLDING APRON. <u>PER REQUEST FROM AIRPORT, DELAY</u> <u>CONSTRUCTION FROM FY 17 TO FY 20.</u>	CONSTRUCTION	FY 2020 - <u>\$750,000</u> ( \$750,000	(T)
R-3300A NEW HANOVER PENDER <b>PROJ.CATEGORY</b> REGIONAL	US 17, US 17 BYPASS SOUTH OF HAMPSTEAD TO NC 210. <u>ACCELERATE RIGHT-OF-WAY FROM POST YEAR TO</u> <u>FY 18 SO THAT PROPERTY ACQUISITION CAN BEGIN</u> <u>THAT WILL MINIMIZE POTENTIAL CORRIDOR MAP ACT</u> <u>LAWSUITS.</u>	RIGHT-OF-WAY UTILITIES CONSTRUCTION	FY 2019 - \$16,530,000 ( POST YR \$500,000 (	(T) (T) (T) (T)
R-3300B PENDER <b>PROJ.CATEGORY</b> REGIONAL	US 17, NC 210 TO US 17 NORTH OF HAMPSTEAD. <u>ACCELERATE RIGHT-OF-WAY FROM FY 19 TO FY 18</u> <u>DUE TO COMPLETION OF DESIGN PLANS.</u>	RIGHT-OF-WAY UTILITIES CONSTRUCTION	FY 2019 -       \$14,658,000       (         FY 2019 -       \$500,000       (         FY 2021 -       \$20,400,000       (         FY 2022 -       \$20,400,000       (         FY 2023 -       \$20,400,000       (	(T) (T) (T) (T) (T) (T)

FY 2024 - <u>\$20,400,000</u> (T) \$111,416,000

<u>These items are for informational purposes only and subject to future NC Board of Transportation approval.</u> <u>It is anticipated that these items will be considered for NC Board of Transportation approval in 30 days.</u>

### \* INDICATES FEDERAL AMENDMENT

### **STIP MODIFICATIONS**

DIVISION 3 U-5732 PENDER PROJ.CATEGORY REGIONAL	US 17, SR 1582 (WASHINGTON ACRES ROAD) TO SR 1563 (SLOOP POINT LOOP ROAD). CONVERT TO SUPERSTREET. <u>COST INCREASE EXCEEDING \$2 MILLION AND 25%</u> <u>THRESHOLDS</u>	RIGHT-OF-WAY UTILITIES CONSTRUCTION		\$4,724,000 \$567,000 \$12,550,000 \$12,550,000 \$30,391,000	(T) (T) (T) (T)
DIVISION 4 I-5111REG JOHNSTON PROJ.CATEGORY REGIONAL	I-40, WAKE COUNTY LINE TO NC 42. ADD 2 GENERAL- PURPOSE LANES IN EACH DIRECTION. <u>REVISE DESCRIPTION TO REFLECT NEPA PREFERRED</u> <u>ALTERNATIVE AND DELETE ITS COMPONENT</u> (SCHEDULE AND FUNDING REMAIN UNCHANGED).	RIGHT-OF-WAY UTILITIES CONSTRUCTION	FY 2018 - FY 2018 - FY 2019 - FY 2020 -	\$12,654,000	(NHP) (NHP) (NHP) (NHP) (NHP) (NHP)
U-3609B WAYNE <b>PROJ.CATEGORY</b> REGIONAL	US 13 (BERKELEY BOULEVARD), SR 1003 (NEW HOPE ROAD) TO SR 1572 (SAULSTON ROAD). <u>MODIFY PROJECT SCOPE AND FUNDING AMOUNTS.</u> <u>PROJECT NOW INCLUDES SCOPE OF WORK THAT</u> <u>WAS BEING DONE UNDER STIP PROJECT U-5882.</u>	RIGHT-OF-WAY UTILITIES CONSTRUCTION	FY 2019 - FY 2019 - FY 2021 - FY 2022 - FY 2023 - FY 2024 -	\$6,250,000	(T) (T) (T) (T) (T)
DIVISION 5 B-5130 WAKE PROJ.CATEGORY DIVISION	SR 1321 (AVENT FERRY ROAD), REPLACE BRIDGE 910318 OVER LAKE JOHNSON IN RALEIGH. <u>TO ALLOW ADDITIONAL TIME FOR PLANNING AND</u> <u>DESIGN, DELAY CONSTRUCTION FROM FY 18 TO FY 19</u>	CONSTRUCTION	FY 2019 -	<u>\$4,450,000</u> \$4,450,000	(STBG)
* EB-5514 DURHAM <b>PROJ.CATEGORY</b> TRANSITION	NC 751 / SR 1183 / SR 2220 / NON-SYSTEM (UNIVERSITY DRIVE), SR 1116 (GARRETT ROAD) TO SR 1158 (CORNWALLIS ROAD) IN DURHAM. ADD BICYCLE LANES AND PEDESTRIAN IMPROVEMENTS. <u>ADD CONSTRUCTION IN FY 18 NOT PREVIOUSLY</u> <u>PROGRAMMED [DELAY FROM 16-25 STIP] TO REFLECT</u> <u>CURRENT CITY DELIVERY SCHEDULE.</u>	CONSTRUCTION	FY 2018 - FY 2018 -	\$820,000 <u>\$205,000</u> \$1,025,000	

<u>These items are for informational purposes only and subject to future NC Board of Transportation approval.</u> <u>It is anticipated that these items will be considered for NC Board of Transportation approval in 30 days.</u>

\* INDICATES FEDERAL AMENDMENT

### HIGHWAY PROGRAM

### **STIP MODIFICATIONS**

DIVISION 5 * EB-5703 DURHAM PROJ.CATEGORY DIVISION	LASALLE STREET, KANGAROO DRIVE TO SPRUNT AVENUE IN DURHAM. CONSTRUCT SIDEWALKS ON BOTH SIDES FROM KANGAROO DRIVE TO US 70 BUSINESS (HILLSBOROUGH ROAD) AND ON ONE SIDE FROM HILLSBOROUGH ROAD TO SPRUNT AVENUE. <u>ADD CONSTRUCTION IN FY 19 NOT PREVIOUSLY</u> <u>PROGRAMMED [DELAY FROM 16-25 STIP] TO REFLECT</u> <u>CURRENT CITY DELIVERY SCHEDULE.</u>	CONSTRUCTION	FY 2019 - FY 2019	\$462,000 \$116,000 \$578,000	(TAP) (L)
* EB-5708 Durham <b>Proj.category</b> Division	NC 54, NC 55 TO RESEARCH TRIANGLE PARK WESTERN LIMIT IN DURHAM. CONSTRUCT SECTIONS OF SIDEWALK ON SOUTH SIDE. <u>ADD CONSTRUCTION IN FY 19 NOT PREVIOUSLY</u> <u>PROGRAMMED [DELAY FROM 16-25 STIP] TO REFLECT</u> <u>CURRENT CITY DELIVERY SCHEDULE.</u>	CONSTRUCTION	FY 2019	\$275,000 \$275,000	(SRTS)
* EB-5709 WAKE <b>PROJ.CATEGORY</b> DIVISION	SR 4363 (MARTIN LUTHER KING, JR. BOULEVARD), SOUTH SAUNDERS STREET TO SR 1007 (POOLE ROAD) IN RALEIGH. CONSTRUCT DEDICATED BICYCLE LANES <u>ADD ENGINEERING IN FY 18 AND CONSTRUCTION IN</u> <u>FY 19 NOT PREVIOUSLY PROGRAMMED [DELAY FROM</u> <u>16-25 STIP] TO REFLECT CURRENT CITY DELIVERY</u> <u>SCHEDULE.</u>	ENGINEERING CONSTRUCTION	FY 2018 - FY 2019	\$100,000 <u>\$900,000</u> \$1,000,000	(SRTS) (SRTS)
* EB-5715 Durham <b>Proj.category</b> Division	US 501 BYPASS (NORTH DUKE STREET), MURRAY AVENUE TO US 501 BUSINESS (NORTH ROXBORO ROAD) IN DURHAM. CONSTRUCT SIDEWALK ON EAST SIDE TO FILL IN EXISTING GAPS. <u>ADD CONSTRUCTION IN FY 19 NOT PREVIOUSLY</u> <u>PROGRAMMED [DELAY FROM 16-25 STIP] TO REFLECT</u> <u>CURRENT CITY DELIVERY SCHEDULE.</u>	CONSTRUCTION		\$1,015,000 <u>\$254,000</u> \$1,269,000	(TAP) (L)
EB-5894 WAKE <b>PROJ.CATEGORY</b> DIVISION	BLACK CREEK GREENWAY, PHASES I, II AND V, WEST DYNASTY DRIVE TO OLD REEDY CREEK ROAD IN CARY. CONSTRUCT GREENWAY. <u>DELETE ENGINEERING AND RIGHT-OF-WAY PHASES</u> <u>AND SHIFT FUNDING TO CONSTRUCTION PHASE, AND</u> <u>ACCELERATE CONSTRUCTION FROM FY 20 TO FY 19</u> <u>AT REQUEST OF MPO.</u>	CONSTRUCTION	FY 2019 - FY 2019	\$4,000,000 \$1,000,000 \$5,000,000	(TAP) (L)
I-5111 JOHNSTON WAKE	I-40, I-440 / US 64 (EXIT 301) TO NC 42 (EXIT 312). ADD 2 GENERAL-PURPOSE LANES IN EACH DIRECTION. <u>REVISE DESCRIPTION TO REFLECT NEPA PREFERRED</u> <u>ALTERNATIVE AND DELETE ITS COMPONENT</u> (SCHEDULE AND FUNDING REMAIN UNCHANGED).				

<u>These items are for informational purposes only and subject to future NC Board of Transportation approval.</u> It is anticipated that these items will be considered for NC Board of Transportation approval in 30 days.

### \* INDICATES FEDERAL AMENDMENT

### HIGHWAY PROGRAM

### **STIP MODIFICATIONS**

DIVISION 5 I-5111SW WAKE PROJ.CATEGORY STATEWIDE	I-40, I-440 / US 64 (EXIT 301) TO JOHNSTON COUNTY LINE. ADD 2 GENERAL-PURPOSE LANES IN EACH DIRECTION. <u>REVISE DESCRIPTION TO REFLECT NEPA PREFERRED</u> <u>ALTERNATIVE AND DELETE ITS COMPONENT</u> (SCHEDULE AND FUNDING REMAIN UNCHANGED).	RIGHT-OF-WAY UTILITIES CONSTRUCTION	FY 2018 - \$20,000,000 FY 2018 - \$1,595,000 FY 2018 - \$9,100,000 FY 2019 - \$57,647,000 FY 2020 - \$57,647,000 FY 2021 - <u>\$57,646,000</u> \$203,635,000	(NHP) (NHP) (NHP)
* U-2719 WAKE <b>PROJ.CATEGORY</b> STATEWIDE	I-440 / US 1, SOUTH OF SR 1313 (WALNUT STREET) TO NORTH OF SR 1728 (WADE AVENUE) IN RALEIGH. WIDEN FROM FOUR TO SIX LANES, IMPROVE STORAGE AT LAKE BOONE TRAIL INTERCHANGE AND INSTALL RAMP METERS. <u>COST INCREASE EXCEEDING \$2 MILLION AND 25%</u> <u>THRESHOLDS.</u>	RIGHT-OF-WAY UTILITIES CONSTRUCTION	FY 2018 - \$221,767,000 FY 2018 - \$6,355,000 FY 2018 - \$11,775,000 FY 2019 - \$74,575,000 FY 2020 - \$74,575,000 FY 2021 - <u>\$74,575,000</u> \$463,622,000	(NHP) (NHP) (NHP)
* U-5302 WAKE <b>PROJ.CATEGORY</b> REGIONAL	US 401, SOUTH OF SR 2782 (LEGEND ROAD) TO PURSER DRIVE IN GARNER. CONVERT TO SUPERSTREET. <u>COST INCREASE EXCEEDING \$2 MILLION AND 25%</u> <u>THRESHOLDS</u>	RIGHT-OF-WAY CONSTRUCTION	FY 2019 - \$850,000 FY 2020 - <u>\$13,200,000</u> \$14,050,000	(T) (T)
* U-5529 WAKE <b>PROJ.CATEGORY</b> DIVISION	SR 1115 (AVENT FERRY ROAD), WEST OF SR 1101 (PINEY GROVE - WILBON ROAD) TO VILLAGE WALK DRIVE IN HOLLY SPRINGS. OPERATIONAL IMPROVEMENTS. <u>ADD CONSTRUCTION IN FY 18 NOT PREVIOUSLY</u> <u>PROGRAMMED [DELAY FROM 16-25 STIP] TO REFLECT</u> CURRENT CITY DELIVERY SCHEDULE.	CONSTRUCTION	FY 2018 - \$1,584,000 FY 2018 - <u>\$396,000</u> \$1,980,000	(STBGDA) (L)
* U-5537 WAKE <b>PROJ.CATEGORY</b> DIVISION	SR 1521 (LAKE PINE DRIVE), WIDEN TO 3 LANES - NORTH OF MACGREGOR PINES ROAD TO NORTH OF VERSAILLES DRIVE. INCL. 10 FT MULTIUSE PATH EAST SIDE; 5 FT SIDEWALK WEST SIDE. <u>ADD CONSTRUCTION IN FY 18 NOT PREVIOUSLY</u> <u>PROGRAMMED (DELAY FROM 16-25 STIP) TO ALLOW</u> <u>ADDITIONAL TIME FOR PERMITS.</u>	CONSTRUCTION	FY 2018 - \$668,000 FY 2018 - <u>\$167,000</u> \$835,000	(STBGDA) (L)

<u>These items are for informational purposes only and subject to future NC Board of Transportation approval.</u> <u>It is anticipated that these items will be considered for NC Board of Transportation approval in 30 days.</u>

\* INDICATES FEDERAL AMENDMENT

### **STIP MODIFICATIONS**

<b>DIVISION 5</b> U-5746 WAKE <b>PROJ.CATEGORY</b> REGIONAL	US 401, WAKE TECHNICAL COMMUNITY COLLEGE TO SR 1010 (TEN-TEN ROAD). ADD LANES. <u>MODIFY SOUTHERN TERMINUS DESCRIPTION, BASED</u> <u>ON PROJECT SCOPING (SCHEDULE AND FUNDING</u> <u>REMAIN UNCHANGED).</u>	RIGHT-OF-WAY UTILITIES CONSTRUCTION	FY 2019 - \$10,953,000 FY 2019 - \$1,314,000 FY 2020 - <u>\$7,718,000</u> \$19,985,000	(T) (T) (T)
* U-5928 WAKE <b>PROJ.CATEGORY</b> DIVISION	APEX PEAKWAY, JAMES STREET TO TOWHEE DRIVE. CONSTRUCT GRADE SEPARATED INTERCHANGE FOR APEX PEAKWAY AT SOUTH SALEM STREET AND CSX RR. <u>ADD CONSTRUCTION IN FY 18 NOT PREVIOUSLY</u> <u>PROGRAMMED, TO REFLECT CURRENT TOWN</u> <u>DELIVERY SCHEDULE.</u>	CONSTRUCTION	FY 2018 - \$2,500,000 FY 2018 - <u>\$10,000,000</u> \$12,500,000	(STBGDA) (L)
DIVISION 6 AV-5826 BLADEN PROJ.CATEGORY DIVISION	CURTIS L BROWN JR FIELD (EYF), EXTEND RUNWAY TO 5500 FEET AND PARALLEL TAXIWAY. <u>ACCELERATE CONSTRUCTION FROM FY 24TO FY 21</u> <u>AND INCREASE COST TO REFLECT CHANGES DUE TO</u> <u>UPDATED FAA GUIDANCE.</u>	CONSTRUCTION	FY 2021 - <u>\$5,160,000</u> \$5,160,000	(T)
I-5877 HARNETT <b>PROJ.CATEGORY</b> DIVISION	I-95, SR 1811 (BUD HAWKINS ROAD) (EXIT 70) AND SR 1001 (LONG BRANCH ROAD) (EXIT 71). IMPROVE INTERCHANGES. <u>COST INCREASE EXCEEDING \$2 MILLION AND 25%</u> <u>THRESHOLDS</u>	RIGHT-OF-WAY CONSTRUCTION	FY 2018 - \$1,080,000 FY 2019 - \$6,833,000 FY 2020 - \$6,833,000 FY 2021 - <u>\$6,834,000</u> \$21,580,000	(NHFP) (NHFP)
I-5879 Robeson <b>Proj.category</b> Division	I-95, SR 1528 (CARTHAGE ROAD) (EXIT 19). IMPROVE INTERCHANGE. <u>COST INCREASE EXCEEDING \$2 MILLION AND 25%</u> <u>THRESHOLDS</u>	RIGHT-OF-WAY CONSTRUCTION	FY 2018 - \$540,000 FY 2021 - \$6,200,000 FY 2022 - <u>\$6,200,000</u> \$12,940,000	(NHP) (NHP) (NHP)
I-5883 HARNETT <b>PROJ.CATEGORY</b> DIVISION	I-95, SR 1808 (JONESBORO ROAD) (EXIT 75) AND SR 1709 (HODGES CHAPEL ROAD) (EXIT 77). IMPROVE INTERCHANGES. <u>COST INCREASE EXCEEDING \$2 MILLION AND 25%</u> <u>THRESHOLDS</u>	RIGHT-OF-WAY CONSTRUCTION	FY 2018 - \$1,080,000 FY 2019 - \$8,533,000 FY 2020 - \$8,533,000 FY 2021 - <u>\$8,534,000</u> \$26,680,000	(NHFP)

<u>These items are for informational purposes only and subject to future NC Board of Transportation approval.</u> <u>It is anticipated that these items will be considered for NC Board of Transportation approval in 30 days.</u>

\* INDICATES FEDERAL AMENDMENT

### HIGHWAY PROGRAM

### **STIP MODIFICATIONS**

DIVISION 6 U-5605 CUMBERLAND PROJ.CATEGORY DIVISION	SR 4202 (ODELL ROAD), FORT BRAGG BOUNDARY TO NC 24/NC 87 (BRAGG BOULEVARD) IN SPRING LAKE. WIDEN TO MULTI-LANES, PART ON NEW LOCATION. <u>TO ALLOW ADDITIONAL TIME FOR PLANNING AND</u> <u>DESIGN, DELAY RIGHT-OF-WAY FROM FY 18 TO FY 19</u>	RIGHT-OF-WAY UTILITIES CONSTRUCTION	FY 2019 - FY 2019 - FY 2020	\$1,000,000 \$500,000 \$8,200,000 \$9,700,000	(STBG) (STBG) (STBG)
DIVISION 7 AV-5708 GUILFORD PROJ.CATEGORY STATEWIDE	PIEDMONT TRIAD INTERNATIONAL AIRPORT (GSO), CONSTRUCT TAXIWAY OVER FUTURE I-73 EAST OF SR 2085 (BRYAN BOULEVARD). ADD CONSTRUCTION IN FY 18 NOT PREVIOUSLY PROGRAMMED (DELAY FROM 16-25 STIP) TO REFLECT CURRENT AIRPORT DELIVERY SCHEDULE.	CONSTRUCTION	FY 2018	\$500,000 \$500,000	(T)
* C-5179 ORANGE <b>PROJ.CATEGORY</b> EXEMPT	SR 1750 (NORTH ESTES DRIVE), NC 86 (MARTIN LUTHER KING, JR. BOULEVARD) TO CASWELL DRIVE IN CHAPEL HILL. CONSTRUCT FIVE FOOT SIDEWALKS AND FIVE FOOT BIKE LANES. NC 86 (MARTIN LUTHER KING, JR. BOULEVARD) TO ELLIOTT ROAD IN CHAPEL HILL. CONSTRUCT TEN FOOT MULTIUSE PATH. <u>ADD CONSTRUCTION IN FY 18 NOT PREVIOUSLY</u> <u>PROGRAMMED (DELAY FROM 16-25 STIP) TO REFLECT</u> <u>TOWN'S LATEST PROJECT DELIVERY SCHEDULE</u>	CONSTRUCTION	FY 2018 - FY 2018	\$1,630,000 \$408,000 \$2,038,000	(CMAQ) (L)
* C-5700 GUILFORD <b>PROJ.CATEGORY</b> EXEMPT	OAKDALE ROAD, EXISTING SIDEWALK EAST OF EAST MAIN STREET TO CHIMNEY COURT IN JAMESTOWN. EXTEND SIDEWALK. ADD RIGHT-OF-WAY AND CONSTRUCTION IN FY 18 NOT PREVIOUSLY PROGRAMMED (DELAY FROM 16-25 STIP) TO REFLECT TOWN'S LATEST PROJECT DELIVERY SCHEDULE	RIGHT-OF-WAY CONSTRUCTION	FY 2018 - FY 2018 - FY 2018 - FY 2018 - FY 2018	\$4,000 \$1,000 \$136,000 \$34,000 \$175,000	(CMAQ) (L) (CMAQ) (L)
* EB-5518 GUILFORD <b>PROJ.CATEGORY</b> TRANSITION	LATHAM PARK GREENWAY, BATTLEGROUND AVENUE TO MENDENHALL STREET IN GREENSBORO. REMOVE THROUGH LANE ON HILL STREET AND CONSTRUCT MULTIUSE PATH. <u>ADD CONSTRUCTION IN FY 18 NOT PREVIOUSLY</u> <u>PROGRAMMED (DELAY FROM 16-25 STIP) TO REFLECT</u> <u>CITY'S LATEST PROJECT DELIVERY SCHEDULE</u>	CONSTRUCTION	FY 2018	\$350,000 \$350,000	(TAP)

<u>These items are for informational purposes only and subject to future NC Board of Transportation approval.</u> <u>It is anticipated that these items will be considered for NC Board of Transportation approval in 30 days.</u>

### HIGHWAY PROGRAM

### STIP MODIFICATIONS

<b>DIVISION 7</b> * EB-5877 GUILFORD <b>PROJ.CATEGORY</b> DIVISION	FARMINGTON DRIVE, HOLDEN ROAD TO SR 4121 (WEST GATE CITY BOULEVARD) IN GREENSBORO. CONSTRUCT SIDEWLAKS. <u>CORRECT SOUTHERN TERMINUS AND ADD</u> <u>ENGINEERING IN FY 18 NOT PREVIOUSLY</u> <u>PROGRAMMED, AT REQUEST OF MPO.</u>	ENGINEERING RIGHT-OF-WAY CONSTRUCTION	FY 2018 - \$36,000 FY 2018 - \$9,000 FY 2019 - \$48,000 FY 2019 - \$12,000 FY 2020 - \$240,000 FY 2020 - \$60,000 \$405,000	(TAP) (L) (TAP) (L) (TAP) (L)
EB-5879 ALAMANCE <b>PROJ.CATEGORY</b> DIVISION	US 70 (NORTH CHURCH STREET), SR 1716 (GRAHAM- HOPEDALE ROAD) TO SR 1719 (SELLARS MILL ROAD) IN BURLINGTON. CONSTRUCT SIDEWALK. <u>ACCELERATE RIGHT-OF-WAY FROM FY 20 TO FY 18</u> <u>AND CONSTRUCTION FROM FY 21 TO FY 18 TO</u> <u>REFLECT CURRENT CITY DELIVERY SCHEDULE.</u>	ENGINEERING RIGHT-OF-WAY CONSTRUCTION	FY 2018 - \$13,000 FY 2018 - \$3,000 FY 2018 - \$22,000 FY 2018 - \$6,000 FY 2018 - \$53,000 FY 2018 - \$13,000 \$110,000	(TAP) (L) (TAP) (L) (TAP) (L)
* EL-5101 Guilford <b>Proj.category</b> Division	VARIOUS, PEDESTRIAN AND BICYCLE PROJECTS IN THE GREENSBORO URBAN AREA METROPOLITAN PLANNING ORGANIZATION (GUAMPO). <u>COST INCREASE EXCEEDING \$2 MILLION AND 25%</u> <u>THRESHOLDS.</u>	CONSTRUCTION	FY 2018 - \$2,106,000 FY 2018 - \$4,180,000 FY 2018 - \$4,571,000 FY 2018 - \$2,714,000 FY 2019 - \$4,130,000 FY 2019 - <u>\$1,033,000</u> \$18,734,000	(CMAQ) (STBGDA) (TAP) (L) (STBGDA) (L)
* I-5712 Guilford <b>Proj.category</b> Statewide	I-40 / US 421, SR 1850 (SANDY RIDGE ROAD) IN GREENSBORO. INTERCHANGE IMPROVEMENTS. <u>TO ALLOW ADDITIONAL TIME FOR PLANNING AND</u> <u>DESIGN, DELAY RIGHT-OF-WAY FROM FY 19 TO FY 20</u> <u>AND CONSTRUCTION FROM FY 21 TO FY 22</u> .	RIGHT-OF-WAY UTILITIES CONSTRUCTION	FY 2020 - \$7,700,000 FY 2020 - \$200,000 FY 2022 - <u>\$7,800,000</u> \$15,700,000	(NHP) (NHP) (NHP)
* R-5725 Guilford <b>Proj.category</b> Regional	NC 68, SR 2129 (FOGLEMAN ROAD) TO NC 150 INTERSECTION IN OAK RIDGE. INTERSECTION IMPROVEMENTS, ACCESS MANAGEMENT AND SAFETY ENHANCEMENTS. <u>REVISE DESCRIPTION TO INCLUDE U-6012 SCOPE; TO</u> <u>ALLOW ADDITIONAL TIME FOR PLANNING AND</u> <u>DESIGN, ADD RIGHT-OF-WAY IN FY 18 NOT</u> <u>PREVIOUSLY PROGRAMMED (DELAY FROM 16-25</u> <u>STIP) AND DELAY CONSTRUCTION FROM FY 18 TO FY</u> <u>19.</u>	RIGHT-OF-WAY UTILITIES CONSTRUCTION	FY 2018 - \$1,287,000 FY 2018 - \$500,000 FY 2019 - <u>\$5,911,000</u> \$7,698,000	

<u>These items are for informational purposes only and subject to future NC Board of Transportation approval.</u> <u>It is anticipated that these items will be considered for NC Board of Transportation approval in 30 days.</u>

\* INDICATES FEDERAL AMENDMENT

### HIGHWAY PROGRAM

### **STIP MODIFICATIONS**

DIVISION 7 U-4758 GUILFORD PROJ.CATEGORY DIVISION	SR 1818 (JOHNSON STREET) / SR 1850 (SANDY RIDGE ROAD), SR 1820 (SKEET CLUB ROAD) TO I-40 IN HIGH POINT. WIDEN TO FOUR LANES. <u>TO ALLOW ADDITIONAL TIME FOR PLANNING AND</u> <u>DESIGN, DELAY RIGHT-OF-WAY FROM FY 18 TO FY 19</u> <u>AND CONSTRUCTION FROM FY 20 TO FY 21.</u>	RIGHT-OF-WAY CONSTRUCTION	FY 2019 - \$4,000,000 FY 2019 - \$1,000,000 FY 2021 - \$2,776,000 FY 2021 - \$9,830,000 FY 2021 - <u>\$694,000</u> \$18,300,000	(HP) (S(M)) (HP) (STBG) (S(M))
U-5754 GUILFORD <b>PROJ.CATEGORY</b> REGIONAL	US 29 / US 70 / US 220 (O'HENRY BOULEVARD), I-40 / BUSINESS 85 TO SOUTH OF FLORIDA STREET IN GREENSBORO. ADD LANE ON I-40 / BUSINESS 85 EASTBOUND RAMP ONTO NORTHBOUND US 29 / US 70 / US 220 AND EXTEND US 29 / US 70 / US 220 SOUTHBOUND RAMP ONTO SR 3762 (MARTIN LUTHER KING, JR. DRIVE) <u>TO ALLOW ADDITIONAL TIME FOR PLANNING AND</u> <u>DESIGN, DELAY RIGHT-OF-WAY FROM FY 18 TO FY 19</u> <u>AND CONSTRUCTION FROM FY 18 TO FY 20.</u>	RIGHT-OF-WAY UTILITIES CONSTRUCTION	FY 2019 - \$548,000 FY 2019 - \$66,000 FY 2020 - \$5,483,000 FY 2021 - \$5,483,000 FY 2022 - <u>\$5,483,000</u> \$17,063,000	(T) (T) (T) (T)
* U-5842 Guilford <b>Proj.category</b> Division	PISGAH CHURCH ROAD, NORTH ELM STREET IN GREENSBORO. INTERSECTION IMPROVEMENTS. <u>ADD RIGHT-OF-WAY IN FY 18 NOT PREVIOUSLY</u> <u>PROGRAMMED (DELAY FROM 16-25 STIP) TO REFLECT</u> <u>CURRENT DELIVERY SCHEDULE.</u>	RIGHT-OF-WAY	FY 2018 - \$144,000 FY 2018 - \$36,000 FY 2019 - \$600,000 FY 2019 - <u>\$150,000</u> \$930,000	(L) (STBG)
U-5896 GUILFORD <b>PROJ.CATEGORY</b> DIVISION	US 29 / US 70 / BUSINESS 85, SR 1009 (SOUTH MAIN STREET) IN HIGH POINT. RECONSTRUCT INTERCHANGE. <u>TO REFLECT FUNDING SOURCE CHANGE FROM</u> FEDERAL TO STATE, DELAY CONSTRUCTION FROM FY 20 TO FY 21 (NOTE: NO CHANGE IN DELIVERY SCHEDULE).	RIGHT-OF-WAY UTILITIES CONSTRUCTION	FY 2019 - \$2,310,000 FY 2019 - \$500,000 FY 2021 - <u>\$12,012,000</u> \$14,822,000	(T) (T) (T)
* U-6045 Guilford <b>Proj.category</b> Division	SR 1850 (SANDY RIDGE ROAD), I-40 TO SR 1008 (WEST MARKET STREET) IN GREENSBORO. WIDEN TO MULTILANES. <u>TO ALLOW ADDITIONAL TIME FOR PLANNING AND</u> <u>DESIGN, DELAY RIGHT-OF-WAY FROM FY 18 TO FY 20</u> <u>AND CONSTRUCTION FROM FY 20 TO FY 22.</u>	RIGHT-OF-WAY UTILITIES CONSTRUCTION	FY 2020 - \$4,300,000 FY 2020 - \$500,000 FY 2022 - <u>\$13,661,000</u> \$18,461,000	

<u>These items are for informational purposes only and subject to future NC Board of Transportation approval.</u> <u>It is anticipated that these items will be considered for NC Board of Transportation approval in 30 days.</u>

\* INDICATES FEDERAL AMENDMENT

### **HIGHWAY PROGRAM**

### **STIP MODIFICATIONS**

<b>DIVISION 7</b> * Y-4807B GUILFORD <b>PROJ.CATEGORY</b> DIVISION	LOWDERMILK STREET SYKES AVENUE, PINE STREET CROSSING CLOSURE AND LOWDERMILK STREET / SYKES AVENUE REALIGNMENT IN GREENSBORO. <u>PER REQUEST BY RAIL DIVISION, ADD RIGHT-OF-WAY</u> <u>IN FY 18 NOT PREVIOUSLY PROGRAMMED (DELAY</u> <u>FROM 16-25 STIP) AND DELAY CONSTRUCTION FROM</u> <u>FY 18 TO FY 19</u>	RIGHT-OF-WAY CONSTRUCTION	FY 2018 - FY 2019 -	\$960,000 <u>\$1,100,000</u> \$2,060,000	(L) (O)
DIVISION 8 * R-3830 LEE PROJ.CATEGORY DIVISION	NC 42; SR 1579 (BROADWAY ROAD / NORTH MAIN STREET), NC 42, US 421 (HORNER BOULEVARD) IN SANFORD TO SR 1579 (BROADWAY ROAD) AND SR 1579 (BROADWAY ROAD / NORTH MAIN STREET), NC 42 (AVENTS FERRY ROAD) TO SR 1538 (EAST HARRINGTON AVENUE) IN BROADWAY. WIDEN TO MULTILANES. <u>COST INCREASE EXCEEDING \$2 MILLION AND 25%</u> <u>THRESHOLDS</u>	CONSTRUCTION	FY 2021 -	\$10,400,000 \$10,400,000 <u>\$10,400,000</u> \$31,200,000	(T) (T) (T)
U-5727 LEE <b>PROJ.CATEGORY</b> REGIONAL	US 1 / US 15 / US 501, SOUTH OF NC 78 (TRAMWAY ROAD) / SR 1303 (CENTER CHURCH ROAD) TO PENDERGRASS ROAD IN SANFORD. CONVERT AT- GRADE INTERSECTION TO GRADE SEPARATION AND RELOCATE NC 78 TO TIE INTO INTERCHANGE. <u>TO ALLOW ADDITIONAL TIME FOR PLANNING AND</u> DESIGN, DELAY RIGHT-OF-WAY FROM FY 18 TO FY 19.	RIGHT-OF-WAY CONSTRUCTION	FY 2019 - FY 2020 - FY 2021 - FY 2022 -	\$3,600,000 \$8,816,000 \$8,816,000 \$8,816,000 \$30,048,000	(NHP) (NHP) (NHP) (NHP)
U-5743 RANDOLPH <b>PROJ.CATEGORY</b> REGIONAL	NC 42, SR 2237 (EAST SALISBURY STREET) TO NORTH OF US 64 / NC 49 (DIXIE DRIVE) IN ASHEBORO. WIDEN TO THREE LANES. <u>REVISE PROJECT DESCRIPTION AT REQUEST OF</u> <u>DIVISION, BASED ON PROJECT SCOPING.</u>	RIGHT-OF-WAY UTILITIES CONSTRUCTION	FY 2019 - FY 2019 - FY 2020 -	\$1,251,000 \$150,000 <u>\$6,056,000</u> \$7,457,000	(T) (T) (T)
U-5975 LEE <b>PROJ.CATEGORY</b> REGIONAL	US 1 / US 15 / US 501, US 15 / US 501 (WHITE HILL ROAD) TO SR 1334 (PENDERGRASS ROAD) IN SANFORD. UPGRADE TO SUPERSTREET. <u>TO ALLOW ADDITIONAL TIME FOR PLANNING AND</u> <u>DESIGN, DELAY RIGHT-OF-WAY FROM FY 18 TO FY 19.</u>	RIGHT-OF-WAY UTILITIES CONSTRUCTION	FY 2019 - FY 2019 - FY 2020 - FY 2021 -	\$22,957,000 \$2,755,000 \$6,373,000 \$6,373,000 \$38,458,000	(T) (T) (T) (T)

<u>These items are for informational purposes only and subject to future NC Board of Transportation approval.</u> <u>It is anticipated that these items will be considered for NC Board of Transportation approval in 30 days.</u>

\* INDICATES FEDERAL AMENDMENT

### **STIP MODIFICATIONS**

DIVISION 9 * C-4908H ROWAN PROJ.CATEGORY EXEMPT	MAIN STREET, "D" AVENUE TO SUNSET DRIVE <u>ADD CONSTRUCTION IN FY 18 NOT PREVIOUSLY</u> <u>PROGRAMMED (DELAY FROM 16-25 STIP) TO REFLECT</u> <u>CITY'S LATEST PROJECT DELIVERY SCHEDULE</u>	CONSTRUCTION	FY 2018 - \$107,000 FY 2018 - <u>\$27,000</u> \$134,000	(CMAQ) (L)
* I-5823 DAVIE <b>PROJ.CATEGORY</b> STATEWIDE	I-40, IREDELL COUNTY LINE TO 0.5 MILE WEST OF US 601. PAVEMENT REHABILITATION. <u>COST INCREASE EXCEEDING \$2 MILLION AND 25%</u> <u>THRESHOLDS</u>	CONSTRUCTION	FY 2019 - <u>\$38,700,000</u> \$38,700,000	(NHFP)
* I-5950 DAVIDSON <b>PROJ.CATEGORY</b> STATEWIDE	I-85, US 29 / US 52 / US 70 / BUS-85 TO NORTH OF SR 2205 (OLD US 64), AND NC 109 IN THOMASVILLE TO RANDOLPH COUNTY LINE. PAVEMENT REHABILITATION. <u>CHANGE PROJECT LIMITS TO INCORPORATE SCOPE</u> <u>OF I-5951 AT THE REQUEST OF DIVISION OFFICE</u>	CONSTRUCTION	FY 2022 - <u>\$8,306,000</u> \$8,306,000	(NHPIM)
R-5737 Davidson <b>Proj.category</b> Division	US 29 / US 70 / BUSINESS 85, SR 1798 (OLD GREENSBORO ROAD). CONVERT AT-GRADE INTERSECTION TO INTERCHANGE. <u>ACCELERATE RIGHT-OF-WAY FROM FY 19 TO FY 18</u> <u>AND CONSTRUCTION FROM FY 21 TO FY 20 TO</u> <u>REFLECT CURRENT DELIVERY SCHEDULE.</u>	RIGHT-OF-WAY CONSTRUCTION	FY 2018 - \$700,000 FY 2018 - \$2,900,000 FY 2020 - \$7,500,000 FY 2021 - \$7,500,000 \$18,600,000	(T) (O) (T) (T)
R-5768 Stokes <b>Proj.category</b> Division	US 311, NC 65 IN WALNUT COVE. UPGRADE INTERSECTION AND IMPROVE RAILROAD CROSSING. <u>TO ALLOW COORDINATION WITH R-5828, DELAY</u> <u>CONSTRUCTION FROM FY 19 TO FY 20.</u>	RIGHT-OF-WAY UTILITIES CONSTRUCTION	FY 2018 - \$1,800,000 FY 2018 - \$300,000 FY 2020 - \$2,150,000 \$4,250,000	(STBG) (STBG) (STBG)
* U-5757 DAVIDSON <b>PROJ.CATEGORY</b> REGIONAL	NC 8 (WINSTON ROAD), 9TH STREET TO SR 1408 (BIESECKER ROAD) IN LEXINGTON. WIDEN TO MULTILANES. <u>TO ALLOW ADDITIONAL TIME TO COMPLETE</u> <u>PROJECT DESIGN, DELAY CONSTRUCTION FROM FY</u> <u>19 TO FY 21. ADD RIGHT-OF-WAY IN FY 19 NOT</u> <u>PREVIOUSLY PROGRAMMED (DELAY FROM 16-25</u> <u>STIP).</u>	RIGHT-OF-WAY UTILITIES CONSTRUCTION	FY 2019 - \$15,203,000 FY 2019 - \$530,000 FY 2021 - <u>\$1,254,000</u> \$16,987,000	(T)

<u>These items are for informational purposes only and subject to future NC Board of Transportation approval.</u> It is anticipated that these items will be considered for NC Board of Transportation approval in 30 days.

### \* INDICATES FEDERAL AMENDMENT

### HIGHWAY PROGRAM

### STIP MODIFICATIONS

<b>DIVISION 10</b> * AV-5731 CABARRUS <b>PROJ.CATEGORY</b> REGIONAL	CONCORD REGIONAL AIRPORT (JQF), SOUTH DEVELOPMENT AREA APRON EXPANSION - PHASE II: APRON EXPANSION (DESIGN & CONSTRUCTION) <u>TO ALLOW ADDITIONAL TIME FOR PLANNING AND</u> <u>DESIGN, DELAY CONSTRUCTION FROM FY 18 TO FY 21</u>	CONSTRUCTION	FY 2021 - \$300,000 FY 2021 - <u>\$7,617,000</u> \$7,917,000	(T) (O)
B-4974 STANLY <b>PROJ.CATEGORY</b> HWY FUNDS	NC 24/NC 27/NC 73, REPLACE BRIDGE 830051 OVER PEE DEE RIVER, (COORDINATE WITH R-2530). <u>TO ALLOW ADDITIONAL TIME FOR PLANNING DELAY</u> <u>RIGHT-OF-WAY FROM FY 17 TO FY 18</u>	RIGHT-OF-WAY CONSTRUCTION	FY 2018 - \$2,861,000 FY 2019 - <u>\$17,900,000</u> \$20,761,000	(HFB) (HFB)
* B-5378 MECKLENBURG <b>PROJ.CATEGORY</b> DIVISION	MICHAEL BAKER ROAD, REPLACE BRIDGE 590210 OVER BRIAR CREEK IN CHARLOTTE. <u>TO ALLOW ADDITIONAL TIME FOR PLANNING DELAY</u> <u>CONSTRUCTION FROM FY 17 TO FY 18</u>	CONSTRUCTION	FY 2018 - \$1,360,000 FY 2018 - <u>\$340,000</u> \$1,700,000	(STPOFF) (L)
* B-5930 MECKLENBURG <b>PROJ.CATEGORY</b> DIVISION	SARDIS LANE, REPLACE BRIDGE 590433 OVER MCALPINE CREEK. <u>TO ALLOW ADDITIONAL TIME FOR PLANNING AND</u> <u>DESIGN DELAY RIGHT-OF-WAY FROM FY 17 TO FY 18</u> <u>AND CONSTRUCTION FROM FY 17 TO FY 18</u>	RIGHT-OF-WAY CONSTRUCTION	FY 2018 - \$50,000 FY 2018 - \$13,000 FY 2018 - \$625,000 FY 2018 - <u>\$156,000</u> \$844,000	(STBGOFF) (L) (STBGOFF) (L)
* C-5157 CABARRUS <b>PROJ.CATEGORY</b> EXEMPT	HARRISBURG, CONSTRUCT SIDEWALKS ON TOM QUERY ROAD, ROBINSON CHURCH ROAD AND STALLINGS ROAD IN HARRISBURG. <u>TO ALLOW ADDITIONAL TIME FOR PLANNING AND</u> <u>DESIGN DELAY CONSTRUCTION FROM FY 17 TO FY 18</u>	CONSTRUCTION	FY 2018 - \$378,000 FY 2018 - <u>\$95,000</u> \$473,000	(CMAQ) (L)
* C-5502 CABARRUS <b>PROJ.CATEGORY</b> EXEMPT	LITTLE TEXAS ROAD, LITTLE TEXAS ROAD IN KANNAPOLIS, FOREST PARK DRIVE TO EXISTING SIDEWALK SOUTH OF MISSION TRIPP STREET. CONSTRUCT 800 FEET OF SIDEWALK. <u>TO ALLOW ADDITIONAL TIME FOR PLANNING DELAY</u> CONSTRUCTION FROM FY 17 TO FY 18	CONSTRUCTION	FY 2018 - \$132,000 FY 2018 - <u>\$44,000</u> \$176,000	

<u>These items are for informational purposes only and subject to future NC Board of Transportation approval.</u> It is anticipated that these items will be considered for NC Board of Transportation approval in 30 days.

\* INDICATES FEDERAL AMENDMENT

### **STIP MODIFICATIONS**

DIVISION 10 * C-5503 CABARRUS PROJ.CATEGORY EXEMPT	US 601 NC 24/NC 27, US 601 AND NC 24/NC 27 IN MIDLAND. CONSTRUCT SIDEWALKS. <u>TO ALLOW ADDITIONAL TIME FOR PLANNING DELAY</u> <u>CONSTRUCTION FROM FY 17 TO FY 18</u>	ENGINEERING CONSTRUCTION	FY 2018 - FY 2018 - FY 2018 - FY 2018 - FY 2018	\$11,000 \$3,000 \$101,000 <u>\$25,000</u> \$140,000	
* C-5534 MECKLENBURG <b>PROJ.CATEGORY</b> EXEMPT	CHARLOTTE, SR 4979 (BALLANTYNE COMMONS PARKWAY-MCKEE ROAD) AND NC 16 (PROVIDENCE ROAD) IN CHARLOTTE. CONSTRUCT AN ADDITIONAL LEFT TURN LANE ON SR 4979 AND A SECOND LEFT TURN LANE ON SOUTHBOUND NC 16. <u>TO ALLOW ADDITIONAL TIME FOR PLANNING AND</u> DESIGN DELAY CONSTRUCTION FROM FY 17 TO FY 18	CONSTRUCTION	FY 2018 - FY 2018	\$1,113,000 <u>\$381,000</u> \$1,494,000	(CMAQ) (L)
* C-5557 CABARRUS <b>PROJ.CATEGORY</b> EXEMPT	CONCORD, CITY OF CONCORD'S NE SUBSET SIDEWALKS. INSTALL SIDEWALKS AT VARIOUS LOCATIONS. <u>TO ALLOW ADDITIONAL TIME FOR PLANNING DELAY</u> <u>CONSTRUCTION FROM FY 17 TO FY 18</u>	CONSTRUCTION	FY 2018 - FY 2018	\$420,000 <u>\$105,000</u> \$525,000	(CMAQ) (L)
* EB-4717 STANLY <b>PROJ.CATEGORY</b> TRANSITION	LOCUST, CONSTRUCT BIKE/PEDESTRIAN TRAIL ALONG TOWN SEWER EASEMENTS IN LOCUST. <u>TO ALLOW ADDITIONAL TIME FOR PLANNING AND</u> <u>DESIGN DELAY CONSTRUCTION FROM FY 17 TO FY 18</u>	CONSTRUCTION	FY 2018	\$250,000 \$250,000	(STPEB)
* EB-5775 Mecklenburg <b>Proj.category</b> Division	CORNELIUS, SOUTH PRONG ROCKY RIVER GREENWAY (SOUTH STREET - MAIN STREET). CONSTRUCT GREENWAY. <u>TO ALLOW ADDITIONAL TIME FOR PLANNING AND</u> <u>DESIGN DELAY CONSTRUCTION FROM FY 17 TO FY 18</u>	CONSTRUCTION	FY 2018 - FY 2018	\$840,000 <u>\$210,000</u> \$1,050,000	(STBGDA) (L)
* EB-5779 MECKLENBURG <b>PROJ.CATEGORY</b> DIVISION	MATTHEWS, PLEASANT PLAINS ROAD BICYCLE LANES (TRADE STREET - MCKEE ROAD). CONSTRUCT MULTI- USE PATH. <u>ADD PRELIMINARY ENGINEERING, REMOVE</u> <u>CONSTRUCTION, AND DELAY RIGHT-OF-WAY FROM</u> <u>FY 19 TO FY 20 AT REQUEST OF MPO.</u>	ENGINEERING RIGHT-OF-WAY	FY 2019 - FY 2019 - FY 2020 - FY 2020	\$132,000 \$33,000 \$88,000 \$22,000 \$275,000	(L) (STBGDA)

<u>These items are for informational purposes only and subject to future NC Board of Transportation approval.</u> <u>It is anticipated that these items will be considered for NC Board of Transportation approval in 30 days.</u>

\* INDICATES FEDERAL AMENDMENT

### **STIP MODIFICATIONS**

DIVISION 10 EB-5783 MECKLENBURG PROJ.CATEGORY DIVISION	MATTHEWS, SAM NEWELL ROAD MULTI-USE PATH, NORTHEAST PARKWAY TO CROWN POINT ELEMENTARY SCHOOL. CONSTRUCT GREENWAY. <u>ADD CONSTRUCTION IN FY 19 NOT PREVIOUSLY</u> <u>PROGRAMMED.</u>	ENGINEERING RIGHT-OF-WAY CONSTRUCTION	FY 2018 - FY 2018 - FY 2018 - FY 2018 - FY 2019 - FY 2019 -	\$120,000 \$30,000 \$200,000 \$50,000 \$640,000 \$160,000 \$1,200,000	(L) (STBGDA) (L) (STBGDA)
* EB-5786 MECKLENBURG <b>PROJ.CATEGORY</b> DIVISION	MECKLENBURG COUNTY, LITTLE SUGAR CREEK GREENWAY EXTENSION, RAMBLEWOOD LANE TO BURNT MILL ROAD. CONSTRUCT GREENWAY. <u>TO ALLOW ADDITIONAL TIME FOR PLANNING AND</u> <u>DESIGN DELAY CONSTRUCTION FROM FY 17 TO FY 18</u>	CONSTRUCTION	FY 2018 - FY 2018		(STBGDA) (L)
* EB-5817 Mecklenburg <b>Proj.category</b> Division	CORNELIUS, MCDOWELL CREEK GREENWAY, MAGNOLIA PLAZA TO WESTMORELAND ROAD. CONSTRUCT GREENWAY. <u>TO ALLOW ADDITIONAL TIME FOR PLANNING AND</u> <u>DESIGN DELAY CONSTRUCTION FROM FY 17 TO FY 18</u>	CONSTRUCTION	FY 2018 - FY 2018		(STBGDA) (L)
* EB-5819 UNION <b>PROJ.CATEGORY</b> DIVISION	WAXHAW, DOWNTOWN WAXHAW PEDESTRIAN AND BICYCLE FACILITY ENHANCEMENTS. <u>TO ALLOW ADDITIONAL TIME FOR PLANNING AND</u> <u>DESIGN DELAY CONSTRUCTION FROM FY 17 TO FY 18</u>	CONSTRUCTION	FY 2018 - FY 2018	\$515,000 \$515,000 \$1,030,000	(TAPDA) (L)
* EB-5820 MECKLENBURG <b>PROJ.CATEGORY</b> DIVISION	CHARLOTTE, CHARLOTTE B-CYCLE EXPANSION. <u>TO ALLOW ADDITIONAL TIME FOR PLANNING AND</u> <u>DESIGN DELAY CONSTRUCTION FROM FY 17 TO FY 18</u>	CONSTRUCTION	FY 2018 - FY 2018	\$675,000 <u>\$169,000</u> \$844,000	(TAPDA) (L)
* EB-5829 MECKLENBURG <b>PROJ.CATEGORY</b> DIVISION	MATTHEWS, CONSTRUCT FOUR MILE CREEK GREENWAY CROSSING UNDER SR 3448 (SOUTH TRADE STREET) <u>TO ALLOW ADDITIONAL TIME FOR PLANNING DELAY</u> <u>CONSTRUCTION FROM FY 17 TO FY 18</u>	CONSTRUCTION		\$1,114,000 <u>\$279,000</u> \$1,393,000	

<u>These items are for informational purposes only and subject to future NC Board of Transportation approval.</u> It is anticipated that these items will be considered for NC Board of Transportation approval in 30 days.

\* INDICATES FEDERAL AMENDMENT

### **STIP MODIFICATIONS**

DIVISION 10 * EB-5929 MECKLENBURG PROJ.CATEGORY DIVISION	CHARLOTTE, BELK GREENWAY CONNECTOR PHASE ONE. EAST STONEWALL STREET AT SOUTH DAVIDSON STREET TO SOUTH KINGS DRIVE. <u>ACCELERATE PRELIMINARY ENGINEERING FROM FY</u> <u>19 TO FY 18 AT REQUEST OF MPO.</u>	ENGINEERING RIGHT-OF-WAY CONSTRUCTION	FY 2018 - \$97,000 FY 2018 - \$24,000 FY 2020 - \$69,000 FY 2020 - \$17,000 FY 2021 - \$1,550,000 FY 2021 - <u>\$388,000</u> \$2,145,000	) (L) ) (STBGDA) ) (L) ) (STBGDA) ) (L)
* I-5769 MECKLENBURG <b>PROJ.CATEGORY</b> STATEWIDE	I-77, I-277 TO 0.7 MILE NORTH OF NC 27. PAVEMENT REHABILITATION. <u>TO ALLOW ADDITIONAL TIME FOR PLANNING AND</u> <u>DESIGN DELAY CONSTRUCTION FROM FY 17 TO FY 18</u>	CONSTRUCTION	FY 2018 - <u>\$3,500,000</u> \$3,500,000	- 、 /
* R-5790 ANSON CABARRUS MECKLENBURG STANLY UNION <b>PROJ.CATEGORY</b> DIVISION	VARIOUS, DIVISION 10 PROGRAM TO UPGRADE INTERSECTIONS TO COMPLY WITH THE AMERICANS WITH DISABILITIES ACT (ADA) USING TRANSPORTATION ALTERNATIVES (TA) FUNDS. <u>ADD CONSTRUCTION IN FY 18 NOT PREVIOUSLY</u> <u>PROGRAMMED.</u>	CONSTRUCTION	FY 2018 - \$800,000 FY 2018 - <u>\$200,000</u> \$1,000,000	(S(E))
* U-5107 MECKLENBURG <b>PROJ.CATEGORY</b> TRANSITION	CHARLOTTE, CONSTRUCT TRANSPORTATION IMPROVEMENTS AT THE MARION DIEHL CENTER (QUEENS UNIVERSITY) IN CHARLOTTE. <u>TO ALLOW ADDITIONAL TIME FOR PLANNING AND</u> DESIGN DELAY CONSTRUCTION FROM FY 17 TO FY 18	CONSTRUCTION	FY 2018 - \$620,000 FY 2018 - <u>\$156,000</u> \$776,000	<u>(</u> 0)
U-5761 CABARRUS <b>PROJ.CATEGORY</b> REGIONAL	NC 3 (DALE EARNHARDT BOULEVARD), INTERSECTION OF NC 3 (DALE EARNHARDT BOULEVARD) AND US 29/601 (CANNON BOULEVARD). CONSTRUCT INTERSECTION IMPROVEMENTS. <u>COST INCREASE EXCEEDING \$2 MILLION AND 25%</u> <u>THRESHOLDS</u>	RIGHT-OF-WAY CONSTRUCTION	FY 2019 - \$180,000 FY 2020 - <u>\$4,450,000</u> \$4,630,000	<u>(</u> T)

<u>These items are for informational purposes only and subject to future NC Board of Transportation approval.</u> It is anticipated that these items will be considered for NC Board of Transportation approval in 30 days.

\* INDICATES FEDERAL AMENDMENT

### HIGHWAY PROGRAM

### **STIP MODIFICATIONS**

DIVISION 10 * U-5806 CABARRUS PROJ.CATEGORY DIVISION	SR 2894 (CONCORD MILLS BOULEVARD), INTERSECTION OF SR 2894 (CONCORD MILLS BOULEVARD) AND ENTRANCE #1 - KINGS GRANT PAVILION. CONSTRUCT 2-LANE GRADE SEPARATED DIRECTIONAL LEFT FLYOVER. <u>COST INCREASE EXCEEDING \$2 MILLION AND 25%</u> <u>THRESHOLDS</u>	CONSTRUCTION	FY 2018 -	\$9,500,000 <u>\$2,400,000</u> \$11,900,000	(T) (L)
* U-5906 MECKLENBURG <b>PROJ.CATEGORY</b> EXEMPT	CORNELIUS, SR 2195 (TORRENCE CHAPEL ROAD) AND SR 5544 (WEST CATAWBA AVENUE). INTERSECTION IMPROVEMENTS. <u>TO ALLOW ADDITIONAL TIME FOR PLANNING AND</u> <u>DESIGN DELAY RIGHT-OF-WAY FROM FY 17 TO FY 19</u> <u>AND CONSTRUCTION FROM FY 18 TO FY 20</u>	RIGHT-OF-WAY CONSTRUCTION	FY 2020 -	\$2,000,000 \$2,760,000 <u>\$3,000,000</u> \$7,760,000	(BA) (STBGDA) (BA)
* U-5908 MECKLENBURG <b>PROJ.CATEGORY</b> DIVISION	HUNTERSVILLE, MAIN STREET, NC 115 (OLD STATESVILLE ROAD)/SR 2004 (MOUNT HOLLY- HUNTERSVILLE ROAD) TO SOUTH OF RAMAH CHURCH ROAD. WIDEN AND REALIGN. <u>TO ALLOW ADDITIONAL TIME FOR PLANNING AND</u> <u>DESIGN DELAY RIGHT-OF-WAY FROM FY 17 TO FY 18</u> <u>AND CONSTRUCTION FROM FY 18 TO FY 20</u>	RIGHT-OF-WAY	FY 2020 - FY 2020 -	\$227,000 \$773,000 \$1,000,000 \$4,000,000 \$4,000,000 \$10,000,000	(L) (STBGBA)
DIVISION 11 * EB-5798 WATAUGA PROJ.CATEGORY EXEMPT	US 221, MAIN STREET IN BLOWING ROCK TO MOSES H CONE MEMORIAL PARK AND BASS LAKE. CONSTRUCT SIDEWALK. <u>TO ALLOW ADDITIONAL TIME FOR PLANNING AND</u> <u>DESIGN DELAY CONSTRUCTION FROM FY 17 TO FY 18</u>	CONSTRUCTION	FY 2018 - FY 2018	\$891,000 <u>\$223,000</u> \$1,114,000	(FLAP) (L)
* EB-5806 CALDWELL <b>PROJ.CATEGORY</b> DIVISION	LENOIR, HOSPITAL AVENUE, HARPER AVENUE TO US 321 (BLOWING ROCK BOULEVARD). CONSTRUCT SIDEWALK. <u>TO ALLOW ADDITIONAL TIME FOR PLANNING DELAY</u> <u>RIGHT OF WAY FROM FY 17 TO FY 18</u>	CONSTRUCTION RIGHT OF WAY CONSTRUCTION	FY 2018 - FY 2018 - FY 2019 - FY 2019 -	\$40,000 \$10,000 \$520,000 <u>\$130,000</u> \$700,000	. ,

<u>These items are for informational purposes only and subject to future NC Board of Transportation approval.</u> <u>It is anticipated that these items will be considered for NC Board of Transportation approval in 30 days.</u>

\* INDICATES FEDERAL AMENDMENT

### **STIP MODIFICATIONS**

DIVISION 11 * R-5775 CALDWELL PROJ.CATEGORY EXEMPT	GRANITE FALLS, INTERSECTION OF US 321 AND SR 1109 (PINEWOODS ROAD EXTENSION). CONSTRUCT INTERSECTION IMPROVEMENTS. <u>TO ALLOW ADDITIONAL TIME FOR PLANNING DELAY</u> <u>RIGHT OF WAY FROM FY 17 TO FY 18</u>	RIGHT-OF-WAY CONSTRUCTION	FY 2018 - \$280,00 FY 2018 - \$70,00 FY 2018 - \$800,00 FY 2018 - <u>\$200,00</u> \$1,350,00	0 (S(M)) 0 (STBGDA) 0 (S(M))
* R-5791 ALLEGHANY ASHE AVERY CALDWELL SURRY WATAUGA WILKES YADKIN <b>PROJ.CATEGORY</b> DIVISION	VARIOUS, DIVISION 11 PROGRAM TO UPGRADE INTERSECTIONS TO COMPLY WITH THE AMERICANS WITH DISABILITIES ACT (ADA) USING TRANSPORTATION ALTERNATIVES (TA) FUNDS. ADD CONSTRUCTION IN FY 18 NOT PREVIOUSLY PROGRAMMED.	CONSTRUCTION	FY 2018 - \$800,00 FY 2018 - <u>\$200,00</u> \$1,000,00	<u>)</u> (S(E))
* U-5715 WATAUGA <b>PROJ.CATEGORY</b> STATEWIDE	US 321/421, NC 194 (KING STREET), COLLEGE STREET INTERSECTION. CONSTRUCT IMPROVEMENTS. <u>TO ALLOW ADDITIONAL TIME FOR PLANNING AND</u> <u>DESIGN DELAY RIGHT-OF-WAY FROM FY 17 TO FY 18</u> <u>AND CONSTRUCTION FROM FY 18 TO FY 19</u>	RIGHT-OF-WAY CONSTRUCTION	FY 2018 - \$45,00 FY 2019 - <u>\$190,00</u> \$235,00	<u>)</u> (T)
<b>DIVISION 12</b> * AV-5741 CATAWBA <b>PROJ.CATEGORY</b> DIVISION	HICKORY REGIONAL AIRPORT (HKY), 600 FEET EXTENSION OF RUNWAY 6 - PHASE I AND II. <u>TO ALLOW ADDITIONAL TIME FOR PLANNING AND</u> <u>DESIGN DELAY CONSTRUCTION FROM FY 17 TO FY 18</u>	CONSTRUCTION	FY 2018 - \$3,460,00 FY 2018 - <u>\$384,00</u> \$3,844,00	<u>)</u> (O)
* C-5195 CATAWBA <b>PROJ.CATEGORY</b> EXEMPT	CLAREMONT, CONSTRUCT SIDEWALKS AT VARIOUS LOCATIONS IN CLAREMONT. <u>TO ALLOW ADDITIONAL TIME FOR PLANNING AND</u> <u>DESIGN DELAY CONSTRUCTION FROM FY 17 TO FY 18</u>	CONSTRUCTION	FY 2018 - \$496,00 FY 2018 - <u>\$124,00</u> \$620,00	<u>)</u> (L)

<u>These items are for informational purposes only and subject to future NC Board of Transportation approval.</u> <u>It is anticipated that these items will be considered for NC Board of Transportation approval in 30 days.</u>

\* INDICATES FEDERAL AMENDMENT

### HIGHWAY PROGRAM

### **STIP MODIFICATIONS**

DIVISION 12 * C-5196 CATAWBA PROJ.CATEGORY EXEMPT	HICKORY, 16TH STREET (SANDY RIDGE ROAD) AT 29 TH. AVENUE NE AND 21 ST. AVENUE NE IN HICKORY. CONSTRUCT ROUNDABOUTS. <u>TO ALLOW ADDITIONAL TIME FOR PLANNING AND</u> <u>DESIGN DELAY RIGHT-OF-WAY FROM FY 17 TO FY 18</u> <u>AND CONSTRUCTION FROM FY 18 TO FY 19</u>	RIGHT-OF-WAY CONSTRUCTION	FY 2018 - FY 2018 - FY 2019 - FY 2019	\$975,000 \$244,000 \$2,722,000 \$680,000 \$4,621,000	
* C-5505 GASTON <b>PROJ.CATEGORY</b> EXEMPT	BELMONT, RAIL TRAIL, WOODLAWN AVENUE TO BELMONT ABBEY COLLEGE AND DOWNTOWN. CONVERT ABANDONED NCDOT RAILROAD LINE TO A PEDESTRIAN TRAIL. <u>TO ALLOW ADDITIONAL TIME FOR PLANNING AND</u> <u>DESIGN DELAY CONSTRUCTION FROM FY 17 TO FY 18</u>	CONSTRUCTION	FY 2018	\$1,040,000 \$1,040,000	(CMAQ)
* C-5508 GASTON <b>PROJ.CATEGORY</b> EXEMPT	DALLAS, DALLAS-HIGH SHOALS ROAD (OLD US 321), DALLAS CHERRYVILLE HIGHWAY TO PARK ROAD AND EAST ON PARK ROAD TO SAM RHYME COURT. CONSTRUCT SIDEWALKS. <u>DELETE PROJECT. IMPROVEMENTS INCLUDED IINTO</u> <u>C-5606D.</u>	CONSTRUCTION		\$190,000 \$47,000 \$237,000	(CMAQ) (L)
* C-5566 GASTON <b>PROJ.CATEGORY</b> EXEMPT	GASTONIA, GPS AUTHOMATIC VEHICLE LOCATOR PROGRAM FOR FLEET VEHICLES. <u>TO ALLOW ADDITIONAL TIME FOR PLANNING AND</u> <u>DESIGN DELAY CONSTRUCTION FROM FY 17 TO FY 18</u>	IMPLEMENTATION	I FY 2018 - FY 2018		(CMAQ) (L)
* C-5623 GASTON <b>PROJ.CATEGORY</b> EXEMPT	CRAMER MOUNTAIN ROAD, BALTIMORE DRIVE TO SOUTH NEW HOPE ROAD. CONSTRUCT SIDEWALK. <u>TO ALLOW ADDITIONAL TIME FOR PLANNING AND</u> <u>DESIGN DELAY RIGHT-OF-WAY FROM FY 17 TO FY 18</u> <u>AND CONSTRUCTION FROM FY 18 TO FY 19</u>	RIGHT-OF-WAY	FY 2018 - FY 2018 - FY 2019 - FY 2019	\$5,000 \$2,000 \$360,000 <u>\$110,000</u> \$477,000	(CMAQ) (L) (CMAQ) (L)
* C-5624 CATAWBA <b>PROJ.CATEGORY</b> EXEMPT	CONOVER, CONOVER BIKE LANE PROJECT (1ST STREET/US 70) <u>TO ALLOW ADDITIONAL TIME FOR PLANNING AND</u> <u>DESIGN DELAY CONSTRUCTION FROM FY 17 TO FY 18</u>	ENGINEERING CONSTRUCTION	FY 2018 - FY 2018 - FY 2018 - FY 2018 - FY 2018	\$190,000 \$48,000 \$1,704,000 \$426,000 \$2,368,000	

<u>These items are for informational purposes only and subject to future NC Board of Transportation approval.</u> <u>It is anticipated that these items will be considered for NC Board of Transportation approval in 30 days.</u>

\* INDICATES FEDERAL AMENDMENT

### HIGHWAY PROGRAM

### **STIP MODIFICATIONS**

DIVISION 12 * EB-5531 GASTON PROJ.CATEGORY TRANSITION	BESSEMER CITY, PHASE I: 12TH STREET, CHADWICK COURT TO KAISER ROAD. PHASE II: YELLOW JACKET LANE/BESS TOWN ROAD, 12TH STREET TO 14TH STREET (NC 274). CONSTRUCT SIDEWALKS. <u>TO ALLOW ADDITIONAL TIME FOR PLANNING AND</u> <u>DESIGN DELAY CONSTRUCTION FROM FY 17 TO FY 18</u>	CONSTRUCTION	FY 2018	\$300,000 \$300,000	(STPEB)
* EB-5701 GASTON <b>PROJ.CATEGORY</b> DIVISION	US 29/74 (EAST FRANKLIN BOULEVARD), SR 2200 (COX ROAD) TO CITY LIMITS. CONSTRUCT MISSING SIDEWALK ON NORTH SIDE. <u>TO ALLOW ADDITIONAL TIME FOR PLANNING AND</u> <u>DESIGN DELAY RIGHT-OF-WAY FROM FY 17 TO FY 18</u> <u>AND CONSTRUCTION FROM FY 17 TO FY 18</u>	RIGHT-OF-WAY	FY 2018 - FY 2018 - FY 2018 - FY 2018 - FY 2018	\$116,000 \$29,000 \$875,000 \$219,000 \$1,239,000	(TAP) (L) (TAP) (L)
* EB-5713 GASTON <b>PROJ.CATEGORY</b> DIVISION	VARIOUS, CONSTRUCT PEDESTRIAN IMPROVEMENTS AT THE INTERSECTION OF WILKINSON BOULEVARD AND LAKEWOOD ROAD, WILKINSON BOULEVARD AND MARKET STREET, AND EIGHTH AVENUE AND MARKET STREET. <u>TO ALLOW ADDITIONAL TIME FOR PLANNING AND</u> <u>DESIGN DELAY CONSTRUCTION FROM FY 17 TO FY 18</u>	CONSTRUCTION	FY 2018	<u>\$139,000</u> \$139,000	(SRTS)
* EB-5808 BURKE CALDWELL CATAWBA <b>PROJ.CATEGORY</b> DIVISION	HICKORY, UPGRADE CURRENT PEDESTRIAN SIGNALS AND INSTALL NEW PEDESTRIAN SIGNALS. <u>TO ALLOW ADDITIONAL TIME FOR PLANNING AND</u> <u>DESIGN DELAY CONSTRUCTION FROM FY 17 TO FY 18</u>	CONSTRUCTION	FY 2018 - FY 2018	\$322,000 <u>\$80,000</u> \$402,000	(STBGDA) (L)

* EB-5818	STATESVILLE, CONSTRUCT GREENWAY CONNECTOR	CONSTRUCTION	FY 2018 -	\$1,200,000	(TAPDA)
IREDELL	UNDER US 21 (TURNERSBURG HIGHWAY).		FY 2018 -	\$470,000	(L)
PROJ.CATEGORY	TO ALLOW ADDITIONAL TIME FOR PLANNING AND			\$1,670,000	
DIVISION	DESIGN DELAY CONSTRUCTION FROM FY 17 TO FY 18				

<u>These items are for informational purposes only and subject to future NC Board of Transportation approval.</u> <u>It is anticipated that these items will be considered for NC Board of Transportation approval in 30 days.</u>

\* INDICATES FEDERAL AMENDMENT

### **STIP MODIFICATIONS**

### **DIVISION 12**

* I-5991	I-40, US 321 TO NC 16. WIDEN TO SIX LANES.
CATAWBA	MODIFY LIMITS AND SEGMENT PROJECT TO
PROJ.CATEGORY	SEGMENTS A AND B. SEGMENT B PROGRAMMED
STATEWIDE	FOR PLANNING AND ENVIRONMENTAL STUDIES ONLY.

* P-5200D GASTON <b>PROJ.CATEGORY</b> TRANSITION	P & N CORRIDOR REACTIVATION, BELMONT SPUR <u>TO ALLOW ADDITIONAL TIME FOR PLANNING DELAY</u> <u>RIGHT OF WAY FROM FY 17 TO FY 18</u>	RIGHT-OF-WAY CONSTRUCTION	FY 2018 - \$50,000 FY 2018 - <u>\$850,000</u> \$900,000	(STBGE)
* R-3833C IREDELL <b>PROJ.CATEGORY</b> DIVISION	SR 1100 (BRAWLEY SCHOOL ROAD), I-77 TO US 21 <u>COST INCREASE EXCEEDING \$2 MILLION AND 25%</u> <u>THRESHOLDS</u>	RIGHT-OF-WAY CONSTRUCTION	FY 2019 - \$5,200,000 FY 2020 - \$14,910,000 FY 2020 - <u>\$890,000</u> \$21,000,000	(T) (L)
* R-5792 ALEXANDER CATAWBA CLEVELAND GASTON IREDELL LINCOLN <b>PROJ.CATEGORY</b> DIVISION	VARIOUS, DIVISION 12 PROGRAM TO UPGRADE INTERSECTIONS TO COMPLY WITH THE AMERICANS WITH DISABILITIES ACT (ADA) USING TRANSPORTATION ALTERNATIVES (TA) FUNDS. <u>ADD CONSTRUCTION IN FY 18 NOT PREVIOUSLY</u> <u>PROGRAMMED.</u>	CONSTRUCTION	FY 2018 - \$800,000 FY 2018 - <u>\$200,000</u> \$1,000,000	(S(E))

* U-5775	US 74 BUSINESS (MARION STREET), INTERSECTION				
CLEVELAND	OF US 74 BUSINESS (MARION STREET) AND NC 150	RIGHT-OF-WAY	FY 2018 -	\$2,775,000	(T)
PROJ.CATEGORY	(CHERRYVILLE ROAD). REALIGN INTERSECTION.	UTILITIES	FY 2018 -	\$780,000	(T)
REGIONAL	ADD UTILITY FUNDING NOT PREVIOUSLY	CONSTRUCTION	FY 2019 -	\$1,700,000	(T)
	PROGRAMMED.		FY 2019 -	\$300,000	(L)
				\$5,555,000	

<u>These items are for informational purposes only and subject to future NC Board of Transportation approval.</u> <u>It is anticipated that these items will be considered for NC Board of Transportation approval in 30 days.</u>

### \* INDICATES FEDERAL AMENDMENT

### HIGHWAY PROGRAM

### **STIP MODIFICATIONS**

### **DIVISION 13**

bivision 13 * B-5196 BUNCOMBE PROJ.CATEGORY DIVISION	MONTREAT (TEXAS ROAD), REPLACE BRIDGE 100528 OVER FLAT CREEK. <u>TO ALLOW ADDITIONAL TIME FOR PLANNING AND</u> <u>DESIGN DELAY CONSTRUCTION FROM FY 17 TO FY 18</u>	CONSTRUCTION	FY 2018 - <u>\$575,000</u> \$575,000	(STBGOFF)
* EB-5774 BUNCOMBE <b>PROJ.CATEGORY</b> DIVISION	NC 251 (RIVERSIDE DRIVE), SR 1684 (ELK MOUNTAIN ROAD) TO EXIT 25 ON US 19/23/70. CONSTRUCT MULTI- USE PATH. <u>TO ALLOW ADDITIONAL TIME FOR PLANNING AND</u> <u>DESIGN DELAY RIGHT-OF-WAY FROM FY 17 TO FY 18</u> <u>AND ADD CONSTRUCTION IN FY 19</u>	RIGHT-OF-WAY CONSTRUCTION	FY 2018 - \$176,000 FY 2018 - \$44,000 FY 2019 - \$2,400,000 FY 2019 - <u>\$800,000</u> \$3,420,000	(L) (STBGDA)
* EB-5807 BURKE <b>PROJ.CATEGORY</b> DIVISION	MORGANTON, MORGANTON DOWNTOWN GREENWAY CONNECTOR. <u>TO ALLOW ADDITIONAL TIME FOR PLANNING AND</u> <u>DESIGN DELAY CONSTRUCTION FROM FY 17 TO FY 18</u>	CONSTRUCTION	FY 2018 - \$1,335,000 FY 2018 - <u>\$334,000</u> \$1,669,000	(STBGDA) (L)
* I-5891A BURKE <b>PROJ.CATEGORY</b> STATEWIDE	I-40, MILE MARKER 93 TO MILE MARKER 119. REHABILITATE PAVEMENT. <u>COST INCREASE EXCEEDING \$2 MILLION AND 25%</u> <u>THRESHOLDS</u>	CONSTRUCTION	FY 2018 - <u>\$38,000,000</u> \$38,000,000	(NHPIM)
* R-5793 BUNCOMBE BURKE MADISON MCDOWELL MITCHELL RUTHERFORD YANCEY <b>PROJ.CATEGORY</b> DIVISION	VARIOUS, DIVISION 13 PROGRAM TO UPGRADE INTERSECTIONS TO COMPLY WITH THE AMERICANS WITH DISABILITIES ACT (ADA) USING TRANSPORTATION ALTERNATIVES (TA) FUNDS. ADD CONSTRUCTION IN FY 18 NOT PREVIOUSLY PROGRAMMED.	CONSTRUCTION	FY 2018 - \$800,000 FY 2018 - <u>\$200,000</u> \$1,000,000	(TAP) (S(E))

<u>These items are for informational purposes only and subject to future NC Board of Transportation approval.</u> <u>It is anticipated that these items will be considered for NC Board of Transportation approval in 30 days.</u>

\* INDICATES FEDERAL AMENDMENT

### HIGHWAY PROGRAM

### **STIP MODIFICATIONS**

DIVISION 13 * U-5190 BUNCOMBE PROJ.CATEGORY TRANSITION	NEW LEICESTER HIGHWAY, NEW LEICESTER HIGHWAY, CITY LIMITS TO PATTON AVENUE IN ASHEVILLE. CONSTRUCT SIDEWALK. <u>DELAY RIGHT-OF-WAY FROM FY 17 TO FY 19 AND</u> <u>DELAY CONSTRUCTION FROM FY 18 TO FY 20 AT</u>	RIGHT-OF-WAY CONSTRUCTION	FY 2019 - FY 2020 - \$2 FY 2020	\$193,000 \$48,000 2,658,000 <u>\$664,000</u> 3,563,000	(STBGDA) (L) (STBGDA) (L)
* U-6053 BUNCOMBE <b>PROJ.CATEGORY</b> EXEMPT	NEW ROUTE, CONSTRUCT ACCESS ROAD TO AVADIM TECHNOLOGIES FACILITY NEAR THE INTERSECTION OF I-40 AND SR 2500 (NORTH BLUE RIDGE ROAD). <u>TO ALLOW ADDITIONAL TIME FOR PLANNING AND</u> <u>DESIGN DELAY CONSTRUCTION FROM FY 17 TO FY 18</u>	CONSTRUCTION		<u>\$950,000</u> \$950,000	(APD)
* U-6057 BURKE <b>PROJ.CATEGORY</b> EXEMPT	MORGANTON, SOUTH STERLING STREET TO WEST PARKER ROAD. CONSTRUCT CONNECTOR ROAD. <u>TO ALLOW ADDITIONAL TIME FOR PLANNING AND</u> <u>DESIGN DELAY CONSTRUCTION FROM FY 17 TO FY 18</u>	CONSTRUCTION	FY 2018 - <u>\$1</u> \$1	<u>,375,000</u> ,375,000	(APD)
DIVISION 14 * B-5929 HENDERSON PROJ.CATEGORY DIVISION	TRACY GROVE ROAD, REPLACE BRIDGE 440350 OVER DEVILS FORK CREEK. <u>TO ALLOW ADDITIONAL TIME FOR PLANNING DELAY</u> <u>RIGHT OF WAY FROM FY 17 TO FY 18</u>	RIGHT-OF-WAY CONSTRUCTION	FY 2018 -	\$40,000 \$10,000 \$672,000 <u>\$168,000</u> \$890,000	(STBGOFF) (L) (STBGOFF) (L)
C-5203 SWAIN <b>PROJ.CATEGORY</b> EXEMPT	EASTERN BAND OF CHEROKEE INDIANS (EBCI), BIG COVE MIXED USE PATH, CHEROKEE CENTRAL SCHOOL NORTHWARD ON BOTH SIDES OF THE OCONALUFTEE RIVER TO THE EXISTING BIG COVE ROAD MIXED USE TRAIL. CONSTRUCT PEDESTRIAN AND BIKE PATH, PHASES 3 AND 4. <u>TO ALLOW ADDITIONAL TIME FOR PLANNING AND</u> <u>DESIGN DELAY RIGHT-OF-WAY FROM FY 18 TO FY 19</u> <u>AND CONSTRUCTION FROM FY 19 TO FY 20</u>	ENGINEERING RIGHT-OF-WAY CONSTRUCTION	FY 2019 - FY 2019 - FY 2019 - FY 2019 - FY 2019 - FY 2020 - FY 2020 -	\$39,000 \$10,000 \$77,000 \$19,000 \$77,000 \$19,000 \$241,000	(CMAQ) (L) (CMAQ) (L) (CMAQ) (L)

<u>These items are for informational purposes only and subject to future NC Board of Transportation approval.</u> <u>It is anticipated that these items will be considered for NC Board of Transportation approval in 30 days.</u>

\* INDICATES FEDERAL AMENDMENT

### HIGHWAY PROGRAM

### **STIP MODIFICATIONS**

### **DIVISION 14**

* R-5794	VARIOUS, DIVISION 14 PROGRAM TO UPGRADE	CONSTRUCTION	FY 2018 -	\$800,000	(TAP)
CHEROKEE	INTERSECTIONS TO COMPLY WITH THE AMERICANS		FY 2018 -	\$200,000	(S(E))
CLAY	WITH DISABILITIES ACT (ADA) USING			\$1,000,000	
GRAHAM	TRANSPORTATION ALTERNATIVES (TA) FUNDS.				
HAYWOOD	ADD CONSTRUCTION IN FY 18 NOT PREVIOUSLY				
HENDERSON	PROGRAMMED.				
JACKSON					
MACON					
POLK					
SWAIN					
TRANSYLVANIA					
PROJ.CATEGORY					
DIVISION					

### **STIP DELETIONS**

### **DIVISION 4**

U-5882	US 13, SR 1705 (HOOD SWAMP ROAD) TO SR 1572	RIGHT-OF-WAY	FY 2021 -	\$3,545,000	(T)	
WAYNE	(SAULSTON ROAD). WIDEN TO MULTI-LANES.		FY 2022 -	\$3,545,000	(T)	
PROJ.CATEGORY	DELETE, WORK TO BE ACCOMPLISHED UNDER	UTILITIES	FY 2021 -	\$851,000	(T)	
REGIONAL	PROJECT U-3609B.	CONSTRUCTION	FY 2023 -	\$3,723,000	(T)	
			FY 2024 -	\$3,723,000	(T)	
			FY 2025 -	\$3,722,000	(T)	
				\$19,109,000		

### **DIVISION 5**

* I-5702A	I-40, US 15 / US 501 TO NC 147.	RIGHT-OF-WAY	FY 2026 - \$38,800,000	(T)
DURHAM	DELETE AT THE REQUEST OF MPO: PROJECT WILL	UTILITIES	FY 2026 - \$4,000,000	(T)
PROJ.CATEGORY	NOT BE RESUBMITTED FOR PRIORITIZATION.	CONSTRUCTION	FY 2026 - \$11,930,000	(T)
STATEWIDE			FY 2026 - \$143,390,000	(BOND R)
			FY 2027 - \$56,669,000	(T)
			FY 2028 - \$56,669,000	(T)
			FY 2029 - \$56,669,000	(T)
				( <b>T</b> )

POST YR: <u>\$56,669,000</u> (T) \$424,796,000

<u>These items are for informational purposes only and subject to future NC Board of Transportation approval.</u> It is anticipated that these items will be considered for NC Board of Transportation approval in 30 days.

### HIGHWAY PROGRAM

### STIP DELETIONS

DIVISION 5 * P-5710 DURHAM PROJ.CATEGORY REGIONAL	NORFOLK SOUTHERN H LINE, CONSTRUCT GRADE SEPARATIONS AT BLACKWELL STREET CROSSING (735229N) AND US 15 / US 501 BUSINESS SOUTHBOUND (MANGUM STREET) CROSSING (735231P) IN DURHAM. <u>DELETE AT THE REQUEST OF MPO; PROJECT WILL</u> NOT BE RESUBMITTED FOR PRIORITIZATION.	RIGHT-OF-WAY CONSTRUCTION	FY 2029 - \$ POST YR \$ POST YR \$ POST YR \$ \$1	20,000,000 55,000,000	(T) (T) (T) (O)
* U-2719A WAKE <b>PROJ.CATEGORY</b> STATEWIDE	I-440 / US 1, SOUTH OF SR 1313 (WALNUT STREET) TO NORTH OF SR 1728 (WADE AVENUE) IN RALEIGH. INSTALL RAMP METERS <u>DELETE; SCOPE DETERMINED TO BE UNNEEDED</u> <u>THROUGH PLANNING/ENVIRONMENTAL STUDY FOR U- 2719.</u>	CONSTRUCTION	FY 2018 - FY 2019 - FY 2020 - FY 2021	\$45,000 \$286,000 \$285,000 \$285,000 \$901,000	(NHP) (NHP) (NHP) (NHP)
<b>DIVISION 7</b> * EB-5714 GUILFORD <b>PROJ.CATEGORY</b> DIVISION	LEES CHAPEL ROAD, SR 2751 (CHURCH STREET) TO SR 2523 (YANCEYVILLE STREET) IN GREENSBORO. CONSTRUCT SIDEWALK ON BOTH SIDES WHERE NONE EXISTS. <u>DELETE AT THE REQUEST OF MPO; WORK TO BE</u> <u>ACCOMPLISHED UNDER EL-5101DL.</u>	CONSTRUCTION	FY 2017	\$144,000 \$144,000	(SRTS)
* EB-5875 Guilford <b>Proj.category</b> Division	A & Y GREENWAY, MARKLAND DRIVE TO SMITH STREET IN GREENSBORO. CONSTRUCT MULTIUSE PATH. <u>DELETE AT THE REQUEST OF MPO; FUNDING TO BE</u> <u>REDIRECTED TO EL-5101DJ.</u>	CONSTRUCTION	FY 2019 - FY 2019	\$500,000 <u>\$125,000</u> \$625,000	(TAP) (L)
* EB-5881 GUILFORD <b>PROJ.CATEGORY</b> DIVISION	DOWNTOWN GREENWAY, PHASE 4, SMITH STREET TO SPRING GARDEN STREET IN GREENSBORO. CONSTRUCT MULTIUSE PATH. <u>DELETE AT THE REQUEST OF MPO; FUNDING TO BE</u> <u>REDIRECTED TO EL-5101DJ.</u>	CONSTRUCTION	FY 2019 - FY 2019	\$500,000 <u>\$125,000</u> \$625,000	(TAP) (L)

<u>These items are for informational purposes only and subject to future NC Board of Transportation approval.</u> <u>It is anticipated that these items will be considered for NC Board of Transportation approval in 30 days.</u>

\* INDICATES FEDERAL AMENDMENT

### HIGHWAY PROGRAM

### STIP DELETIONS

<b>DIVISION 7</b> * U-6012 GUILFORD <b>PROJ.CATEGORY</b> REGIONAL	NC 68, SR 2129 (FOGLEMAN ROAD) TO NC 150 IN OAK RIDGE. ACCESS MANAGEMENT AND SAFETY ENHANCEMENTS. DELETE; WORK TO BE ACCOMPLISHED UNDER R-5725	RIGHT-OF-WAY UTILITIES CONSTRUCTION	FY 2018 - FY 2018 - FY 2019	\$1,152,000 \$500,000 <u>\$5,348,000</u> \$7,000,000	(T) (T) (T)
DIVISION 8 EB-5871 CHATHAM PROJ.CATEGORY DIVISION	SR 1107 (EAST THIRD STREET), NORTH 5TH AVENUE TO US 64 (EAST 11TH STREET) IN SILER CITY. CONSTRUCT SIDEWALK ON SOUTH SIDE. <u>DELETE; PROJECT DECLINED BY TOWN.</u>	ENGINEERING CONSTRUCTION	FY 2018 - FY 2018 - FY 2020 - FY 2020	\$37,000 \$9,000 \$183,000 <u>\$46,000</u> \$275,000	(TAP) (L) (TAP) (L)
DIVISION 9 * I-5951 DAVIDSON PROJ.CATEGORY STATEWIDE	I-85, NC 109 IN THOMASVILLE TO RANDOLPH COUNTY LINE. PAVEMENT REHABILITATION. <u>DELETE PER REQUEST OF DIVISION OFFICE. WORK</u> <u>TO BE ACCOMPLISHED UNDER PROJECT I-5950</u>	CONSTRUCTION	FY 2023	<u>\$974,000</u> \$974,000	(NHPIM)
DIVISION 10 * C-5228 MECKLENBURG PROJ.CATEGORY EXEMPT	DAVID COX ROAD-NC 115 IN CHARLOTTE. INTERSECTION IMPROVEMENTS. ADD LEFT TURN LANES ON ALL FOUR APPROACHES. DELETE AT THE REQUEST OF MPO.	RIGHT-OF-WAY CONSTRUCTION	FY 2018 - FY 2018 - FY 2018 - FY 2018 - FY 2018	\$120,000 \$30,000 \$1,291,000 \$323,000 \$1,764,000	(CMAQ) (L) (CMAQ) (L)
DIVISION 12 * C-5532 LINCOLN PROJ.CATEGORY EXEMPT	GENERAL OULEVARD-MAIN STREET PEDESTRIAN IMPROVEMENTS IN LINCOLNTON. CONTRUCT HIGH VISIBILITY CROSSWALKS, PEDESTRIAN REFUGE ISLANDS AND INSTALL COUNTDOWN TIMERS. DELETE AT THE REQUEST OF MPO.	RIGHT-OF-WAY CONSTRUCTION	FY 2018 - FY 2018 - FY 2018 - FY 2018 - FY 2018	\$20,000 \$5,000 \$375,000 \$94,000 \$494,000	(CMAQ) (L) (CMAQ) (L)

<u>These items are for informational purposes only and subject to future NC Board of Transportation approval.</u> <u>It is anticipated that these items will be considered for NC Board of Transportation approval in 30 days.</u>

### \* INDICATES FEDERAL AMENDMENT

### HIGHWAY PROGRAM

### STIP DELETIONS

### **DIVISION 12**

* R-5710	INTERSECTION OF NC 73 AND NC 16 BUSINESS.	<b>RIGHT-OF-WAY</b>	FY 2020 -	\$180,000	(T)
LINCOLN	INTERSECTION IMPROVEMENTS.	UTILITIES	FY 2020 -	\$100,000	(T)
PROJ.CATEGORY	DELETE, WORK TO BE ACCOMPLISHED UNDER	CONSTRUCTION	FY 2022 -	\$950,000	(T)
REGIONAL	PROJECT R-5721			\$1,230,000	

<u>These items are for informational purposes only and subject to future NC Board of Transportation approval.</u> <u>It is anticipated that these items will be considered for NC Board of Transportation approval in 30 days.</u>

\* INDICATES FEDERAL AMENDMENT

# SPORTAT RAN EPARTMEN INA

# RESOLUTION FOR AMBASSADOR MATTIE R. SHARPLESS

**WHEREAS**, the Pender County Board of Commissioners requested to honor the efforts of Ambassador Mattie R. Sharpless for her work, spanning more than four decades, in the Foreign Agricultural Service, U.S. Department of Agriculture; and

**WHEREAS**, Ambassador Sharpless had a distinguished career in foreign agricultural trade relations, having served in a variety of positions in Washington, D.C. and abroad, since joining the Foreign Agricultural Service in 1965; and

**WHEREAS**, throughout her career, Ambassador Sharpless served as the Acting Administrator of the Foreign Agricultural Service as well as the U.S. Ambassador to the Central African Republic, appointed in 2001 by former President George W. Bush; and

**WHEREAS**, during her role as the Ambassador to the Central African Republic, Ambassador Sharpless worked to strengthen the political, economic, diplomatic and cultural relations between the United States and the Central African Republic; and

**WHEREAS**, as a native of Hampstead, North Carolina and the Edgecombe township, Ambassador Sharpless has been an upstanding representative of Pender County; and WHEREAS, the Pender County Board of Commissioners requested that the North Carolina Department of Transportation consider naming a portion of U.S. Highway 17 through northeastern Pender County as the "Ambassador Mattie R. Sharpless Highway."

### NOW, THEREFORE, BE IT RESOLVED:

That the North Carolina Board of Transportation names a portion of U.S. 17 from Union Bethel Road (S.R. 1562) to the Onslow and Pender County line as the *Ambassador Mattie R. Sharpless Highway*.

That appropriate signs will be erected at a suitable time.

Adopted this the 4th day of January 2018 by the North Carolina Board of Transportation.

muchael 5. tox

Chairman

cretary of Transportation



# ECONOMIC DEVELOPMENT AND INTERGOVERNMENTAL RELATIONS MEETING MINUTES

DATE: <u>12/6/17</u> TIME	3:10 pm LOCATION: 150
MEETING CALLED BY	Chairwoman Valerie Jordan
BOARD ATTENDEES	Hugh Overholt , Andy Perkins, Cullie Tarleton, John Pope, Daniel McComas, Gus Tulloss, Billy Clarke, Tracy Dodson, Terry Hutchens

# **AGENDA TOPICS**

DISCUSSION SUMMARY	Chairwoman Jordan called the committee to order, presented roll call, and asked for a motion
	to approve the minutes as distributed.
ACTIONS TAKEN	A motion to approve the December 1 <sup>st</sup> 2017 EDIR committee meeting minutes as distributed was made by Ms. Jordan, motion was moved and seconded. The committee approved unanimously.
. ON THE JOB TRAINING OPPORTU RELATIONS DIRECTOR	INITIES – SHELBY SCALES, OFFICE OF CIVIL RIGHTS DIRECTOR AND BETSY BAILEY, NC GOVERNMENT
	Mrs. Scales gave an overview on OCR's programs for women and minorities and the efforts with working to prevent barriers that would keep program participants from doing work with DOT.
	Mrs. Scales discussed Executive Order 25 signed by Governor Cooper that charged the Civ Rights office and DOA's historically underutilized businesses (HUB) office to continue training and development for small disadvantaged businesses,
	Next Week, December 12 <sup>th</sup> is the kick-off meeting for the State HUB Advisory Council.
	Questions:
	Andy Perkins asked what was being done to make sure that students that can't get jobs with DOT and other regions get experience.
DISCUSSION SUMMARY	Ms. Scales answered that first and foremost the focus is on NCDOT. The funds they receive for the programs come from the Federal grants.
	Hugh Overholt asked how we can best fill the needs of contractors.
	Ms. Scales answered that contractors are required to sit with Civil Rights staff to fill vacant positions with DOT trainees.
	Mr. Overholt suggested having Bob Barnhill, Contractor, come to the committee and give his status on how DOT is doing.
	Ms. Scales answered that they have a scorecard that shows how many awards were awarded, how many seats filled through trainee placement and how civil rights is managing the oversight.
ACTIONS TAKEN	No action taken.

3. ON THE JOB TRAINING OPPORTUNITIES – BETSY BAILEY, NC GOVERNMENT RELATIONS DIRECTOR		
DISCUSSION SUMMARY	Betsy Bailey, NC government Relations Director, gave an overview of the Associated General Contractors (AGC) program and provided two handouts to the committee for their review.	



# ECONOMIC DEVELOPMENT AND INTERGOVERNMENTAL RELATIONS MEETING MINUTES

	She discussed the "Build Your Career" program, which encourages students to consider careers in construction. Legislation recently gave \$200,000 for the program to help change the perspective on how people think about construction. Secretary Trogdon agreed to provide additional funding as well. She also highlighted programs to help students and disadvantaged adults, foster care students and college GED students as well as a summer camp for women and minorities and programs at Fort Bragg to assist soldiers who are newly out of the military. <b>Questions:</b> Hugh Overholt asked if there were efforts to assist the immigrant labor force that would be legal and powerful. Ms. Bailey answered that she realized how important immigrants are to the workforce in NC and that it's a significant challenge but hopefully their Associated General Contractors (AGC) in DC are working on those efforts.
ACTIONS TAKEN	No action taken.

Adjourned 3:50 pm



# ECONOMIC DEVELOPMENT AND INTERGOVERNMENTAL RELATIONS (EDIR) AGENDA

# BOARD OF TRANSPORTATION JANUARY 3, 2018

TIME: 3:50

# LOCATION: Room 150

Торіс	Presenter	Тіме
Call to Order Roll Call		3:50-3:55
Declaration of Quorum Approval of November 1, 2017 Meeting Minutes	Chair, Valerie Jordan	
Opening remarks about discussion	Chief Deputy Secretary, David Howard	3:55-4:05
Piedmont Triad Partnership	Penny Whiteheart, Executive Vice President	4:05-4:30
NC Department of Commerce	Napoleon Wallace, Deputy Secretary for Rural Economic Development and Workforce Solutions	4:30-4:55
Comments and Wrap up	Chair, Valerie Jordan	4:55-4:58
Adjourn	Chair, Valerie Jordan	4:58-5:00



# FUNDING APPROPRIATIONS STRATEGIES COMMITTEE (FAST)

DATE: December 6, 2017	IME: 3:00pm LOCATION: EIC
MEETING CALLED BY	Chairman Tony Lathrop
BOARD ATTENDEES	Tony Lathrop, David Tyeryar, Landon Zimmer, Grady Hunt, Allen Moran, Pat Molamphy

# AGENDA TOPICS

1. November 2017 FAST Meeting Minutes Approval	
DISCUSSION SUMMARY November 2017 FAST Meeting Minutes	
ACTIONS TAKEN	Approved Unanimously

2. National Transportation Revenues – Jennifer Brickett (AASHTO)	
DISCUSSION SUMMARY	Average annual spending by different levels of government by highway and transit. Nationwide on average 25% spending comes federal dollars and 75% comes from state and local dollars. Federal gas tax has not been increased since 1993. At the federal level we are facing a federal funding cliff. What this means is receipts coming in the highway trust fund aren't' keep pace with the out ways that are going out to states. Some of the reasons are federal gas tax has not been increased since 1993 and hasn't been adjusted for inflation and cars are becoming more fuel efficient so the purchasing power of the gas tax has declined. As a result of this, we are facing a cliff by 20-21. Federal funding for highways is projected to be reduced by 40% 21-23 is projected to be flattened out at 0. By 2026 the purchasing power is expected to be reduced by 52%. The administration has talked about an Infrastructure package \$200 billion dollars raising to a Trillion dollars by leveraging private investments and leveraging state and local dollars. Revenue source for the \$200B dollar hasn't been identified. Infrastructure package has included all infrastructure. Some of the principles of the Infrastructure packages is targeting federal investments, encourage self-help, align infrastructure investment with entities best suited for provide sustained and efficient investment, and leverage the private sector. AASHTO has developed their own principles around this infrastructure package. Support traditional federal program based on formula dollars, and essential to have direct funding. States primarily rely on gas tax to raise revenues for infrastructure projects. Nationwide there are 54 different revenue sources.



# FUNDING APPROPRIATIONS STRATEGIES COMMITTEE (FAST)

Georgia passed HB 170 in 2015. Increased the per gallon motor fuel tax from 7.5 cents to 26 cents, indexed from 2016-2018 for CPI increases, created hotel/motel fee of \$5, heavy vehicle annual impact fee of \$50 for vehicles 15,500-26,000lbs; \$100 for vehicles greater than 26,001lbs, new \$200 registration fee for alternative fuel vehicles and indexes fees to inflation, counties and municipalities can impose a sales tax for transportation up to 1%. Virginia passed HB 2313 in 2013. Repealed Virginia's 17.5 cents-per-gallon gas tax entirely, implemented 5.1% motor fuel tax at the rack, implemented 6% diesel sales tax at rack, implemented motor vehicle titling tax from 3% to 4.15%, increased share of existing general sales and use tax dedicated to transportation from 0.5% to 0.6%, increased retail sales and use tax from 5.0% to 5.3%, dedicating the increase to transportation.
Provided additional tax in congested regions of Northern Virginia and Hampton Roads for regional needs.
West Virginia passed SB 1006 in 2017. Motor fuel tax is a combination of a flat rate of 20.5 cents/gal and a variable rate tax on the wholesale price of fuel. Bill increased artificial price floor of the 5 percent wholesale tax from \$2.34 to \$3.04, effectively increasing the variable rate portion of the fuel tax by 3.5 from 11.7 to 15.2 cents per gallon. Increased sales tax on motor vehicles and other motor vehicle related fees.
Oregon passed HB 2017 in 2017. Increased the states gas tax by 10 cents per gallon incrementally through 2024, established a new vehicle registration fee based on fuel efficiency, created new privilege tax on the sale of motor vehicles, new sales tax on bicycles, and established payroll tax increase dedicated to public transportation.
OReGo provides choice of state account manager or commercial account manager, adding once commercial account manager and losing one since launch. Been in operation since 2015.
PPP (P3) Option: Can advance large complex transportation projects with revenue streams that may leverage private sources of investment capital.
Can create cost savings and production/operating efficiencies.
Typically transfers construction, financing and other risks from the public sector to private partner(s).
PPP's themselves do not create new money for state and local project sponsors. Private investment must be repaid with general revenue (taxes) or project-specific revenue (tolls).
Questions:
Do you have a rule of thumb of what is the average fuel economy of the vehicles on the road for our state? Burt Tasaico said fuel efficiency would be around 20 miles to the gallon. We assumed people drove 15,000 miles per year in the state. If you divide the total mileage by fuel efficiency you get 750 gallons of consumption per year then multiply by tax rate, you are roughly paying \$240 per year in gas tax.



# FUNDING APPROPRIATIONS STRATEGIES COMMITTEE (FAST)

	Working with SAS, we are now collecting information from DMV on every vehicle that is being registered on a monthly basis and comparing that against the federal government's database to determine what our rolling average fuel economy of the fleet in the state. Not doing this on new car sales. This would slant our answers. A lot of states indexing. NC is the second state in the country that has indexed their DMV fees.
ACTIONS TAKEN	N/A

3. MEETING ADJOURNED – CHAIR TONY LATHROP	
DISCUSSION SUMMARY Chair Tony Lathrop adjourned meeting at 4:00pm	
ACTIONS TAKEN	N/A



# FUNDING APPROPRIATIONS STRATEGIES (FAST) COMMITTEE AGENDA

# BOARD OF TRANSPORTATION JANUARY 3, 2018

Тіме: 3:50рт

## LOCATION: EIC

Торіс	Presenter	Тіме
Call to Order	Tony Lathrop, Chair	3:50pm
Roll Call		
Declaration of Quorum		
Approval of December 6, 2017 Meeting Minutes		
Program Delivery	Bobby Lewis	3:55pm
Future of NC Revenue Growths	Burt Tasaico	4:10pm
Adjourn	Tony Lathrop, Chair	5:00pm



# **NORTH CAROLINA** Department of Transportation



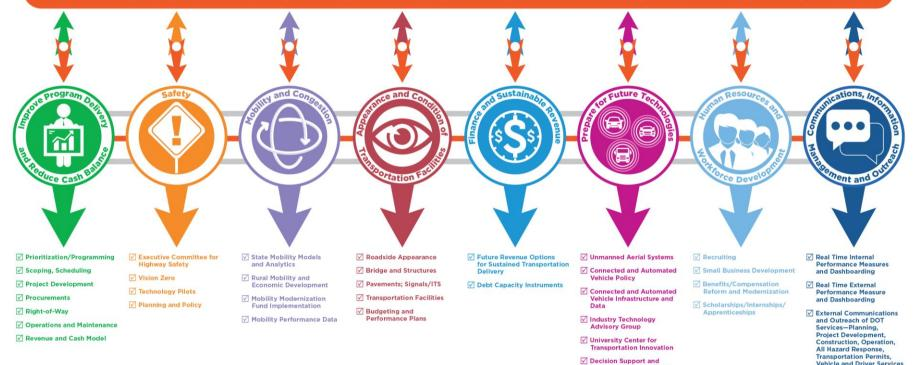
# **Program Delivery**

Bobby Lewis, P.E., Chief Operating Officer November 9, 2017

## **NCDOT Priorities and Work Groups**

### **Better Transportation Service for North Carolina**

Our Mission: Connecting people, products and places safely and efficiently with customer focus, accountability and environmental sensitivity to enhance the economy and vitality of North Carolina.



Operations Control Data, Integration, Infrastructure,

and Analysis Systems

Technology

Real Time Data Collection,

Analysis, Storage, and

Reporting Across all Modes, Units, Facilities and Operations to Obtain and Sustain Full Time Situational Awareness

## **NCDOT Transportation Program Life**

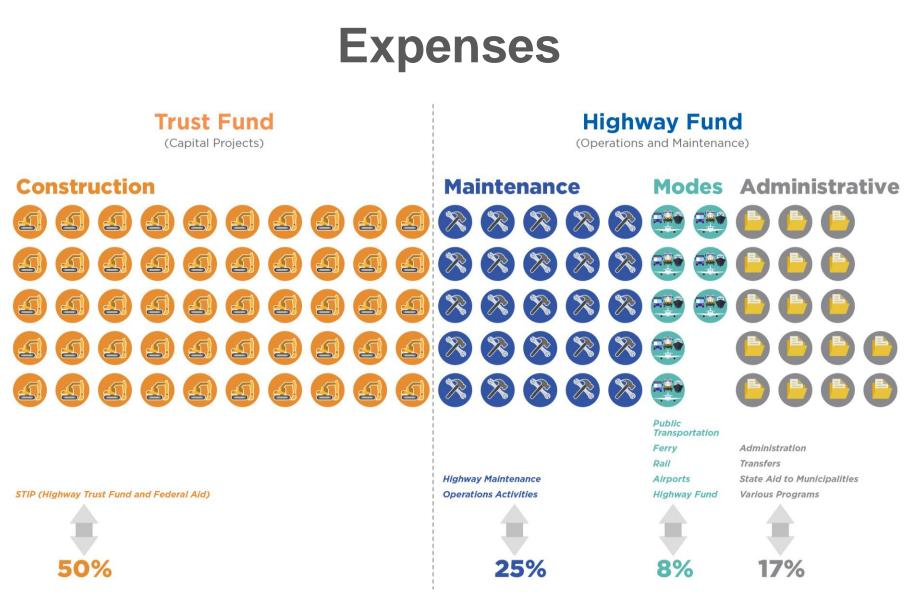


## **Revenue Sources**

#### State Funding

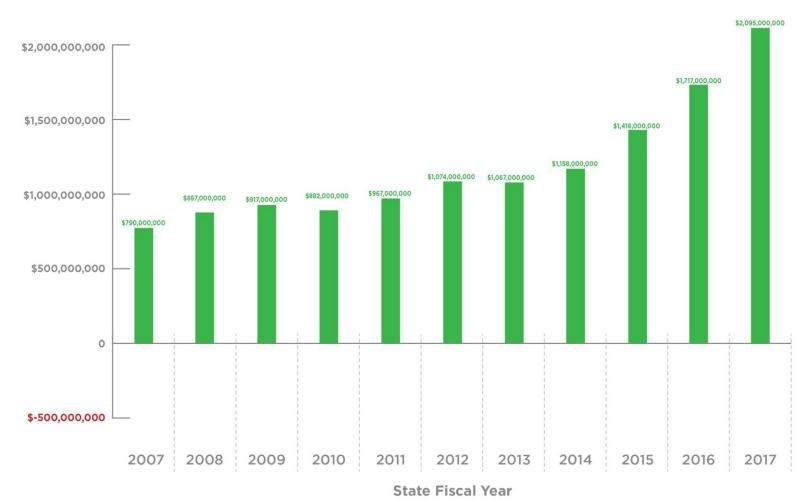
#### **Federal Funding**





#### ncdot.gov

## Cash Balance: 2007–2017



## **Trust Fund Uses**



State Fiscal Year

## **Current Situation**

2014-2017 ~\$600 million more in revenue Old practices for inflation and overruns

Old processes for project delivery

## **Discoveries and Expectations**

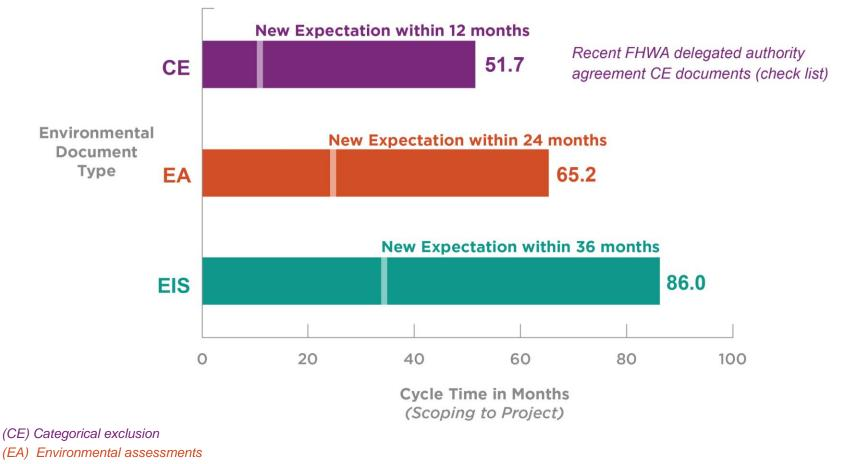
### **Capital Program Delivery**

2009 to 2016	2018 Forward	
78%	First 2 years Years 3 to 5 Years 6 to 10	100% 95% 85%

## **Discoveries and Expectations**

- **Project Delivery (Stove Pipes Process)**
- NEW APPROACH
  - Change culture from "Project Delivery" to "Program Delivery"
    - Project activities (Traffic Forecasts, Threated and Endangered, Wetland & Stream Determinations, etc.) will be reviewed for production grouping
    - Right of Way and Utilities will start earlier
    - Work on all projects in the program (Year 1 through 10) Creates an opportunity manage construction lets downstream
  - Manage the Program
    - Adjust inflation and overruns to historical actuals for every STIP
    - Monthly \$100M Project reviews by Project Managers and Senior/Executive Staff

## **Discoveries and Expectations** *Project Delivery*



(EIS) Environmental impact statement

## **Discoveries and Expectations** Advancement of Capital Program

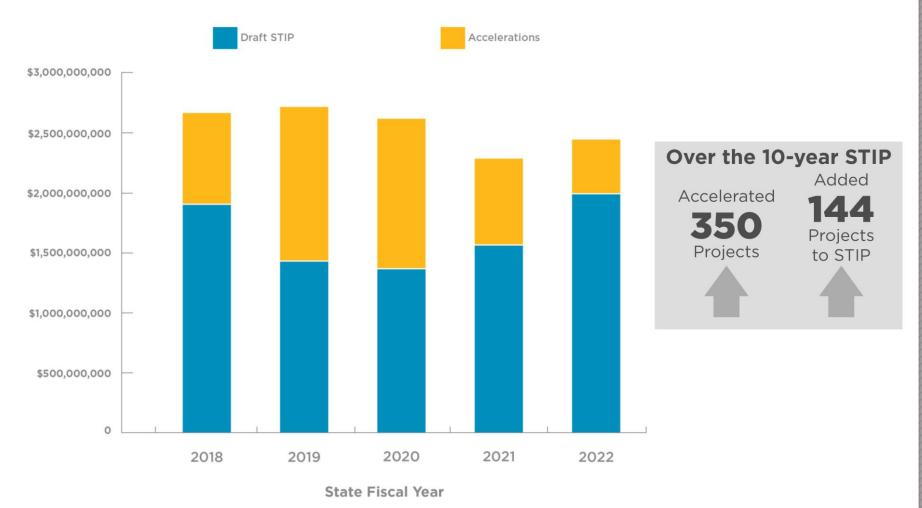
• Expedite project delivery and completion dates

	Previous*	Current*
Preliminary Engineering	\$200M	\$250M+
Right of Way	\$325M	≈\$400M
Construction Lettings	\$1.66B	\$2.55B

\*Annual Amounts

#### ncdot.gov

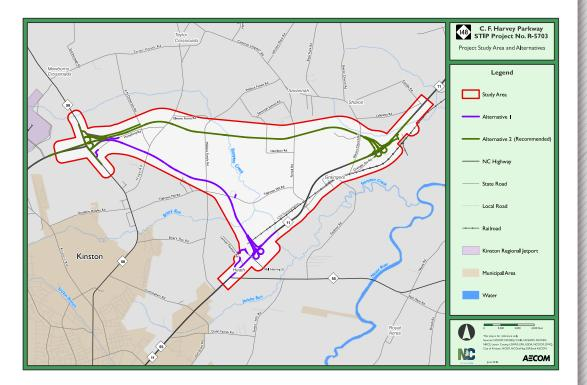
## **Discoveries and Expectations** *TIP Project Advancements*



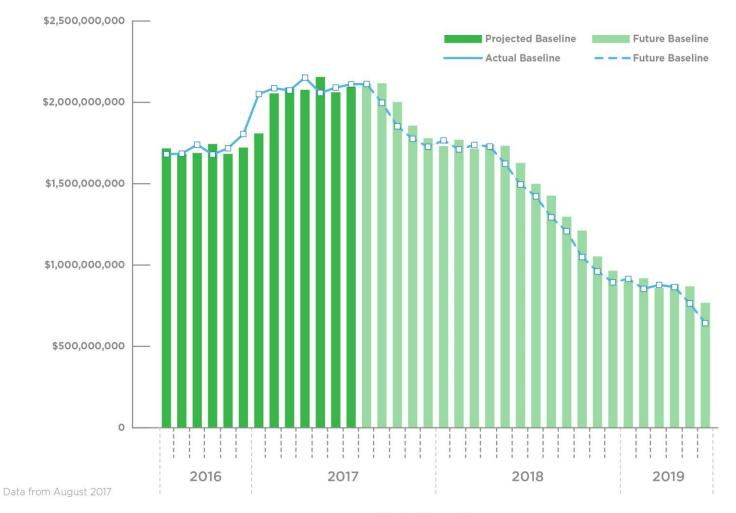
## **Proven Example**

### C.F. Harvey Parkway

- 6 mile new location facility (~\$80 million)
- Began approximately 2 years ago
- Bids will be open in
   December 2017

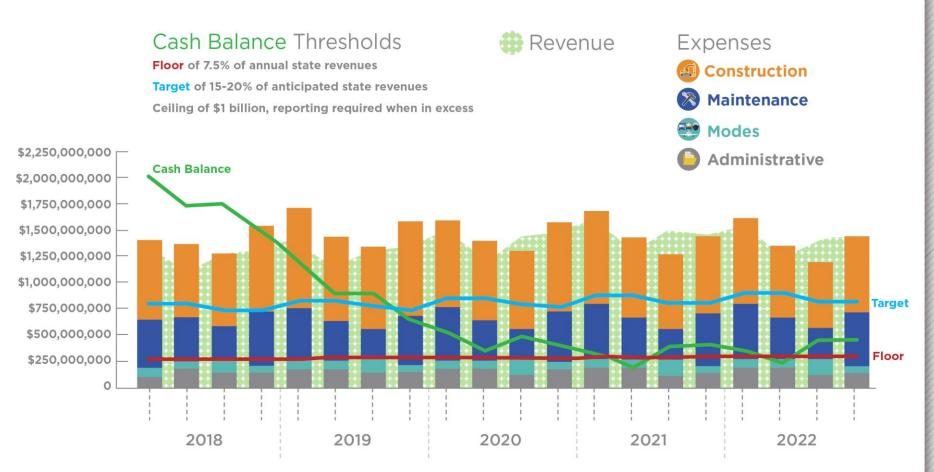


### **Forecasted Cash Balance**



**State Fiscal Year** 

## **5 Year Forecast**



**State Fiscal Year** 

## **Questions?**



### HIGHWAYS COMMITTEE MEETING MINUTES

DATE: 12-6-2017 TIME: 2:10 PM – 2:50 PM LOCATION: Room 150

MEETING CALLED BY	Chairman Tarleton
BOARD ATTENDEES	Committee: Chairman Cullie Tarleton, Vice-Chairman John Pope, Landon Zimmer, Grady Hunt, Gus Tulloss, Terry Hutchens, Patrick Molamphy

#### **AGENDA TOPICS**

1. Approval of November Minutes	
DISCUSSION SUMMARY	Motion to approve made by Board Member Pope, seconded by Board Member Molamphy.
ACTIONS TAKEN Motion to approve minutes as written passed unanimously.	

#### 2. PROJECT ACCELERATION UPDATE: JOHN ROUSE, P. E., EASTERN DEPUTY CHIEF ENGINEER AND RONNIE KEETER, P. E., DIVISION 4 ENGINEER

DISCUSSION SUMMARY	Mr. John Rouse discussed the Department's change in approach from "Project Delivery" to "Program Delivery". The Department will work on all projects in the Program (Years 1 – 10). This creates an opportunity to manage construction lets downstream, with projects planned, designed and ready to be let. In order to manage the Program, inflation and overrun adjustments are made to historical actuals for every STIP. Further, monthly project reviews are being conducted by Project Managers and Senior/Executive Staff for projects >\$100M. The Department has also put procedures in place to streamline the environmental document process. These changes will help expedite project delivery and completion dates. Over the 10-year STIP, 350 projects will be accelerated and 144 projects added to the STIP. Mr. Rouse discussed the C. F. Harvey parkway project as an example of how a large project could be accelerated. Mr. Ronnie Keeter also highlighted the Novo Nordisk Access Road project in Division 4 and discussed the keys to success to take this project from planning to construction in about two years. Mr. Rouse also discussed the Department's efforts to accelerate active construction projects. Accelerating active construction projects delivers the projects to the travelling public sooner and improves overall safety with decreased exposure time in the work zone for employees and motorists. Methods to accelerate include using materials that are less effected by weather conditions, evaluating traffic management strategies, and reviewing project designs for more efficient ways to construct projects. The lessons learned from these reviews may be integrated in the Department's normal business practices.
ACTIONS TAKEN	N/A



### HIGHWAYS COMMITTEE AGENDA

### BOARD OF TRANSPORTATION JANUARY 3, 2018

#### Тіме: 2:40 РМ – 3:40 РМ

#### LOCATION: 150

Торіс	Presenter	Тіме
Call to Order Roll Call Declaration of Quorum Approval of December 6, 2017 Meeting Minutes	Cullie Tarleton, Chair	2:40 pm
How Technology Will Change Transportation	Paul Steinman, P.E., Transportation Group Director HNTB North Carolina, P.C.	2:45 pm
Preparing NC Roads for Automated and Connected Vehicles	Kevin Lacy, P.E., State Traffic Engineer, NCDOT Mobility and Safety	3:05 pm
Other Discussion	Cullie Tarleton, Chair	3:25 pm
Adjourn	All	3:40 pm



### **NORTH CAROLINA** Department of Transportation

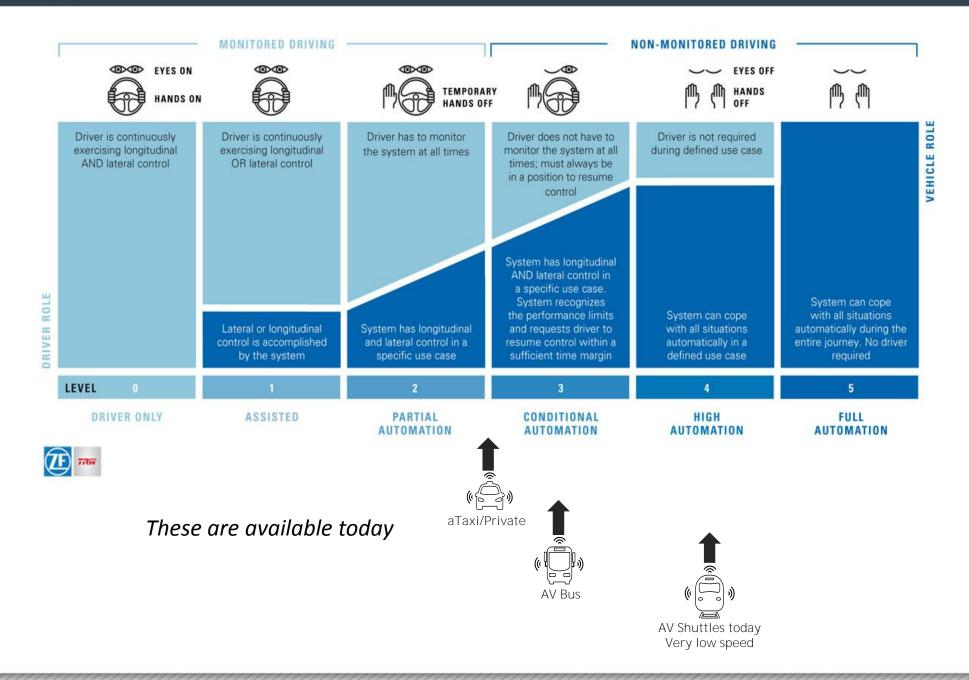


Preparing NC Roads for Automated and Connected Vehicles

Kevin Lacy, PE, State Traffic Engineer

January 3, 2018

#### ncdot.gov



### Certainties with Autonomous Vehicles

<u>The Car</u> – will grow smarter and more efficient, with high-efficient engines, lighter materials and autonomous driving vehicles

<u>The Industry</u> – will evolve with new competition from tech companies, and suppliers capable of producing hightech parts at low prices

<u>The Passenger</u> – will look at cars differently; sharing cars and using them as a space to consume media and make calls **<u>Roadway</u>** - Many and most characteristics about the transportation infrastructure will not change for a long time; pavement and bridges must be maintained

**DOT/DMV** - The role will evolve, but how and when is uncertain



### Uncertainties with Autonomous Vehicles

<u>**Rate of Acceptance**</u> - How fast AV services will be accepted, safe, useful, and successful

<u>Infrastructure Requirements</u> – may change in response to CV/AV

<u>Migration to electric vehicles</u> – may change revenue collection method

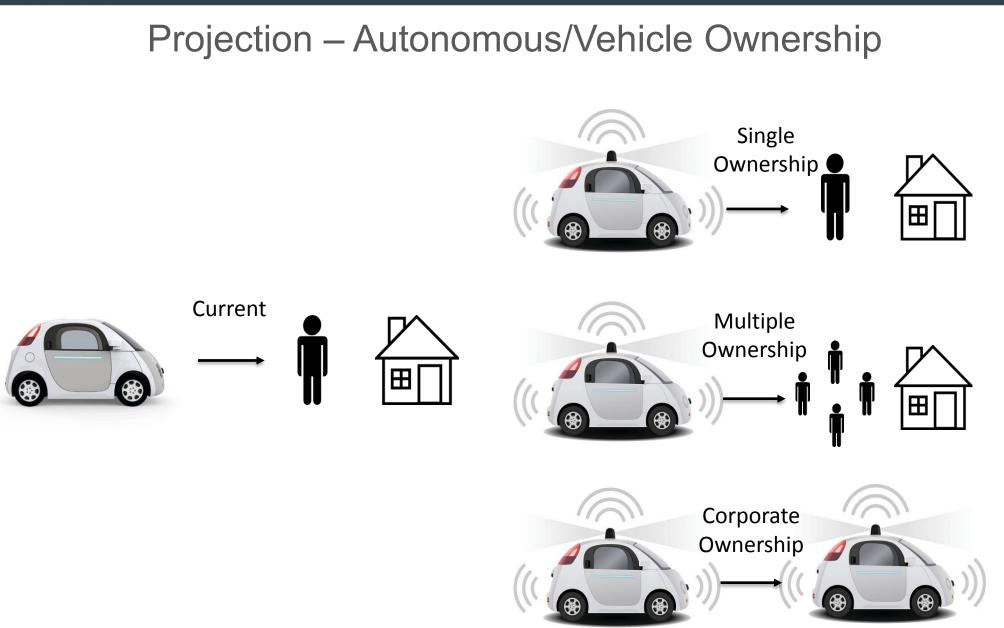


<u>Public Transit and Freight</u> – may shift to smaller vehicles and more demand responsive

<u>Network Management</u> – may change

<u>**Transportation Funding Model**</u> – may evolve in anticipation of the change

<u>Vehicle Ownership?</u> – may change to transportation as a service



# Updates to DOT Processes

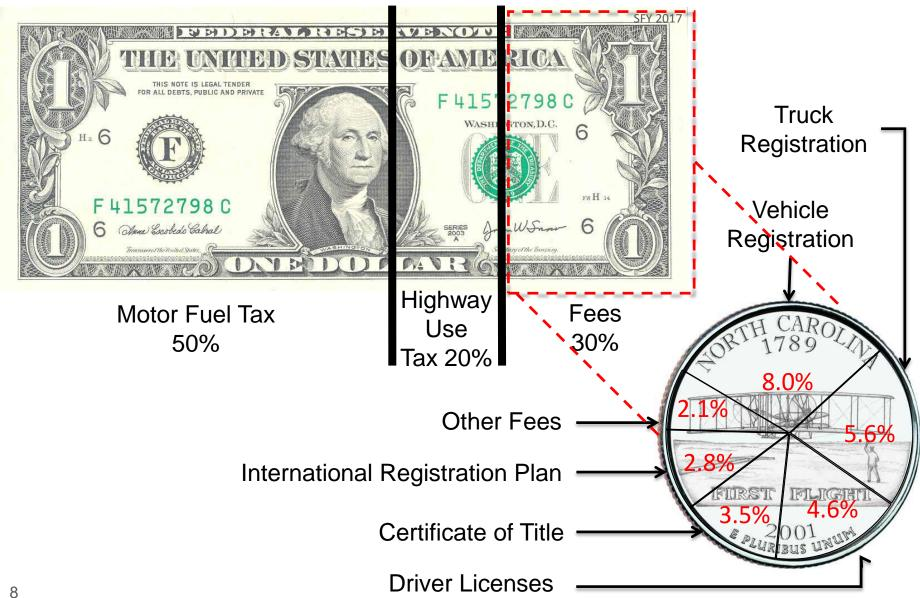
- Planning shorter planning horizons, new methods to represent AV services
- Design new technologies communications networks, e-Signs, special paints, EV charging
- Construction work zone management with AVs
- Operation potential for more PPPs, EV charging, oversight of fleet operators

# Updates to DOT Roles

- Public transit vs Private AV services
  - ADA compliant services, disadvantaged services, rural provisions
- Relationship of DMV with AV fleet owners vs
   private citizens' licensing and registration
- Freight owner/operators
- Charging station owner/operators
- Policing and regulation of AV fleet operators

ncdot.gov

## **DOT State Revenue Sources**



## Revenues

- Trickle-charge taxation
  - Current model with gas tax
- Transition to bulk-charge taxation
  - Since 1980 VMT has doubled and fuel-consumption increased by only 50%
  - Transition from gas tax to VMT tax could increase revenues by ~33%
  - Buying "miles" on a yearly basis
  - Vehicle registration fees, battery taxes
  - VMT taxation Pilots in Oregon, California, etc.

• AV will save lives and be more efficient

• Lots of uncertainty

Change will happen

• EV and AV are not friends of the gas tax

# For More Information Contact: Kevin Lacy, PE jklacy1@ncdot.gov

# http://www.ncav.org/



### MULTI-MODAL TRANSPORTATION COMMITTEE MEETING MINUTES

DATE: <u>12/6/17</u> TIME:	2:17 pm LOCATION: EIC
MEETING CALLED BY	Chairman Andrew Perkins
BOARD ATTENDEES	Billy Clarke, Anthony Lathrop, Daniel McComas, Allen Moran, Hugh Overholt, Nina Szlosberg-Landis, Tracy Dodson

#### AGENDA TOPICS

1. MEETING CALL TO ORDER AND APPROVAL OF NOVEMBER1, 2017 MINUTES – CHAIRMAN PERKINS		
DISCUSSION SUMMARY	Chairman Perkins called the committee to order at 2:17 and asked for a motion to approve the minutes as distributed.	
ACTIONS TAKEN	A motion to approve the November 1, 2017 minutes as distributed was made by Mr. Billy Clarke and seconded by Ms. Tracey Dodson. The committee approved unanimously.	

2. FUNDING ITEMS (AVIATION, PTD, RAIL)		
DISCUSSION SUMMARY	Information was presented by Transit Directors for the Committee's approval.	
ACTIONS TAKEN	<ul> <li>Motion to approve Aviation Funding Items made by Mr. Billy Clarke and seconded by Mr. Allen Moran</li> <li>Motion to approve PTD Funding Items made by Mr. Danny McComas and seconded by Mrs. Nina Szlosberg-Landis</li> <li>Motion to approve Rail Funding Items made by Mr. Tony Lathrop and seconded by Mr. Daniel McComas</li> <li>All approved unanimously.</li> </ul>	



### MULTI-MODAL TRANSPORTATION COMMITTEE MEETING MINUTES

3. MULTI-MODAL TRANSPORTATION UPDATE – JULIE WHITE		
DISCUSSION SUMMARY	Julie White shared that she is in the Bike and Ped Director Interview stage at this time. Julie White will present her draft MM Strategic Plan at the January committee meeting. After the committee review and input, she will seek the input of the modes and MPOs/RPOs. She highlighted the trip taken to Ocracoke to look at Pedestrian and ADA issues with Division 1. Julie White mentioned that Aviation is submitting an application for a competitive pilot program with the FAA on drones. Julie White informed the committee that they signed the contract with a consultant to begin the Complete Streets Policy review.	
ACTIONS TAKEN	No action taken.	

4. LOUIS MITCHELL – WESTERN DEPUTY CHIEF ENGINEER – BIKE AND PEDESTRIAN/COMPLETE STREETS ACCOMMODATION'S		
DISCUSSION SUMMARY	<ul> <li>Mr. Mitchell gave a complete streets overview on their connection, challenges and funding.</li> <li>Mr. Mitchell discussed the purpose of the complete street policy and the sidewalk policy and who is involved in the planning process.</li> <li>He highlighted who they are working with and the connections with working with locals.</li> </ul>	
ACTIONS TAKEN	No action taken	
Adjourned 3:00 pm		



### MULTI-MODAL COMMITTEE AGENDA

### BOARD OF TRANSPORTATION JANUARY 3, 2018

TIME: 2:40

#### LOCATION: EIC

Торіс	Presenter	Тіме
Call to Order Roll Call Declaration of Quorum Approval of December 6, 2017 Meeting Minutes	Chairman Perkins	2:40 – 2:45
Funding Items (Aviation, PTD,)	Multi-Modal Transportation Directors	2:45 – 2:55
Multi-Modal Transportation Update	Julie White	2:55 – 3:05
Multi-Modal Strategic Plan Overview	Julie White, Deputy Secretary for Multi- Modal Transportation	3:05– 3:35
Adjourn	Chairman Perkins	3:35 – 3:40